2019 ApprovedCapital Improvement Budget

2019 - 2024 ApprovedCapital Improvement Program





Municipality of Anchorage, Alaska

Ethan Berkowitz, Mayor



Office of the Mayor Ethan Berkowitz, Mayor

October 2, 2018

Dear Residents:

I am pleased to present the proposed 2019 Capital Improvement Budget (CIB) and the proposed 2019-2024 Capital Improvement Program (CIP) for the Municipality of Anchorage.

The CIP supports the maintenance and development of infrastructure so that Anchorage has the foundation for a strong economy and vibrant community. This document includes proposed capital funding support with local bonds, and state and federal funds. In many cases, proposed bond funds leverage matching non-local dollars. Separate capital budgets exist for the Anchorage School District proposed improvements and the municipally-owned utilities.

While the CIB proposes a list of projects in 2019 for consideration, the community establishes a proposed local bond package for voters' consideration after the Assembly approves the CIB. The proposed April 2019 bond packages are developed to include projects in the CIB.

Reduced state support for local and state-owned facilities and infrastructure requires Anchorage to be more self-reliant and innovative in order to responsibly invest in and maintain our roads, parks and facilities.

Please review the capital budget and offer your comments and suggestions. A variety of projects are available for consideration, including our transportation system (roads, trails and transit), public buildings, indoor and outdoor recreation facilities, as well as capital needs for enhanced public safety.

The Municipal Assembly will hold public work sessions and hearings on the capital budget in October. The Municipal Clerk's office will send notices for those meetings. We look forward to working with you to maintain, build and grow Anchorage.

Regards, and thank you,

Ethan Berkowitz

Than

MUNICIPALITY OF ANCHORAGE

ETHAN BERKOWITZ, MAYOR

ASSEMBLY

Forrest Dunbar, Chair Amy Demboski (2019) Felix Rivera (2020)

(2019)

Christopher Constant (2020) Fred Dyson (2020) Dick Traini, (2019)

Eric Croft (2019) Suzanne LaFrance (2020) John Weddleton (2019)

Austin Quinn-Davidson Pete Petersen (2020)

(2020)

BUDGET ADVISORY COMMISSION

Nolan Klouda, Chair (2020) Lyndea Kelleher (2021) Alyssa Rodrigues (2021)

Lois Epstein (2020) Jonathan King (2019) Jedediah Smith (2020)

Tasha Hotch (2019) Carla McConnell (2019)

OFFICE OF MANAGEMENT AND BUDGET

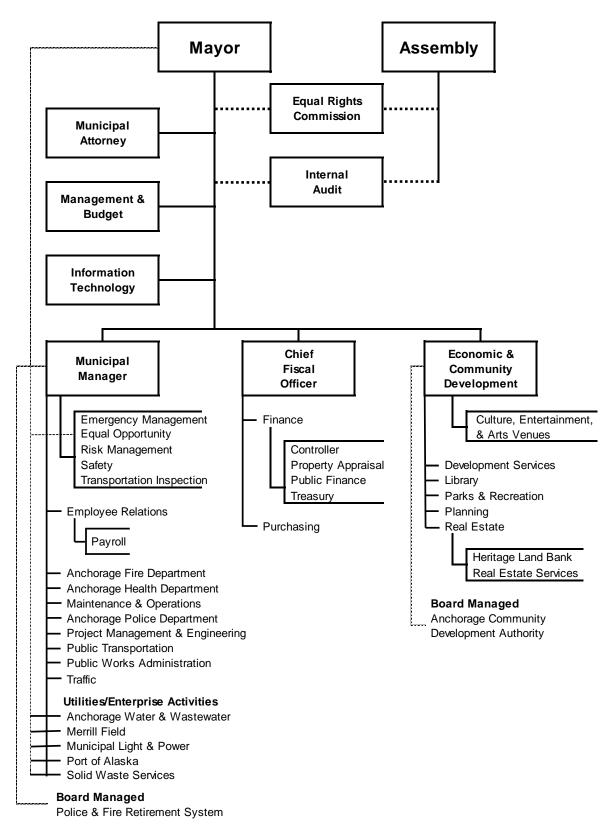
Lance Wilber, Director

Marilyn Banzhaf Christine Chesnut Leilah Lawyer

Courtney Petersen



MUNICIPALITY OF ANCHORAGE



2019 Capital Improvement Budget 2019 - 2024 Capital Improvement Program

Table of Contents

| | <u>Page</u> |
|---|-------------------------------|
| ASSEMBLY DOCUMENTS Assembly Ordinance 2018-86(S) – Capital Improvement Budget Assembly Resolution 2018-297(S) – Capital Improvement Program 2019-2024 Planning & Zoning Commission Resolution 2018-28 – Capital Recommendation | DOC - 1 DOC - 5 DOC - 7 |
| CAPITAL OVERVIEW | 1 |
| CAPITAL IMPROVEMENT BUDGET | CIB |
| Department Summary by Funding Source | 1 |
| Department Summary by Division and Funding Source | |
| Bond Funding Requests by Department | |
| State Funding Requests by Department | |
| Federal Funding Requests by Department | |
| Other Funding Requests by Department | |
| All Projects Alphabetically | |
| CAPITAL IMPROVEMENT PROGRAM | CIP |
| Department Summary by Year | 1 |
| Department Summary by Division and Year | 2 |
| Department Summary by Funding Source | 4 |
| Department Summary by Division and Funding Source | |
| Bond Funding Requests by Department | |
| State Funding Requests by Department | |
| Federal Funding Requests by Department | |
| Other Funding Requests by Department | 16 |
| All Projects Alphabetically | |
| ECONOMIC & COMMUNITY DEVELOPMENT DEPARTMENT | ECD |
| Capital Improvement Budget | 1 |
| Capital Improvement Program | 2 |
| Project Details | |
| FIRE DEPARTMENT | FD |
| Capital Improvement Budget | 1 |
| Capital Improvement Program | 2 |
| Project Details | 3 |
| HEALTH DEPARTMENT | HD |
| Capital Improvement Budget | 1 |
| Capital Improvement Program | 2 |
| Project Details | 3 |

Table of Contents

| | <u>Page</u> |
|--|-------------|
| INFORMATION TECHNOLOGY DEPARTMENT Capital Improvement Budget Capital Improvement Program Project Details | 2 |
| LIBRARY DEPARTMENT Capital Improvement Budget | LIB |
| Capital Improvement ProgramProject Details | 2 |
| MAINTENANCE & OPERATIONS | MO |
| Capital Improvement Budget | |
| Capital Improvement Program Project Details | |
| PARKS & RECREATION DEPARTMENT | PR |
| Capital Improvement Budget | |
| Capital Improvement Program | 2 6 |
| POLICE DEPARTMENT | PD |
| Capital Improvement Budget | 1 |
| Capital Improvement Program Project Details | |
| PROJECT MANAGEMENT & ENGINEERING | PME |
| Capital Improvement Budget | |
| Capital Improvement Program | |
| PUBLIC TRANSPORTATION DEPARTMENT | PT |
| Capital Improvement Budget | 1 |
| Capital Improvement Program | 2 |
| TRAFFIC | TD |
| Capital Improvement Budget | |
| Capital Improvement Program Project Details | |
| | SOA |
| Project Details | 1 |

Municipal Clerk's Office Amended and Approved

Date: November 20, 2018
Immediate Reconsideration Failed

Date: November 20, 2018

Submitted by: Chair of the Assembly at the

Request of the Mayor

Prepared by: Office of Management &

Budget

For reading: November 20, 2018

ANCHORAGE, ALASKA AO No. 2018 – 86(S), As Amended

AN ORDINANCE OF THE MUNICIPALITY OF ANCHORAGE ADOPTING THE 2019 GENERAL GOVERNMENT CAPITAL IMPROVEMENT BUDGET.

WHEREAS, the Mayor has presented the Proposed 2019 General Government Capital Improvement Budget (CIB) for the Municipality of Anchorage to the Assembly in accordance with Article XIII, Section 13.03 of the Municipal Charter; and

WHEREAS, duly advertised public hearings were held in accordance with Article XIII, Section 13.04 of the Municipal Charter; now, therefore,

THE ANCHORAGE ASSEMBLY ORDAINS:

Section 1. The Proposed 2019 General Government CIB is hereby approved for the Municipality of Anchorage, subject to receipt and appropriation of the necessary funds.

Section 2. The anticipated 2019 appropriations by fund are as follows (000)s:

| Fund Title | Bonds | State | Federal | Other | Total |
|---------------------------------------|-------------------|--------|---------|-------|--------------------|
| 231X00 State Dir/Fed Pass-Thru Grants | - | 2,300 | - | - | 2,300 |
| | 9,943 | | | | 32,974 |
| 401X00 Areawide General CIP | 10,293 | 22,220 | - | 811 | 33,324 |
| 406X00 Girdwood Valley SA CIP | - | 4,356 | - | - | 4,356 |
| 419X00 CBERRRSA CIP | - | - | - | 600 | 600 |
| | 3,400 | | | | 4,126 |
| 431X00 Anchorage Fire SA CIP | 3,200 | 500 | - | 226 | 3,926 |
| - | 32,700 | | | | 37,600 |
| | 32,500 | | | | 37,400 |
| 441X00 Anchorage Road and Drainage | 32,000 | 4,900 | - | - | 36,900 |
| 451X00 Anchorage Metropolitan Police | 3,500 | - | - | - | 3,500 |
| 461X00 Anchorage Parks & Rec SA CIP | 3,950 | 9,675 | 1,400 | - | 15,025 |
| 462X00 ER/Chug Parks & Rec SA CIP | - | - | - | 1,120 | 1,120 |
| 485X00 Public Transportation CIP | 1,506 | - | 8,745 | - | 10,251 |
| 601800 Fleet Service | - | 750 | - | 2,300 | 3,050 |
| 607800 Information Technology CIP | - | - | - | 2,137 | 2,137 |
| | <i>54,</i> 999 | | | | 117,039 |
| | 54,799 | | | | 116,839 |
| Total | 54,449 | 44,701 | 10,145 | 7,194 | 116,489 |

Section 3. The anticipated 2019 appropriations by department are as follows (000)s:

| Department | Bonds | State | Federal | Other | Total |
|----------------------------------|------------------|--------|---------|-------|---------|
| Economic & Community Development | - | - | = | 225 | 225 |
| | 4,380 | | | | 4,606 |
| Fire | 4,530 | - | - | 226 | 4,756 |
| Health & Human Services | 3,013 | - | - | 60 | 3,073 |
| Information Technology | : - : | - | - | 2,137 | 2,137 |
| Library | 1,160 | 2,300 | - | _ | 3,460 |
| Maintenance & Operations | 4,290 | 42,401 | - | 2,826 | 49,517 |
| Parks & Recreation | 3,950 | - | 1,400 | 1,120 | 6,470 |
| Police | 3,500 | - | - | - | 3,500 |
| | 31,700 | | | | 32,300 |
| | 31,500 | | | | 32,100 |
| Project Management & Engineering | 31,000 | - | - | 600 | 31,600 |
| Public Transportation | 1,506 | - | 8,745 | = | 10,251 |
| Traffic | 1,500 | _ | - | - | 1,500 |
| | 54,999 | • | | | 117,039 |
| | 54,799 | | | | 116,839 |
| Total | 54,449 | 44,701 | 10,145 | 7,194 | 116,489 |

<u>Section 4.</u> This ordinance shall be effective immediately upon passage and approval by the Assembly.

PASSED AND APPROVED by the Anchorage Assembly this 20th day of November, 2018.

ATTEST:

Municipal Clerk

MUNICIPALITY OF ANCHORAGE ASSEMBLY MEMORANDUM

AM No. 607 - 2018(A)

Meeting Date: November 20, 2018

1 2 3

4

From: MAYOR

Subject: AN ORDINANCE OF THE MUNICIPALITY OF ANCHORAGE ADOPTING THE 2019 GENERAL GOVERNMENT CAPITAL

IMPROVEMENT BUDGET.

5 6 7

8

The attached Assembly Ordinance adopts the Proposed 2019 General Government Capital Improvement Budget. Details are included in the 2019 Proposed General Government Capital Improvement Budget book.

9 10 11

12

13

14 15

16 17

18 19

20

21

The S Version represents the following changes:

- Project #FD2019005 Decontamination and Rehabilitation Vehicle: add \$100,000 of bond funding, for a total 2019 bond funding request of \$350,000.
- Project #AFD2015001 Fire Air Resources Equipment Replacement: move funding from out years 2020 and 2021 to current year 2019 project, for a total 2019 bond funding request of \$2,250,000. No funding request in out years.
- Project #AFD07008 Fire Ambulance Replacement reduce project by \$350,000 for a total 2019 bond funding request of \$700,000.
- Project #AFD07018 Fire Ladder Truck Replacement move funding request from 2019 to 2020, total 2019 bond funding request of \$0.
- Project #PME2019001 Lois Drive Survey and Design add new project in the amount of \$500,000 for 2019 bond funding request.

222324

THE ADMINISTRATION RECOMMENDS APPROVAL.

25 26

Prepared by: Lance Wilber, Director, OMB

27 Concur: Alexander Slivka, CFO

28 Concur: Rebecca A. Windt Pearson, Municipal Attorney
29 Concur: William D. Falsey, Municipal Manager

Respectfully submitted: Ethan A. Berkowitz, Mayor

2019 Approved General Government Capital Budget

Agenda Item 11. B.

Amendment No. 19

Amendment #19 - ASM MTG 20181120

Amendment to Proposed Capital Projects AO 2018-86

| Submitted by: Assem | ibly Members Croft ar | nd Quinn-Davidson |
|---------------------|-----------------------|-------------------------|
| PROPOSED AMENDMENT | Add New Project | Change Existing Project |

Department: Project Management & Engineering

Project Name: Chester Creek Flooding: Culvert Acquisition

Amount: \$200,000

Description of amendment:

Chester Creek flooding project – procuring a culvert for the project.

Funding Source:

Note funding source(s) in appropriate year for amendment:

| | Bonds | State | Federal | Other |
|-------|---------|-------|---------|-------|
| 2019 | 200,000 | | | |
| 2020 | | | | |
| 2021 | | | | |
| 2022 | | | | |
| 2023 | | | | |
| 2024 | | | | |
| Total | 200,000 | | | |

Municipal Clerk's Office Approved

Date: November 20, 2018

Submitted by:

Chair of the Assembly at the

Request of the Mayor

Prepared by:

Office of Management & Budget

For reading:

November 20, 2018

wert denle

ANCHORAGE, ALASKA AR No. 2018–297(S)

A RESOLUTION OF THE MUNICIPALITY OF ANCHORAGE ADOPTING THE 2019-2024 GENERAL GOVERNMENT CAPITAL IMPROVEMENT PROGRAM.

4 5 6

3

1 2

WHEREAS, the Mayor has presented the Proposed 2019-2024 General Government Capital Improvement Program (CIP) for the Municipality of Anchorage to the Assembly in accordance with Article XIII, Section 13.02 of the Municipal Charter; and

7 8 9

WHEREAS, in accordance with the Assembly schedule duly advertised public hearings were held on the 2019-2024 General Government CIP; now, therefore,

10 11 12

THE ANCHORAGE ASSEMBLY RESOLVES:

13 14

<u>Section 1.</u> The 2019-2024 General Government Capital Improvement Program, is hereby adopted as by AO 2018 – 86 (S).

15 16 17

<u>Section 2.</u> This resolution shall be effective immediately upon passage and approval by the Assembly.

18 19 20

PASSED AND APPROVED by the Anchorage Assembly this 20th day of November, 2018.

22 23

2425

21

ATTEST:

26 27 28

29

30

Municipal Clerk

DOC - 5

MUNICIPALITY OF ANCHORAGE ASSEMBLY MEMORANDUM

AM No. 608-2018

Meeting Date: October 9, 2018

| From: | MAYOR | |
|--------------|--|---|
| | | |
| Subject: | A RESOLU | JTION OF THE MUNICIPALITY OF ANCHORAGE |
| | ADOPTING | THE 2019-2024 GENERAL GOVERNMENT CAPITAL |
| | IMPROVEM | ENT PROGRAM |
| | | |
| The attache | ed Assembly | Resolution adopts the Proposed 2019-2024 General |
| Government | : Capital Impro | ovement Program. |
| | | |
| THE ADMIN | IISTRATION F | RECOMMENDS APPROVAL. |
| | | |
| Prepared by | : | Lance Wilber, Director, OMB |
| Concur: | | Alexander Slivka, CFO |
| Concur: | | William D. Falsey, Municipal Manager |
| Respectfully | submitted: | Ethan A. Berkowitz, Mayor |
| | The attache Government THE ADMIN Prepared by Concur: Concur: | Subject: A RESOLU ADOPTING IMPROVEM The attached Assembly Government Capital Impro THE ADMINISTRATION I Prepared by: Concur: |

MUNICIPALITY OF ANCHORAGE PLANNING AND ZONING COMMISSION RESOLUTION NO. 2018-028

A RESOLUTION RECOMMENDING APPROVAL TO THE ANCHORAGE ASSEMBLY OF THE GENERAL GOVERNMENT PROPOSED 2019 CAPITAL IMPROVEMENT BUDGET (CIB) AND PROPOSED 2019-2024 CAPITAL IMPROVEMENT PROGRAM (CIP).

(Case No. 2018-0090)

WHEREAS, Anchorage Municipal Code section 21.02.080C.2. states that the planning and zoning commission shall "review and make recommendations to the assembly and school board regarding the annual capital improvement program of the municipality and school district"; and

WHEREAS, the Municipality of Anchorage, Office of Management and Budget (OMB), has prepared its annual FY 2019 Capital Improvement Budget (CIB) and sixyear FY 2019-2024 Capital Improvement Program (CIP); and

WHEREAS, the Capital Improvement Budget identifies projects and funding sources for the upcoming fiscal year, and the Capital Improvement Program has a longer-term outlook that identifies projects for the next six years, including the upcoming fiscal year; and

WHEREAS, capital improvement programming is an integral planning and budgeting process affecting land use development and the provision of public services.

NOW, THEREFORE, BE IT RESOLVED by the Anchorage Planning and Zoning Commission that:

- A. The Commission makes the following findings of fact:
 - 1. The Capital Improvement Budget and the six-year Capital Improvement Program (CIB/CIP) is one of the primary tools for implementing the *comprehensive plan*, and making clear connections between the comprehensive plan and the annual capital improvements. When the next year's document is presented to the Planning and Zoning Commission, the Office of Management and Budget should provide a list of the previous year's capital projects and their status, along with any project implementation.
 - 2. The Planning and Zoning Commission appreciated the August 13, 2018, information briefing provided by the Office of Management and Budget on the preliminary draft of the proposed 2019 CIB and 2019-2024 CIP projects and map. This is a much improved process compared to previous years and the Commission looks forward to continuing this early informational briefing process in the preparation of next year's CIB/CIP.
 - 3. This is a big CIB budget and many of the proposed projects support the goals and actions in the adopted neighborhood, district, comprehensive, and functional plans.

Planning and Zoning Commission Resolution No. 2018-028 Page 2

- 4. Future CIB and CIP projects should include a greater emphasis on projects within the Reinvestment Focus Areas, as identified in the *Anchorage 2040 Land Use Plan*. This would enable new development in places where we want to see growth. We want the City to be excited about development, and these could be those areas.
- 5. It is recommended that future CIB projects that address a city initiative, such as *safety*, should be highlighted in the CIB as such. When trail or park improvements include lighting, wayfinding, and vegetation management, this should be noted as improving safety of these sites.
- 6. The Office of Management and Budget has improved its documentation of capital budget priorities. Overall, the proposed list of projects have been carefully thought out and presented in a well-prepared plan.
- 7. The Office of Management and Budget included a map of proposed 2019 Capital Improvement Budget projects. It was very helpful, and should continue to be included in future submittals.
- B. The Commission recommends to the Assembly approval of the 2019 Proposed Capital Improvement Budget and the six-year 2019–2024 Proposed Capital Improvement Program.

PASSED AND APPROVED by the Anchorage Planning and Zoning Commission on the 8th day of October, 2018.

ADOPTED by the Anchorage Planning and Zoning Commission this 5th day of November, 2018.

Michelle J. McNulty, AICP

Secretary

Tyler P. Robinson

Chair

(2018-0090)

ccw

Capital Overview

The capital budget consists of capital projects, which are a set of activities that maintain or improve a city asset, often referred to as infrastructure-from buildings, to park trails, to roads. These activities can be new construction, expansion, renovation, or replacement of existing infrastructure. Project costs can include the cost of land, engineering, architectural planning, and contractual services required to complete the project.

Capital projects also include purchase of infrastructure, plant, and equipment that meet the following thresholds:

| Land | Capitalize All |
|--------------------------------|----------------|
| Buildings | > \$100,000 |
| Building Improvements | > \$50,000 |
| Land Improvements | > \$50,000 |
| Machinery & Equipment | > \$5,000 |
| Vehicles | > \$5,000 |
| Office Furniture and Fixtures | > \$5,000 |
| Computer Software and Hardware | > \$1,000 |
| Infrastructure | > \$1,000,000 |
| Library Collections | Capitalize All |
| Art Objects | Capitalize All |
| | |

Project Budget

The Municipality has two documents that govern planning and funding of capital projects:

- Capital Improvement Budget (CIB) identifies project scope, funding sources, and cost for the upcoming fiscal year; and
- Capital Improvement Program (CIP) has a longer-term outlook that identifies projects for the next six years, including the upcoming fiscal year.

Planning Process

Management & Budget (OMB) prepares a draft of the upcoming year's CIB in March. For each proposed project title, the CIB lists its scope, funding source, amount, and timeline to complete the project. The Mayor's proposed capital budget includes projects identified by municipal departments and citizens that reflect his priorities, which are projects that protect the public's safety and take care of the existing infrastructure.

Starting in March, a survey is distributed to local community councils who prioritize projects as well as identify additional needs. In July, the Mayor's priorities are communicated to departments. By August, municipal departments combine the community council priorities, the Mayor's priorities, and the conditions of existing infrastructure to develop a proposed CIB/CIP draft for the Mayor. The Mayor might then request additional information and make changes, which are reflected in the CIB and CIP that is submitted to the Assembly as the proposed CIB and proposed CIP by the codified due date in early October.

Approval Process

The Anchorage Municipal Code (AMC) states the timeline for approval of the CIB and CIP:

- 120 days before the end of the fiscal year the Assembly must be provided a preliminary summary of the CIB and CIP (AMC 6.10.040). This summary is high-level and includes the total of the projects by department, year, and funding source;
- 90 days prior to the end of the fiscal year the proposed CIB and CIP are submitted to the Assembly (Section 13.03); and
- The Planning and Zoning Commission is required to review the capital budgets and make recommendations to the Assembly (AMC 21.10.015.A.6).

Once the proposed budgets are formally introduced in early October, the Assembly may hold work sessions to discuss the proposed budgets presented. Two public hearings are also required, which may be held in October and November, at which the public can testify.

In late November or early December, the Assembly takes final action on the proposed budgets. As part of this process, the Assembly can revise and adjust the capital budgets. The general government capital budget/capital program will be adopted at least 21 days prior to the end of the fiscal year of the Municipality (AMC 6.10.040).

Annual Capital Improvement Budget (CIB)^[1] and Capital Improvement Program (CIP)^[2] Development Process

Approximate Timing of Events JAN FEB MAR APR MAY JUN JUL AUG OCT NOV DEC CIB/CIP REVIEW BUDGET OMB analysis Community Community Council (CC) MOA Depts begin MOA Depts Preliminary and Work sessions Assembly Approved Council Surve Survey distributed developing CIB/CIP proposed CIB/CF CIB/CIP **PROCESS** generate Assembly amendments developed complete draft prepared and comments, and published of CIB/CIP introduced to Public hearings Assembly --Commissions review CC Survey results received Mayor review/comments Final approval BONDS Final Bond proposition Final Bond fact Bond Bond election Assembly Bond administration hearing - Assembly sheet distributed certified appropriation of propositions vote/ Bond propositions approves ballot election Bonds drafted (from developed and propositions approved introduced to CIB/CIP) Assembly STATE [3] / State Grants awarded Legislative Federal funding Liaison with Legislature during Legislative program priorities Budget Bill reviews Capital developed **FEDERAL** orogram approved session developed/ Budget Bill by Assembly and passed **GRANTS** delivered to delivered to Legislators Congress Assembly AR Approved (effective 7/1)

^[1] Refers to the current budget year, i.e., the next calendar year

^[2] Refers to the six year program including the current budget year and an additional five years

^[3] Grant funding requests are detailed in the CIB/CIP; State grant requests are subsequently summarized for the Legislature in a document referred to as the MOA Legislative Program; grants approved by the Legislature are included in the Capital Budget bill and forwarded to the Governor; grants included in the Capital Budget bill and not vetoed by the Governor become effective July 1.

Municipality of Anchorage Operating & Capital Budgets -- General Government / Utilities / Enterprises 2019 Budget Preparation Calendar (Preliminary) - May 2018

| Action | Date | | Category |
|---|---------------|---|-----------|
| Community Council Surveys Available Online | Mar 1 | | Capital |
| Community Council surveys due to OMB | May 31 | | Capital |
| Rollover of QuesticaBudget prior-year revised to budget-year proposed operating and capital | June | | All |
| Questica budget available to departments | June 6 | | All |
| OMB request CIB/CIP projects from Departments | June 18 | | Capital |
| All Department preliminary capital budget changes to CIB due to OMB | June 29 | | Capital |
| OMB distributes Mayor's funding guidance and priorities to departments | June 25-29 | | Operating |
| OMB review, analyze, compile preliminary CIB to Mayor | July 2-13 | | Capital |
| Mayor's first preliminary review of list of projects | July 16-17 | | Capital |
| Send preliminary CIB to Finance for fund certification | July 18-20 | | Capital |
| CIB discussion with Mayor | July 23-27 | | Capital |
| AEDC to provide data for Six-Year Fiscal Program | July 27 | | Operating |
| All departments submit proposed changes to operating budgets to OMB | July 30 | | Operating |
| OMB compiles summaries of department operating budget changes for Mayor review | July 31-Aug 3 | | All |
| Planning & Zoning Commission preview of preliminary working draft CIB/CIP for GG by coordinating with Departments | Aug 6 | | Capital |
| Treasury to provide to OMB preliminary revenue projections | Aug 8 | | Operating |
| Public Finance to provide fund balance, bond rating, and financial strategies data for Six-Year Fiscal Program | Aug 10 | | Operating |
| Treasury to provide revenue data for Six-Year Fiscal Program | Aug 10 | | Operating |
| Mayor's decisions on proposed CIB/CIP to OMB | Aug 13 | | Capital |
| OMB Completes Proposed CIB/CIP book | Aug 20 | | Capital |
| Mayor meets with departments and reviews budget proposals and PVRs | Aug 6-17 | | All |
| Service Area budgets due to OMB | Aug 17 | | Operating |
| O&M projections due to OMB (OMB to send out file prior to this date) | Aug 17 | | Operating |
| Public Finance to provide OMB: review of utility/enterprise 8 year summaries and revenue/expense statements, with focus on: debt, debt/equity ratios, cash pool, cash pool earnings, etc. | Aug | | All |
| Initial assessed value projection due to OMB from Prop. Appraisal | Aug | | Operating |
| Preliminary Tax Cap Calculation by OMB to Mayor | Aug 17 | | Operating |
| OMB submits Six-Year Fiscal Program to Mayor | Aug 20 | | All |
| Mayor's final decisions on operating budget | Aug 24 | | Operating |
| OMB run IGCs | Aug 24 | | Operating |
| ("120 Day Memo") Mayor's Preliminary budget information to Assembly and online (revenues, tax limit, service priorities, reorganizations, utility/enterprise business plans, update to utility/enterprise strategic plans, and proposed CIPs) { note: due Sat. Sept 1 by code, Monday Sept 3rd MOA holiday} | Aug 31 | A | All |
| OMB finalizes Proposed CIB/CIP book and Assembly documents | Sept 4-7 | | Capital |

Municipality of Anchorage

Operating & Capital Budgets -- General Government / Utilities / Enterprises 2019 Budget Preparation Calendar (Preliminary) - May 2018

| Action | Date | | Category |
|--|------------|---|-----------------|
| OMB completes GG operating and utility/enterprise budget books and Six- Year Fiscal Program | Sept 10-14 | | All |
| OMB completes assembly documents for GG operating and utility/enterprise budgets and Six-Year Fiscal Program | Sept 17-21 | | All |
| Assembly worksession, Overview & Highlights of Proposed Budgets | Sept 28 | | All |
| OMB submits budgets and Six-Year Fiscal Program to Assembly and online (NLT October 2) | Oct 2 | В | All |
| Formal introduction of Mayor's budgets to Assembly | Oct 9 | | All |
| Planning & Zoning Commission recommendations on CIB/CIP; (first Monday after Assembly introduction of Mayor's CIB/CIP) | Oct 15 | | Capital |
| Assembly Worksession - General Government Operating & Capital | Oct 19 | | All |
| Assembly Public Hearing # 1 on proposed budgets | Oct 23 | С | All |
| Assembly Worksession - Utilities/Enterp. Budgets & Legislative Program | Oct 26 | | Utl / Ent / Leg |
| Assembly Public Hearing # 2 on proposed budgets | Nov 7 | | All |
| Assembly Worksession - Assembly proposed amendments | Nov 15-16 | | All |
| Administration prepares S-Version | Nov 14-19 | | All |
| Assembly Meeting - Assembly amendments and adoption of budgets | Nov 20 | D | All |
| OMB / IT upload adopted budget into financial system for budget year use | Dec 3 | | Operating |

Note: All dates are subject to change.

Α

6.10.040 Submittal and adoption of municipal operating and capital budget. September

A. At least 120 days before the end of the fiscal year the Mayor shall submit to the Assembly the following:

- 1. A preliminary general government capital budget/capital program and utilities capital budget/capital program.
- 2. Proposed utility business plans and update to utility strategic plans.
- 3. Preliminary general government revenue plan, tax limitation, and administration service priorities.
- **4.** Major departmental consolidations, reorganizations or establishments necessitating changes to Chapter 3.10 or 3.20, pertaining to executive organization, and required by proposed budgets for the next fiscal year.

В

Section 13.02. Six-Year Fiscal Program. October

At least 90 days before the end of the fiscal year of the municipality the mayor shall submit to the assembly, with recommendations from the planning commission, a six-year program for public services, fiscal policies and capital improvements of the municipality. The program shall include estimates of the effect of capital improvement projects on maintenance, operation and personnel costs. The assembly shall hold at least one public hearing on the six-year program prior to adoption.

Section 13.03. Operating and capital budget. October

At least 90 days before the end of the fiscal year of the municipality the Mayor shall submit to the Assembly a proposed operating and capital budget for the next fiscal year. The form and content of the budget shall be consistent with the proposed six-year program. The Mayor shall submit with the budget an analysis of the fiscal implications of all tax levies and programs.

c

Section 13.04. Budget hearing.

The Assembly shall hold at least two public hearings on the proposed operating and capital budget for the next fiscal year, including one hearing at least 21 days after the budget is submitted to the Assembly, and one hearing at least seven but not more than 14 days prior to the adoption of the budget.

D

6.10.040 Submittal and adoption of municipal operating and capital budget.

B. The general government capital budget/capital program will be adopted at least 21 days prior to the end of the fiscal year of the municipality.

Funding Sources

General Obligation (GO) Bonds - GO bonds require voter approval and are placed before voters at the April election. Once approved and the bonds are sold, re-payment is included in the operating budget as debt service. As part of the bond approval process, the Municipality is required to disclose to voters any operations & maintenance (O&M) costs associated with each project. O&M and debt service to repay the bonds are excluded from the Municipality's tax limit.

Bond funding is used to purchase "bricks and mortar" type items with long useful lives. Bond funding can also be used to extend the life of an asset, but not repair it. Bond funding cannot generally be used to purchase assets with very short lives, but if there are sufficient long term assets being financed at the same time, a review can be done to verify that there is sufficient amortization in the early years to repay the debt on those short term items.

Annual debt issuance will be in accordance with the Municipality's formal Debt Management Policy approved by the Anchorage Assembly on July 12, 2016 on Assembly Resolution AR 2016-190. As Amended.

See page 7 for history of voter approved GO bonds.

State Grants - Requests for state funding are included in the Municipality's "Legislative Program" that is compiled by the Mayor, approved by the Assembly, and submitted to Anchorage area legislators and the Governor. The goal is to have funding for these projects included in the State of Alaska's capital budget as grants to the Municipality. If approved, these grants are typically effective on July 1, the start of the State's fiscal year.

See page 8 for history of State legislative grants awarded to the Municipality.

Federal grants - Applied for on an individual project basis and awarded based on the Federal agency's timetable.

Other - Other funding sources include mill levy and operating contributions that are approved in the Municipality's operating budget and are available as early as January. Also, tax-exempt financing, inter-fund loans, or donations are typical in this category. For tax-exempt financing, the term of the loan should not exceed the useful life of the asset nor the period over which it is depreciated (tangible asset) or amortized (intangible asset).

These other types of funding sources are primarily used when projects do not qualify for bonding or state or federal grants or the bonding or state or federal grant options have been exhausted. If the project is approved, the Assembly will decide on the terms and rates for the loans at the appropriation.

Operations & Maintenance (O&M)

Capital investments may generate operating costs and these costs are often times absorbed within the operating budget as on-going. However, these costs may reduce or increase as decisions and actions regarding the control and upkeep are made with the goal of increasing efficiency, reliability, and safety. Efficiency investments will often reduce overall operating cost. Reliability and safety investments might increase overall operating cost. Capturing these costs at the initiative level will help ensure sound decisions.

General Obligation Bond Propositions History of Voter Approved (in millions)

| | | | Parks and | |
|-------|-----------|----------|--------------|-------|
| | | 5 | Recreation, | |
| | Roads and | Public | Library, and | |
| Year | Transit | Safety | Museum | Total |
| 2018 | 35.6 | 4.6 | 7.3 | 47.5 |
| 2017 | 36.9 | 4.0 | 3.7 | 44.6 |
| 2016 | 36.6 | 7.9 | 3.4 | 47.9 |
| 2015 | 17.3 | 8.3 | 2.8 | 28.3 |
| 2014 | 22.1 | 2.5 | 2.6 | 27.1 |
| 2013 | 21.1 | 2.1 | 2.5 | 25.6 |
| 2012 | 27.5 | 1.6 | 2.8 | 31.8 |
| 2011 | 30.9 | 2.3 | - | 33.2 |
| 2010 | 31.3 | 1.9 | - | 33.2 |
| 2009 | 40.2 | 2.5 | - | 42.7 |
| 2008 | 45.5 | 4.7 | 8.9 | 59.1 |
| 2007 | 36.4 | 7.0 | 5.0 | 48.4 |
| 2006 | 41.1 | 2.0 | - | 43.1 |
| 2005 | 46.4 | 0.5 | - | 46.9 |
| 2004 | 46.5 | 8.9 | - | 55.4 |
| 2003 | 40.0 | 2.9 | - | 42.9 |
| 2002 | 34.7 | 10.7 | 1.0 | 46.4 |
| 2001 | 33.9 | 8.3 | 4.8 | 47.0 |
| 2000 | 28.8 | 6.3 | 8.0 | 43.1 |
| | | | | |
| Total | 652.7 | 89.0 | 52.6 | 794.2 |

State Legislative Grants History of Awards to the Municipality of Anchorage

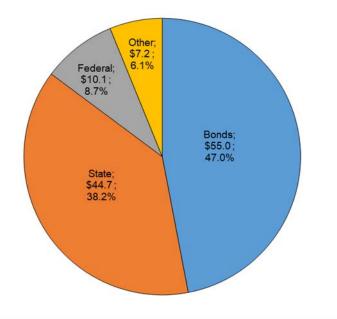
| ., | Capital | _ | | Health & Human | | Project Management & | Parks & Rec, Library, | | | |
|------|------------|------------|------------|-------------------|-----------|-------------------------|--------------------------|------------------|-------------|-------------|
| Year | Bill No. | Fire | Police | Services | Transit | Engineering | Museum | Facilities/ Misc | Other * | Total |
| 2018 | SB 142 | - | 2,000,000 | - | - | - | - | - | 20,000,000 | 22,000,000 |
| 2017 | SB 23** | - | - | - | - | - | - | - | - | - |
| 2016 | SB 138** | - | - | - | - | - | - | - | - | - |
| 2015 | SB 26** | - | - | - | - | - | - | - | - | - |
| 2014 | SB 119 | - | - | - | - | 37,936,581 | 250,000 | 41,948,370 | - | 80,134,951 |
| 2013 | SB 18 | 1,550,000 | - | - | - | 65,910,244 | 1,313,000 | 38,492,500 | - | 107,265,744 |
| 2012 | SB 160 | 3,266,700 | 3,100,000 | - | 1,075,000 | 106,125,250 | 6,963,150 | 31,267,375 | 98,500,000 | 250,297,475 |
| 2011 | SB 46 | 1,477,100 | 3,466,300 | - | - | 49,527,850 | 80,000 | 551,150 | 30,000,000 | 85,102,400 |
| 2010 | SB 230 | 150,000 | 450,000 | - | 250,000 | 47,901,000 | 2,206,000 | 13,125,000 | 10,155,000 | 74,237,000 |
| 2009 | SB 75 | - | - | - | - | - | - | 1,000,000 | - | 1,000,000 |
| 2008 | SB 221/256 | 54,400 | 40,000 | - | - | 81,895,500 | 1,620,000 | 16,491,000 | 2,940,000 | 103,040,900 |
| 2007 | SB 53 | 190,000 | 567,500 | - | 1,300,000 | 39,102,000 | 1,525,000 | 2,120,000 | 4,111,000 | 48,915,500 |
| 2006 | SB 231 | 9,197,500 | 236,000 | - | 320,000 | 28,125,000 | 11,065,800 | 2,500,000 | 10,000,000 | 61,444,300 |
| 2005 | SB 46 | 666,500 | 100,000 | - | - | 35,325,000 | 615,000 | 7,000,000 | 1,010,000 | 44,716,500 |
| 2004 | SB 283 | - | 100,000 | - | - | 424,000 | - | - | 125,000 | 649,000 |
| 2003 | SB 100 | - | 75,000 | - | - | 1,169,083 | 50,000 | - | - | 1,294,083 |
| 2002 | SB 2006 | 440,000 | - | 55,000 | - | 7,217,252 | 30,000 | 2,150,000 | 376,294 | 10,268,546 |
| 2001 | SB 29 | 367,800 | 30,000 | 200,000 | - | 8,336,000 | 125,167 | 1,250,000 | - | 10,308,967 |
| 2000 | SB 192 | 484,000 | 500,000 | - | - | 820,000 | 1,568,398 | 970,000 | - | 4,342,398 |
| 1999 | SB 32 | 1,180,000 | - | - | - | 400,000 | 1,600,000 | 1,110,000 | - | 4,290,000 |
| 1998 | SB 231 | 25,000 | - | - | - | 2,048,996 | 1,994,484 | 1,131,158 | - | 5,199,638 |
| 1998 | SB 231 | - | - | - | - | (1,253,446) | - | - | - | (1,253,446) |
| 1997 | SB 107 | 245,000 | - | - | - | 1,553,464 | 1,704,000 | 2,980,000 | - | 6,482,464 |
| 1997 | SB 107 | - | - | - | - | (230,421) | (18,793) | - | - | (249,214) |
| | Total | 19,294,000 | 10,664,800 | 255,000 | 2,945,000 | 512,333,353 | 32,691,206 | 164,086,553 | 177,217,294 | 919,487,206 |

^{*} Includes grants to Port of Alaska
** The Municipality did not receive any State Legislative grants in 2015 (SFY 2016), 2016 (SFY 2017) and 2017 (SFY 2018).

2019 Capital Improvement Budget

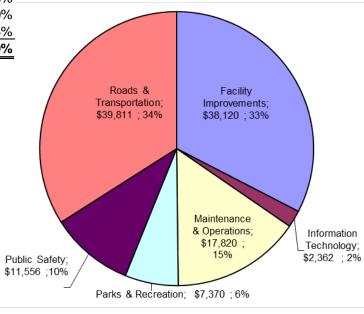
2019 Approved Funding Sources

| Source | \$ (n | nillions) | % |
|---------|-------|-----------|--------|
| Bonds | \$ | 55.0 | 47.0% |
| State | \$ | 44.7 | 38.2% |
| Federal | \$ | 10.1 | 8.7% |
| Other | \$ | 7.2 | 6.1% |
| Total | \$ | 117.0 | 100.0% |



2019 Project Totals by Functioning Group (in thousands)

| Category | \$ | % |
|--------------------------|---------------|------|
| Facility Improvements | \$ 38,120 | 33% |
| Information Technology | \$ 2,362 | 2% |
| Maintenance & Operations | \$ 17,820 | 15% |
| Parks & Recreation | \$ 7,370 | 6% |
| Public Safety | \$ 11,556 | 10% |
| Roads & Transportation | \$ 39,811 | 34% |
| Total | \$ 117,039 | 100% |



Significant Non-Routine Capital Projects

Most of the approved capital budget is for routine-projects such as paving roads and rehabilitation of municipal facilities. There are a few significant non-routine projects that are one-time in nature; some may have significant impact on the operating budget as defined in the project details.

Academy Dr/Vanguard Dr Area Traffic Circulation Improvements – Brayton Dr to Abbott Rd – \$3,000,000

This project will upgrade Academy Drive/Vanguard Road to urban collector standards. The improvements will be coordinated with the state project that will construct a 92nd Avenue underpass at the Seward Highway. Improvements are expected to include new pavement and drainage, pedestrian facilities on both sides, street lighting to current standards, and landscaping. A traffic light or roundabout at the intersection with Abbott Road may be included with the project. The 2019 and 2020 bond amounts are for right-of-way acquisition and are necessary to keep the project on schedule ahead of the State of Alaska (SOA) Department of Transportation's planned underpass in the 92nd Avenue alignment. (Project Management & Engineering Department, page PME - 35)

Anchorage Area-Wide Radio Network Infrastructure Upgrade – \$2,950,000

Upgrade the Anchorage Area-Wide Area Radio Network (AWARN) infrastructure to comply with mandates for Alaskan public safety communications interoperability. This funding request will be used to replace 13 microwave links that connect interagency (Anchorage Police Department, Anchorage Fire Department, and other municipal departments) voice and data radio communication sites together. These links allow mobile personnel throughout the Municipality to communicate among themselves as well as other governmental agencies. The existing equipment was purchased between 1999 and 2006 it is obsolete, no longer supported by manufacturers and becoming undependable. (Maintenance & Operations Department, page MO - 7)

Anchorage Senior Center – \$2,222,000

This project will replace approximately 8,000 sqft of carpet within the senior center that with regular wear and tear has become a tripping hazard for seniors. The project includes renovation of the bathrooms to bring them to Americans with Disabilities Act (ADA) compliant. Includes compliance for commode height, railings, sink and door accessibility and flooring. The roof has reached its useful life and deterioration of the structure contributes to frequent roof leaks requiring repairs and patches. The aging roof and garage facility will be addressed during this project. (Anchorage Health Department, page HD - 3)

APD Headquarters Evidence/Crime Lab Remodel – \$3,500,000

This funding will remodel the current headquarters building at 4501 Elmore Rd. The first level will convert into mainly warehouse space when Detectives and Patrol Administration relocate to the new headquarters building downtown. The crime lab will be expanded to double its current size and the evidence area will be expanded from approximately 4,500 sqft to 30,000 sqft allowing at least one of the outside evidence warehouses to be vacated. (Anchorage Police Department, page PD - 4)

Campbell Woods Subd Area Road and Drainage Improvements – \$4,000,000

This project will construct drainage improvements in the Campbell Woods subdivision area. The existing storm drain in Edinburgh Drive is undersized. High ground water in the area has led to flooding in residential crawl spaces and cracking/frost heaving of the road surface. The storm drain in Edinburgh Drive is expected to be replaced, in addition, a new connection running south from Lennox Circle will also be constructed. Reconstructing most

of the roads in the subdivision is also expected. The construction is anticipated to be completed in four phases and funding will be pursued accordingly. (Project Management & Engineering Department, page PME - 48)

Chugiak Senior Center – \$791,000

This project includes replacing carpet due to buckling and detaching creating safety concerns; includes both administrative and assisted living areas. This funding will be used for parking lot repair, resurfacing, and paving the gravel lot. As well as constructing covered carports for residents to address safety concerns. (Anchorage Health Department, page HD - 5)

Reka Dr Southside Separated Pedestrian Facility and Storm Drain Replacement – Bragaw St to Pine St – \$5,200,000

Construction will improve pedestrian safety and address deteriorating pavement. In addition, it was determined the storm drain pipe in Reka Drive is in a state of imminent collapse. One segment was already replaced in an emergency fix after a failure. This project will construct a separated sidewalk along the south side of this collector street, serving students at Russian Jack Elementary School. The storm drain will also be replaced. A pavement overlay and traffic calming may also be included in the scope. The 2019 bond funding is for a 2019 construction start. (Project Management & Engineering Department, page PME - 139)

Tudor Centre Dr/Diplomacy Dr Area Resurfacing – \$2,500,000

These roads require an enormous amount of time in maintenance; they are plagued by potholes that demand constant attention. The roads were rated Condition F in the 2014 Governmental Accounting Standards Board (GASB) road survey. This funding would resurface these roads by rotomilling, reclaiming, or overlaying and bring all pedestrian facilities into Americans with Disabilities Act (ADA) compliance. (Project Management & Engineering Department, page PME - 159)

2019 - 2024 Capital Improvement Program

The 2019-2024 Capital Improvement Program (CIP) is a compilation of capital projects proposed for design and/or construction, or purchase and installation during the next six years. For each project proposed, the following items have been included:

- a narrative description of each project;
- the estimated cost of the project or phase of the project;
- the financial effect of the project on operation and maintenance costs

The 2019-2024 CIP was formulated with the participation of Community Councils. Many recommendations have been incorporated into the CIP and noted on the projects of the Community Councils' priority ranking. Informational meetings and review sessions will be held with interested citizen groups, the Planning and Zoning Commission, and the Assembly. Also reflected in the document are needs identified by the staff of the general government departments who would oversee the projects.

Anchorage School District and municipal utility and enterprise departments present separate capital budget/program documents; historical financial data reflected in this document does not include the Anchorage School District or municipal utilities, unless specifically noted.

2019 - 2024 O&M

As capital requests are reviewed, awareness of potential operating costs associated with projects is identified at an individual project detail level for the year(s) after the work is complete. For 2019 – 2024 CIP O&M, the identified costs are increases to the operating budget due to addition of facilities expansion (utilities, etc) and road improvements (street maintenance). Yearly costs by departments are projected as follows:

2019 - 2024 Capital Improvement Program Operations & Maintenance Estimate

(In Thousands) 2019 2022 2023 2024 **Department** 2020 2021 Total 2.206 Information Technology 829 1.562 1,899 2.048 2,172 10,716 Library 500 500 500 500 2,000 Maintenance & Operations 1 56 102 118 117 117 511 Parks & Recreation 978 166 192 190 186 152 92 Project Management & Engineering 189 189 223 223 223 50 1,097 Traffic 20 35 35 35 35 160 Total 1,205 2,534 2,949 3,110 3,233 2,431 15,462

2019 Capital Improvement Budget Department Summary by Funding Source

| Department | | Bonds | State | Federal | Other | Total |
|----------------------------------|-------|--------|--------|---------|-------|---------|
| Economic & Community Development | | - | - | - | 225 | 225 |
| Fire | | 4,380 | - | - | 226 | 4,606 |
| Health | | 3,013 | - | - | 60 | 3,073 |
| Information Technology | | - | - | - | 2,137 | 2,137 |
| Library | | 1,160 | 2,300 | - | - | 3,460 |
| Maintenance & Operations | | 4,290 | 42,401 | - | 2,826 | 49,517 |
| Parks & Recreation | | 3,950 | - | 1,400 | 1,120 | 6,470 |
| Police | | 3,500 | - | - | - | 3,500 |
| Project Management & Engineering | | 31,700 | - | - | 600 | 32,300 |
| Public Transportation | | 1,506 | - | 8,745 | - | 10,251 |
| Traffic | | 1,500 | - | - | - | 1,500 |
| | Total | 54,999 | 44,701 | 10,145 | 7,194 | 117,039 |

2019 Capital Improvement Budget Department Summary by Division and Funding Source

| Department | Bonds | State | Federal | Other | Total |
|--------------------------------------|--------|--------|---------|-------|--------|
| Economic & Community Development | | | | | |
| ECD Administration | - | - | - | 225 | 225 |
| Economic & Community Development | - | - | - | 225 | 225 |
| Fire | | | | | |
| FD Administration | 3,680 | - | - | 226 | 3,906 |
| FD Emergency Operations | 700 | - | - | - | 700 |
| Fire | 4,380 | - | - | 226 | 4,606 |
| Health | | | | | |
| AHD Administration | - | - | - | 60 | 60 |
| AHD Human Services | 3,013 | - | - | - | 3,013 |
| Health | 3,013 | - | - | 60 | 3,073 |
| Information Technology | | | | | |
| IT Application Services | - | - | - | 164 | 164 |
| IT Data Services | - | - | - | 225 | 225 |
| IT SAP Services | - | - | - | 350 | 350 |
| IT Security | - | - | - | 500 | 500 |
| IT Technology Services | - | - | - | 898 | 898 |
| Information Technology | - | - | - | 2,137 | 2,137 |
| Library | | | | | |
| Library | 1,160 | 2,300 | - | - | 3,460 |
| Library | 1,160 | 2,300 | - | - | 3,460 |
| Maintenance & Operations | | | | | |
| MO Maintenance & Operations | 4,290 | 42,401 | - | 2,826 | 49,517 |
| Maintenance & Operations | 4,290 | 42,401 | - | 2,826 | 49,517 |
| Parks & Recreation | | | | | |
| P&R Anch Administration | 3,950 | - | 1,400 | - | 5,350 |
| P&R Eagle River/Chugiak | - | - | - | 1,120 | 1,120 |
| Parks & Recreation | 3,950 | - | 1,400 | 1,120 | 6,470 |
| Police | | | | | |
| PD Admin & Resources | 3,500 | - | - | - | 3,500 |
| Police | 3,500 | - | - | - | 3,500 |
| Project Management & Engineering | | | | | |
| PME Project Management & Engineering | 31,700 | - | - | 600 | 32,300 |
| Project Management & Engineering | 31,700 | - | - | 600 | 32,300 |
| Public Transportation | | | | | |
| PTD Administration | 200 | - | 2,250 | - | 2,450 |
| PTD Operations & Maintenance | 1,306 | - | 6,495 | - | 7,801 |
| Public Transportation | 1,506 | - | 8,745 | - | 10,251 |

2019 Capital Improvement Budget Department Summary by Division and Funding Source

| Department | | Bonds | State | Federal | Other | Total |
|------------------------|---------|--------|--------|---------|-------|---------|
| Traffic | | | | | | |
| TR Traffic Engineering | | 1,500 | - | - | - | 1,500 |
| | Traffic | 1,500 | - | - | - | 1,500 |
| | Total | 54,999 | 44,701 | 10,145 | 7,194 | 117,039 |

2019 Capital Improvement Budget Bond Funding Requests by Department

| Projects | Bonds | State | Federal | Other | Total |
|--|-------|-------|---------|-------|-------|
| Fire | | | | | |
| FD Administration | | | | | |
| Decontamination and Rehabilitation Vehicle | 350 | _ | _ | _ | 350 |
| Fire Air Resources Equipment Replacement | 2,250 | _ | _ | 226 | 2,476 |
| Fire Engine Replacement | 800 | _ | _ | | 800 |
| Fire Lifepack 12 Cardiac Monitors the Lucas CPR | 280 | _ | _ | - | 280 |
| Chest Compression Systems Replacement | | | | | |
| FD Emergency Operations | | | | | |
| Fire Ambulance Replacement | 700 | - | - | - | 700 |
| Fire | 4,380 | - | _ | 226 | 4,606 |
| | • | | | | • |
| Health | | | | | |
| AHD Human Services | | | | | |
| Anchorage Senior Center | 2,222 | - | - | - | 2,222 |
| Chugiak Senior Center | 791 | - | | | 791 |
| Health | 3,013 | - | - | - | 3,013 |
| Library | | | | | |
| Library | | | | | |
| Girdwood Library - Rehabilitation and Upgrades (for | 135 | - | - | - | 135 |
| 10 Year Anniversary) | | | | | |
| Loussac Library - Elevator Modernization | 950 | - | - | - | 950 |
| Mountain View Library - Safety Rehabilitation and Upgrades (for 10 Year Anniversary) | 75 | - | - | - | 75 |
| Library | 1,160 | - | - | - | 1,160 |
| Maintenance & Operations | | | | | |
| MO Maintenance & Operations | | | | | |
| Anchorage Area-Wide Radio Network Infrastructure | 2,950 | - | - | - | 2,950 |
| Upgrade | • | | | | • |
| Anchorage Memorial Cemetery | 350 | - | - | - | 350 |
| Facility Safety/Code Upgrades | 490 | - | - | - | 490 |
| Porcupine Building Roof Replacement | 500 | - | | - | 500 |
| Maintenance & Operations | 4,290 | - | - | - | 4,290 |
| Parks & Recreation | | | | | |
| P&R Anch Administration | | | | | |
| Campbell Creek Trail Rehabilitation and Way Finding | 750 | _ | _ | - | 750 |
| Chester Creek Complex Facility Safety, Security and ADA Upgrades | 400 | - | - | - | 400 |
| Cuddy Family Midtown Park Warming Facility | 250 | _ | _ | _ | 250 |
| Dave Rose Park - Parking Lot Expansion | 50 | _ | _ | _ | 50 |
| Elderberry Park | 500 | _ | _ | - | 500 |
| Facility Safety Upgrades | 200 | _ | _ | - | 200 |
| Government Hill Community-wide Park Plan and | 150 | - | - | - | 150 |
| Improvements | | | | | |
| Hamilton Park Trail and Playground Renovation | 200 | - | - | - | 200 |
| Northeast Connector Trail | 300 | - | 1,400 | - | 1,700 |
| Russian Jack Springs Park Safety and ADA Improvements | 350 | - | - | - | 350 |
| • | | | | | |

2019 Capital Improvement Budget Bond Funding Requests by Department

| Projects | Bonds | State | Federal | Other | Total |
|--|-------|-------|---------|-------|-------|
| Tikishla Park | 400 | _ | _ | - | 400 |
| Ure Park Improvements | 100 | _ | - | - | 100 |
| William B Lyons Park Playground Installation | 300 | - | - | - | 300 |
| Parks & Recreation | 3,950 | - | 1,400 | - | 5,350 |
| Police | | | | | |
| PD Admin & Resources | | | | | |
| APD Headquarters Evidence/Crime Lab Remodel | 3,500 | _ | - | - | 3,500 |
| Police | 3,500 | - | - | - | 3,500 |
| Project Management & Engineering | | | | | |
| PME Project Management & Engineering | | | | | |
| 120th Ave Upgrade - Johns Rd to Old Seward Hwy | 1,000 | _ | _ | _ | 1,000 |
| 15th Ave Surface Rehab - Minnesota Dr to Gambell | 500 | _ | _ | _ | 500 |
| St | | | | | 000 |
| 4th Ave Signals and Lighting Upgrade - A St to E St | 3,000 | - | - | - | 3,000 |
| Academy Dr/Vanguard Dr Area Traffic Circulation | 3,000 | - | - | - | 3,000 |
| Improvements - Brayton Dr to Abbott Rd | | | | | |
| ADA Improvements | 500 | - | - | - | 500 |
| Alaska Railroad Crossing Rehabs | 500 | - | - | - | 500 |
| ARDSA Alley Paving | 300 | - | - | - | 300 |
| ARDSA Street Light Improvements | 250 | - | - | - | 250 |
| Campbell Woods Subd Area Road and Drainage Improvements | 4,000 | - | - | - | 4,000 |
| Chester Creek Flooding: Culvert Acquisition | 200 | - | - | - | 200 |
| Commercial Dr Surface Rehab - 3rd Ave to Mountain View Dr | 500 | - | - | - | 500 |
| E 68th Ave/Greenwood Dr Area Drainage Improvements | 300 | - | - | - | 300 |
| Flooding, Glaciation, and Drainage Annual Program | 1,400 | - | - | - | 1,400 |
| Four Seasons Mobile Home Park Area Storm Drain Improvements | 400 | - | - | - | 400 |
| Image Dr/Reflection Dr Area Road Reconstruction | 2,000 | - | - | - | 2,000 |
| Intersection Resurfacing | 100 | - | - | - | 100 |
| Kwik Log Subdivision Area Surface Rehab | 150 | - | - | - | 150 |
| Lois Drive Survey and Design | 500 | - | - | - | 500 |
| Low Impact Development Annual Program | 250 | - | - | - | 250 |
| Mesquite Cir and E 80th Ave Area Lighting Improvements | 500 | - | - | - | 500 |
| Old Seward Hwy Surface Rehab - Tudor Rd to International Airport Rd | 500 | - | - | - | 500 |
| Pedestrian Safety and Rehab Annual Program | 1,000 | _ | _ | _ | 1,000 |
| Recycled Asphalt Pavement (RAP) and Subbase Rehabilitation | 600 | - | - | - | 600 |
| Reka Dr Southside Separated Pedestrian Facility and Storm Drain Replacement - Bragaw St to Pine St | 5,200 | - | - | - | 5,200 |
| Road and Storm Drain Improvements Annual Program | 1,000 | - | - | - | 1,000 |
| Sound Barrier/Retaining Wall Replacement | 250 | _ | _ | _ | 250 |
| Storm Drain Condition Assessment and Rehabilitation Program | 1,000 | - | - | - | 1,000 |

2019 Capital Improvement Budget Bond Funding Requests by Department

| Projects | Bonds | State | Federal | Other | Total |
|---|--------|-------|---------|-------|--------|
| Tall Spruce/Whitehall/Crawford/Terry Resurfacing | 300 | - | - | - | 300 |
| Tudor Centre Dr/Diplomacy Dr Area Resurfacing | 2,500 | - | - | - | 2,500 |
| Project Management & Engineering | 31,700 | - | - | - | 31,700 |
| Public Transportation | | | | | |
| PTD Administration | | | | | |
| C St and 7th Ave Bus Stop Improvement | 200 | - | 1,000 | - | 1,200 |
| PTD Operations & Maintenance | | | | | |
| Bus Stop Improvements | 76 | - | 380 | - | 456 |
| Capital Vehicle Maintenance | 40 | - | 200 | - | 240 |
| ITS/Automated Operating Systems | 400 | - | 2,000 | - | 2,400 |
| Support Equipment | 40 | - | 200 | - | 240 |
| Transit Facility Rehab/Upgrades | 390 | - | 2,000 | - | 2,390 |
| Transit Fleet Vehicle Replacement | 360 | - | 1,715 | - | 2,075 |
| Public Transportation | 1,506 | - | 7,495 | - | 9,001 |
| Traffic | | | | | |
| TR Traffic Engineering | | | | | |
| Anchorage Signal System, Signage, and Safety Improvements | 250 | - | - | - | 250 |
| Intersection Safety and Congestion Relief Annual Program | 250 | - | - | - | 250 |
| School Zone Safety | 500 | - | - | - | 500 |
| Traffic Calming and Safety Improvements | 500 | - | - | - | 500 |
| Traffic | 1,500 | - | - | - | 1,500 |
| Total | 54,999 | - | 8,895 | 226 | 64,120 |

2019 Capital Improvement Budget State Funding Requests by Department

| Projects | State | Bonds | Federal | Other | Total |
|--|--------|-------|---------|-------|--------|
| Library | | | | | |
| Library | | | | | |
| Downtown Library | 2,300 | _ | _ | _ | 2,300 |
| Library | 2,300 | _ | - | _ | 2,300 |
| Maintenance & Operations | | | | | |
| MO Maintenance & Operations | | | | | |
| AFD Vehicle Maintenance Facility Upgrades | 500 | _ | _ | _ | 500 |
| Anchorage Golf Course | 6,250 | _ | _ | _ | 6,250 |
| Anchorage Historical Properties Renovations | 2,920 | _ | _ | _ | 2,920 |
| Anchorage Senior Center Renovations | 3,680 | _ | _ | - | 3,680 |
| Anchorage Senior Center Sky Light Replacement | 250 | _ | _ | - | 250 |
| APDES Stormwater Maintenance Equipment | 2,600 | _ | _ | - | 2,600 |
| Ben Boeke Ice Arena Upgrades | 745 | - | _ | - | 745 |
| Chugiak Senior Center Phase II and III | 5,080 | _ | _ | _ | 5,080 |
| Dempsey Anderson Ice Arena Upgrades | 680 | _ | _ | _ | 680 |
| Dena'ina Center | 1,125 | - | - | - | 1,125 |
| Deteriorated Properties Remediation | 900 | - | - | - | 900 |
| Egan Center Upgrades | 225 | - | - | - | 225 |
| Fleet Maintenance Shop | 750 | - | - | - | 750 |
| Girdwood Multipurpose Community Facility | 2,856 | - | - | - | 2,856 |
| Major Municipal Facility Fire Alarm System | 500 | - | - | - | 500 |
| Replacement Phase III | | | | | |
| Major Municipal Facility Upgrade Projects - Deferred | 1,200 | - | - | - | 1,200 |
| Performing Arts Center Upgrades | 3,700 | - | - | - | 3,700 |
| Pool Filtration System | 2,000 | - | - | - | 2,000 |
| Reeve Blvd Street Maintenance Facility | 2,300 | - | - | - | 2,300 |
| Replace Glacier City Hall and Little Bears Facilities - Girdwood | 1,500 | - | - | - | 1,500 |
| Security Fencing at Old ANMC Hospital Property | 200 | - | - | - | 200 |
| Sullivan Arena Facility Upgrades | 940 | - | - | - | 940 |
| Underground Contaminated Site Remediation | 1,500 | - | - | - | 1,500 |
| Maintenance & Operations | 42,401 | - | - | - | 42,401 |
| Total | 44,701 | - | - | - | 44,701 |

2019 Capital Improvement Budget Federal Funding Requests by Department

| Projects | Federal | Bonds | State | Other | Total |
|---------------------------------------|---------|-------|-------|-------|--------|
| Parks & Recreation | | | | | |
| P&R Anch Administration | | | | | |
| Northeast Connector Trail | 1,400 | 300 | - | - | 1,700 |
| Parks & Recreation | 1,400 | 300 | - | - | 1,700 |
| Public Transportation | | | | | |
| PTD Administration | | | | | |
| Bus Storage Roof Repair | 1,250 | - | - | - | 1,250 |
| C St and 7th Ave Bus Stop Improvement | 1,000 | 200 | - | - | 1,200 |
| PTD Operations & Maintenance | | | | | |
| Bus Stop Improvements | 380 | 76 | - | - | 456 |
| Capital Vehicle Maintenance | 200 | 40 | - | - | 240 |
| ITS/Automated Operating Systems | 2,000 | 400 | - | - | 2,400 |
| Support Equipment | 200 | 40 | - | - | 240 |
| Transit Facility Rehab/Upgrades | 2,000 | 390 | - | - | 2,390 |
| Transit Fleet Vehicle Replacement | 1,715 | 360 | - | - | 2,075 |
| Public Transportation | 8,745 | 1,506 | - | - | 10,251 |
| Total | 10,145 | 1,806 | - | - | 11,951 |

2019 Capital Improvement Budget Other Funding Requests by Department

| Projects | Other | Bonds | State | Federal | Total |
|--|----------|-------|-------|---------|----------|
| Economic & Community Development | | | | | |
| ECD Administration | | | | | |
| Geographic Information Systems (GIS) Image Update | 225 | _ | _ | _ | 225 |
| Economic & Community Development | 225 | | | | 225 |
| Economic & Community Development | 223 | - | - | - | 223 |
| Fire | | | | | |
| FD Administration | | | | | |
| Fire Air Resources Equipment Replacement | 226 | 2,250 | - | - | 2,476 |
| Fire | 226 | 2,250 | _ | _ | 2,476 |
| | | _, | | | _, |
| Health | | | | | |
| AHD Administration | | | | | |
| Animal Care and Control Facility Kennel Flooring Replacement | 60 | - | - | - | 60 |
| Health | 60 | - | - | - | 60 |
| Information Technology | | | | | |
| | | | | | |
| IT Application Services | 67 | | | | 67 |
| Application Services Hardware and Software | 67 97 | - | - | - | 67 97 |
| ASM and AFM Security Modules for F-5 IT Data Services | 91 | - | - | - | 91 |
| | 225 | | | | 225 |
| Records Management Storage | 223 | - | - | - | 223 |
| IT SAP Services SAP Infrastructure Development | 350 | | | | 350 |
| · | 330 | - | - | - | 330 |
| IT Security Security Hardware and Software Refresh | 500 | | | | 500 |
| · · | 300 | - | _ | - | 300 |
| IT Technology Services Database Infrastructure Replacement | 100 | | | | 100 |
| Desktop Life Cycle Management | 20 | - | _ | - | 20 |
| Network/Equipment Life Cycle Management | 300 | _ | | _ | 300 |
| PBX Phone System Life Cycle Management | 75 | _ | _ | _ | 75 |
| Server and Storage Hardware and Software Life | 403 | _ | _ | _ | 403 |
| Cycle Management | .00 | | | | 100 |
| Information Technology | 2,137 | - | - | - | 2,137 |
| Maintenance & Operations | | | | | |
| MO Maintenance & Operations | | | | | |
| 1% for Art Conservation | 50 | _ | _ | _ | 50 |
| Fleet Maintenance Replacement Purchases | 2,300 | _ | _ | _ | 2,300 |
| Major Municipal Facility Upgrade Projects | 476 | _ | _ | _ | 476 |
| Maintenance & Operations | | - | _ | _ | 2,826 |
| · | · | | | | · |
| Parks & Recreation | | | | | |
| P&R Eagle River/Chugiak | | | | | |
| Beach Lake Lodge and Cabin Improvements | 100 | - | - | - | 100 |
| Beach Lake Road Improvements | 400 | - | - | - | 400 |
| Chugiak Pool Improvements and Equipment | 250 | - | - | - | 250 |
| Dog Park(s) Planning and Development | 300 | - | - | - | 300 |
| Security Cameras | 70 | - | - | - | 70 |

2019 Capital Improvement Budget Other Funding Requests by Department

| Projects | Other | Bonds | State | Federal | Total |
|---|-------|-------|-------|---------|-------|
| Parks & Recreation | 1,120 | - | - | - | 1,120 |
| Project Management & Engineering | | | | | |
| PME Project Management & Engineering | | | | | |
| Eagle River/Chugiak Road and Drainage Rehab | 600 | - | - | - | 600 |
| Project Management & Engineering | 600 | - | - | - | 600 |
| Total | 7,194 | 2,250 | - | - | 9,444 |

2019 Capital Improvement Budget All Projects - Alphabetically (in thousands)

| Projects | Department | Bonds | State | Federal | Other | Total |
|--|------------|----------|-------|---------|-------|--------------|
| 1% for Art Conservation | MO | - | - | - | 50 | 50 |
| 120th Ave Upgrade - Johns Rd to Old Seward Hwy | PME | 1,000 | - | - | - | 1,000 |
| 15th Ave Surface Rehab - Minnesota Dr to Gambell St | PME | 500 | - | - | - | 500 |
| 4th Ave Signals and Lighting Upgrade - A St to E St | PME | 3,000 | - | - | - | 3,000 |
| Academy Dr/Vanguard Dr Area Traffic Circulation | PME | 3,000 | - | - | - | 3,000 |
| Improvements - Brayton Dr to Abbott Rd | | -, | | | | -, |
| ADA Improvements | PME | 500 | - | - | - | 500 |
| AFD Vehicle Maintenance Facility Upgrades | MO | - | 500 | - | - | 500 |
| Alaska Railroad Crossing Rehabs | PME | 500 | - | _ | _ | 500 |
| Anchorage Area-Wide Radio Network Infrastructure Upgrade | MO | 2,950 | _ | _ | _ | 2,950 |
| Anchorage Golf Course | MO | _, | 6,250 | _ | _ | 6,250 |
| Anchorage Historical Properties Renovations | MO | _ | 2,920 | _ | _ | 2,920 |
| Anchorage Memorial Cemetery | MO | 350 | _,0_0 | _ | _ | 350 |
| Anchorage Senior Center | HD | 2,222 | _ | _ | _ | 2,222 |
| Anchorage Senior Center Renovations | MO | -, | 3,680 | _ | _ | 3,680 |
| Anchorage Senior Center Sky Light Replacement | MO | _ | 250 | _ | _ | 250 |
| Anchorage Signal System, Signage, and Safety Improvements | | 250 | 200 | _ | _ | 250 |
| Animal Care and Control Facility Kennel Flooring Replacement | | 200 | _ | _ | 60 | 60 |
| APD Headquarters Evidence/Crime Lab Remodel | PD | 3,500 | _ | - | - | 3,500 |
| · | MO | 3,300 | 2 600 | _ | _ | - |
| Application Sonitors Hardware and Software | IT | - | 2,600 | - | 67 | 2,600 67 |
| Application Services Hardware and Software | PME | | - | | - | |
| ARDSA Alley Paving | | 300 | - | - | | 300 |
| ARDSA Street Light Improvements | PME | 250 | - | - | - | 250 |
| ASM and AFM Security Modules for F-5 | IT | - | - | - | 97 | 97 |
| Beach Lake Lodge and Cabin Improvements | PR | - | - | - | 100 | 100 |
| Beach Lake Road Improvements | PR | - | | - | 400 | 400 |
| Ben Boeke Ice Arena Upgrades | MO | - | 745 | - | - | 745 |
| Bus Stop Improvements | PT | 76 | - | 380 | = | 456 |
| Bus Storage Roof Repair | PT | | - | 1,250 | - | 1,250 |
| C St and 7th Ave Bus Stop Improvement | PT | 200 | - | 1,000 | = | 1,200 |
| Campbell Creek Trail Rehabilitation and Way Finding | PR | 750 | - | - | - | 750 |
| Campbell Woods Subd Area Road and Drainage | PME | 4,000 | - | - | - | 4,000 |
| Improvements | DT | 40 | | 200 | | 0.40 |
| Capital Vehicle Maintenance | PT | 40 | - | 200 | - | 240 |
| Chester Creek Complex Facility Safety, Security and ADA | PR | 400 | - | = | - | 400 |
| Upgrades Chester Creek Flooding: Culvert Acquisition | PME | 200 | _ | _ | _ | 200 |
| Chugiak Pool Improvements and Equipment | PR | 200 | _ | _ | 250 | 250 |
| • | HD | 791 | - | | 250 | 791 |
| Chugiak Senior Center | MO | | E 000 | - | - | |
| Chugiak Senior Center Phase II and III | PME | - 500 | 5,080 | - | - | 5,080 500 |
| Commercial Dr Surface Rehab - 3rd Ave to Mountain View Dr | | 500 | - | - | | |
| Cuddy Family Midtown Park Warming Facility | PR | 250 | - | - | 400 | 250 |
| Database Infrastructure Replacement | IT | - | - | - | 100 | 100 |
| Dave Rose Park - Parking Lot Expansion | PR | 50 | - | - | - | 50 |
| Decontamination and Rehabilitation Vehicle | FD | 350 | - | - | - | 350 |
| Dempsey Anderson Ice Arena Upgrades | MO | - | 680 | - | - | 680 |
| Dena'ina Center | MO | - | 1,125 | - | - | 1,125 |
| Desktop Life Cycle Management | IT | - | - | - | 20 | 20 |
| Deteriorated Properties Remediation | MO | - | 900 | - | | 900 |
| Dog Park(s) Planning and Development | PR | - | - | - | 300 | 300 |
| Downtown Library | LIB | - | 2,300 | - | - | 2,300 |
| E 68th Ave/Greenwood Dr Area Drainage Improvements | PME | 300 | - | - | - | 300 |
| Eagle River/Chugiak Road and Drainage Rehab | PME | - | - | - | 600 | 600 |
| Egan Center Upgrades | MO | = | 225 | = | = | 225 |
| Elderberry Park | PR | 500 | - | - | - | 500 |

2019 Capital Improvement Budget All Projects - Alphabetically

(in thousands)

| Projects | Department | Bonds | State | Federal | Other | Total |
|--|------------|-------|-------|---------|-------|-------|
| Facility Safety Upgrades | PR | 200 | - | - | - | 200 |
| Facility Safety/Code Upgrades | MO | 490 | - | - | - | 490 |
| Fire Air Resources Equipment Replacement | FD | 2,250 | - | _ | 226 | 2,476 |
| Fire Ambulance Replacement | FD | 700 | - | _ | - | 700 |
| Fire Engine Replacement | FD | 800 | - | - | - | 800 |
| Fire Lifepack 12 Cardiac Monitors the Lucas CPR Chest | FD | 280 | _ | _ | _ | 280 |
| Compression Systems Replacement | | | | | | |
| Fleet Maintenance Replacement Purchases | MO | - | - | _ | 2,300 | 2,300 |
| Fleet Maintenance Shop | MO | - | 750 | - | - | 750 |
| Flooding, Glaciation, and Drainage Annual Program | PME | 1,400 | - | _ | _ | 1,400 |
| Four Seasons Mobile Home Park Area Storm Drain | PME | 400 | _ | _ | _ | 400 |
| Improvements | | | | | | |
| Geographic Information Systems (GIS) Image Update | OECD | - | - | _ | 225 | 225 |
| Girdwood Library - Rehabilitation and Upgrades (for 10 Year | LIB | 135 | - | - | - | 135 |
| Anniversary) | | | | | | |
| Girdwood Multipurpose Community Facility | MO | - | 2,856 | _ | - | 2,856 |
| Government Hill Community-wide Park Plan and | PR | 150 | · - | _ | - | 150 |
| Improvements | | | | | | |
| Hamilton Park Trail and Playground Renovation | PR | 200 | - | _ | - | 200 |
| Image Dr/Reflection Dr Area Road Reconstruction | PME | 2,000 | - | _ | - | 2,000 |
| Intersection Resurfacing | PME | 100 | - | - | - | 100 |
| Intersection Safety and Congestion Relief Annual Program | TR | 250 | _ | _ | _ | 250 |
| ITS/Automated Operating Systems | PT | 400 | _ | 2,000 | _ | 2,400 |
| Kwik Log Subdivision Area Surface Rehab | PME | 150 | _ | _,000 | _ | 150 |
| Lois Drive Survey and Design | PME | 500 | _ | _ | _ | 500 |
| Loussac Library - Elevator Modernization | LIB | 950 | _ | _ | _ | 950 |
| Low Impact Development Annual Program | PME | 250 | _ | _ | _ | 250 |
| Major Municipal Facility Fire Alarm System Replacement | MO | 200 | 500 | _ | _ | 500 |
| Phase III | IVIO | | 300 | | | 300 |
| Major Municipal Facility Upgrade Projects | MO | _ | _ | _ | 476 | 476 |
| Major Municipal Facility Upgrade Projects - Deferred | MO | _ | 1,200 | _ | - | 1,200 |
| Mesquite Cir and E 80th Ave Area Lighting Improvements | PME | 500 | 1,200 | _ | _ | 500 |
| Mountain View Library - Safety Rehabilitation and Upgrades | LIB | 75 | _ | _ | _ | 75 |
| (for 10 Year Anniversary) | LID | 70 | | | | 70 |
| Network/Equipment Life Cycle Management | IT | _ | _ | _ | 300 | 300 |
| Northeast Connector Trail | PR | 300 | _ | 1,400 | - | 1,700 |
| Old Seward Hwy Surface Rehab - Tudor Rd to International | PME | 500 | _ | -, 100 | _ | 500 |
| Airport Rd | I IVIL | 000 | | | | 000 |
| PBX Phone System Life Cycle Management | IT | _ | _ | _ | 75 | 75 |
| Pedestrian Safety and Rehab Annual Program | PME | 1,000 | _ | _ | - | 1,000 |
| Performing Arts Center Upgrades | MO | -,000 | 3,700 | _ | _ | 3,700 |
| Pool Filtration System | MO | _ | 2,000 | _ | _ | 2,000 |
| Porcupine Building Roof Replacement | MO | 500 | _,000 | _ | _ | 500 |
| Records Management Storage | IT | - | _ | _ | 225 | 225 |
| Recycled Asphalt Pavement (RAP) and Subbase | PME | 600 | _ | _ | - | 600 |
| Rehabilitation | 1 IVIL | 000 | | | | 000 |
| Reeve Blvd Street Maintenance Facility | MO | _ | 2,300 | _ | _ | 2,300 |
| Reka Dr Southside Separated Pedestrian Facility and Storm | PME | 5,200 | _,000 | _ | _ | 5,200 |
| Drain Replacement - Bragaw St to Pine St | 1 IVIL | 0,200 | | | | 0,200 |
| Replace Glacier City Hall and Little Bears Facilities - Girdwood | MO | _ | 1,500 | _ | _ | 1,500 |
| Road and Storm Drain Improvements Annual Program | PME | 1,000 | -,000 | _ | _ | 1,000 |
| Russian Jack Springs Park Safety and ADA Improvements | PR | 350 | _ | - | _ | 350 |
| SAP Infrastructure Development | IT | - | _ | _ | 350 | 350 |
| School Zone Safety | TR | 500 | _ | _ | - | 500 |
| Security Cameras | PR | - | - | _ | 70 | 70 |
| Security Fencing at Old ANMC Hospital Property | MO | _ | 200 | - - | - | 200 |
| Cooking a Charatino Hoopital Hopoity | | _ | 200 | _ | | 200 |

2019 Capital Improvement Budget All Projects - Alphabetically (in thousands)

| Projects | Department | Bonds | State | Federal | Other | Total |
|---|------------|--------|--------|---------|-------|---------|
| Security Hardware and Software Refresh | IT | - | - | - | 500 | 500 |
| Server and Storage Hardware and Software Life Cycle | IT | - | - | - | 403 | 403 |
| Management | | | | | | |
| Sound Barrier/Retaining Wall Replacement | PME | 250 | - | - | - | 250 |
| Storm Drain Condition Assessment and Rehabilitation | PME | 1,000 | - | - | - | 1,000 |
| Program | | | | | | |
| Sullivan Arena Facility Upgrades | MO | - | 940 | - | - | 940 |
| Support Equipment | PT | 40 | - | 200 | - | 240 |
| Tall Spruce/Whitehall/Crawford/Terry Resurfacing | PME | 300 | - | - | - | 300 |
| Tikishla Park | PR | 400 | - | - | - | 400 |
| Traffic Calming and Safety Improvements | TR | 500 | - | - | - | 500 |
| Transit Facility Rehab/Upgrades | PT | 390 | - | 2,000 | - | 2,390 |
| Transit Fleet Vehicle Replacement | PT | 360 | - | 1,715 | - | 2,075 |
| Tudor Centre Dr/Diplomacy Dr Area Resurfacing | PME | 2,500 | - | - | - | 2,500 |
| Underground Contaminated Site Remediation | MO | - | 1,500 | - | - | 1,500 |
| Ure Park Improvements | PR | 100 | - | - | - | 100 |
| William B Lyons Park Playground Installation | PR | 300 | - | - | - | 300 |
| | Total | 54,999 | 44,701 | 10,145 | 7,194 | 117,039 |

DS - Development Services; FD - Fire; HD - Health; IT - Information Technology; LIB - Library; MO - Maintenance & Operations; OECD - Economic & Community Development; PD - Police; PME - Project Management & Engineering; PR - Parks & Recreation; PT - Public Transportation; TR - Traffic;

2019 - 2024 Capital Improvement Program Department Summary by Year

| Department | | 2019 | 2020 | 2021 | 2022 | 2023 | 2024 | Total |
|-------------------------------------|-------|---------|---------|---------|---------|---------|---------|-----------|
| Economic & Community Development | | 225 | - | - | - | - | - | 225 |
| Fire | | 4,606 | 8,890 | 3,375 | 3,635 | 3,160 | 2,610 | 26,276 |
| Health | | 3,073 | 2,265 | - | - | - | - | 5,338 |
| Information Technology | | 2,137 | 2,128 | 695 | 795 | 695 | 695 | 7,145 |
| Library | | 3,460 | 4,550 | 10,000 | 30,000 | - | - | 48,010 |
| Maintenance & Operations | | 49,517 | 31,075 | 19,587 | 14,727 | 16,366 | 8,758 | 140,030 |
| Parks & Recreation | | 6,470 | 4,850 | 5,100 | 3,650 | 3,300 | 3,600 | 26,970 |
| Police | | 3,500 | 18,100 | 1,000 | - | - | - | 22,600 |
| Project Management & Engineering | | 32,300 | 71,020 | 174,580 | 133,300 | 213,350 | 101,050 | 725,600 |
| Public Transportation | | 10,251 | 4,285 | 2,237 | 1,272 | 1,272 | 1,272 | 20,589 |
| Traffic | | 1,500 | 2,650 | 2,650 | 2,650 | 2,150 | 2,150 | 13,750 |
| | Total | 117,039 | 149,813 | 219,224 | 190,029 | 240,293 | 120,135 | 1,036,533 |

2019 - 2024 Capital Improvement Program Department Summary by Division and Year

| Department | 2019 | 2020 | 2021 | 2022 | 2023 | 2024 | Total |
|--------------------------------------|--------|--------|---------|---------|---------|---------|---------|
| Economic & Community Development | | | | | | | |
| ECD Administration | 225 | = | - | - | - | - | 225 |
| Economic & Community Development | 225 | - | - | - | - | - | 225 |
| Fire | | | | | | | |
| FD Administration | 3,906 | 8,190 | 2,325 | 2,935 | 2,110 | 1,910 | 21,376 |
| FD Emergency Operations | 700 | 700 | 1,050 | 700 | 1,050 | 700 | 4,900 |
| Fire | 4,606 | 8,890 | 3,375 | 3,635 | 3,160 | 2,610 | 26,276 |
| Health | | | | | | | |
| AHD Administration | 60 | 2,265 | _ | _ | _ | _ | 2,325 |
| AHD Human Services | 3,013 | - | - | - | - | - | 3,013 |
| Health | 3,073 | 2,265 | - | - | - | - | 5,338 |
| Information Technology | | | | | | | |
| IT Application Services | 164 | - | - | - | - | - | 164 |
| IT Data Services | 225 | - | - | - | - | - | 225 |
| IT SAP Services | 350 | 1,433 | - | - | - | - | 1,783 |
| IT Security | 500 | 100 | 100 | 100 | 100 | 100 | 1,000 |
| IT Technology Services | 898 | 595 | 595 | 695 | 595 | 595 | 3,973 |
| Information Technology | 2,137 | 2,128 | 695 | 795 | 695 | 695 | 7,145 |
| Library | | | | | | | |
| Library | 3,460 | 4,550 | 10,000 | 30,000 | - | - | 48,010 |
| Library | 3,460 | 4,550 | 10,000 | 30,000 | - | - | 48,010 |
| Maintenance & Operations | | | | | | | |
| MO Maintenance & Operations | 49,517 | 31,075 | 19,587 | 14,727 | 16,366 | 8,758 | 140,030 |
| Maintenance & Operations | 49,517 | 31,075 | 19,587 | 14,727 | 16,366 | 8,758 | 140,030 |
| Parks & Recreation | | | | | | | |
| P&R Anch Administration | 5,350 | 3,750 | 3,950 | 3,250 | 2,800 | 3,100 | 22,200 |
| P&R Eagle River/Chugiak | 1,120 | 1,100 | 1,150 | 400 | 500 | 500 | 4,770 |
| Parks & Recreation | 6,470 | 4,850 | 5,100 | 3,650 | 3,300 | 3,600 | 26,970 |
| Police | | | | | | | |
| PD Admin & Resources | 3,500 | 18,100 | 1,000 | - | - | - | 22,600 |
| Police | 3,500 | 18,100 | 1,000 | - | - | - | 22,600 |
| Project Management & Engineering | | | | | | | |
| PME Project Management & Engineering | 32,300 | 71,020 | 174,580 | 133,300 | 213,350 | 101,050 | 725,600 |
| Project Management & Engineering | 32,300 | 71,020 | 174,580 | 133,300 | 213,350 | 101,050 | 725,600 |
| Public Transportation | | | | | | | |
| PTD Administration | 2,450 | - | - | - | - | - | 2,450 |
| PTD Operations & Maintenance | 7,801 | 4,285 | 2,237 | 1,272 | 1,272 | 1,272 | 18,139 |
| Public Transportation | 10,251 | 4,285 | 2,237 | 1,272 | 1,272 | 1,272 | 20,589 |

2019 - 2024 Capital Improvement Program Department Summary by Division and Year

| Department | | 2019 | 2020 | 2021 | 2022 | 2023 | 2024 | Total |
|------------------------|---------|---------|---------|---------|---------|---------|---------|-----------|
| Traffic | | | | | | | | |
| TR Traffic Engineering | | 1,500 | 2,650 | 2,650 | 2,650 | 2,150 | 2,150 | 13,750 |
| | Traffic | 1,500 | 2,650 | 2,650 | 2,650 | 2,150 | 2,150 | 13,750 |
| | Total _ | 117,039 | 149,813 | 219,224 | 190,029 | 240,293 | 120,135 | 1,036,533 |

2019 - 2024 Capital Improvement Program Department Summary by Funding Source

| Department | | Bonds | State | Federal | Other | Total |
|----------------------------------|-------|---------|---------|---------|--------|-----------|
| Economic & Community Development | | - | - | - | 225 | 225 |
| Fire | | 26,050 | - | - | 226 | 26,276 |
| Health | | 5,278 | - | - | 60 | 5,338 |
| Information Technology | | - | - | - | 7,145 | 7,145 |
| Library | | 8,210 | 4,800 | - | 35,000 | 48,010 |
| Maintenance & Operations | | 14,290 | 89,056 | - | 36,684 | 140,030 |
| Parks & Recreation | | 20,800 | - | 1,400 | 4,770 | 26,970 |
| Police | | 22,600 | - | - | - | 22,600 |
| Project Management & Engineering | | 336,570 | 385,430 | - | 3,600 | 725,600 |
| Public Transportation | | 3,213 | - | 17,376 | - | 20,589 |
| Traffic | | 13,750 | - | - | - | 13,750 |
| | Total | 450,761 | 479,286 | 18,776 | 87,710 | 1,036,533 |

2019 - 2024 Capital Improvement Program Department Summary by Division and Funding Source

| Department | Bonds | State | Federal | Other | Total |
|--------------------------------------|---------|---------|---------|--------|---------|
| Economic & Community Development | | | | | |
| ECD Administration | - | - | - | 225 | 225 |
| Economic & Community Development | - | - | - | 225 | 225 |
| Fire | | | | | |
| FD Administration | 21,150 | - | - | 226 | 21,376 |
| FD Emergency Operations | 4,900 | - | - | - | 4,900 |
| Fire | 26,050 | - | - | 226 | 26,276 |
| Health | | | | | |
| AHD Administration | 2,265 | - | - | 60 | 2,325 |
| AHD Human Services | 3,013 | - | - | - | 3,013 |
| Health - | 5,278 | - | - | 60 | 5,338 |
| Information Technology | | | | | |
| IT Application Services | - | - | - | 164 | 164 |
| IT Data Services | - | - | - | 225 | 225 |
| IT SAP Services | - | - | - | 1,783 | 1,783 |
| IT Security | - | - | - | 1,000 | 1,000 |
| IT Technology Services | - | - | - | 3,973 | 3,973 |
| Information Technology | - | - | - | 7,145 | 7,145 |
| Library | | | | | |
| Library | 8,210 | 4,800 | - | 35,000 | 48,010 |
| Library | 8,210 | 4,800 | - | 35,000 | 48,010 |
| Maintenance & Operations | | | | | |
| MO Maintenance & Operations | 14,290 | 89,056 | - | 36,684 | 140,030 |
| Maintenance & Operations | 14,290 | 89,056 | - | 36,684 | 140,030 |
| Parks & Recreation | | | | | |
| P&R Anch Administration | 20,800 | - | 1,400 | - | 22,200 |
| P&R Eagle River/Chugiak | - | - | - | 4,770 | 4,770 |
| Parks & Recreation | 20,800 | - | 1,400 | 4,770 | 26,970 |
| Police | | | | | |
| PD Admin & Resources | 22,600 | - | - | - | 22,600 |
| Police | 22,600 | - | - | - | 22,600 |
| Project Management & Engineering | | | | | |
| PME Project Management & Engineering | 336,570 | 385,430 | - | 3,600 | 725,600 |
| Project Management & Engineering | 336,570 | 385,430 | - | 3,600 | 725,600 |
| Public Transportation | | | | | |
| PTD Administration | 200 | - | 2,250 | - | 2,450 |
| PTD Operations & Maintenance | 3,013 | - | 15,126 | - | 18,139 |
| Public Transportation | 3,213 | - | 17,376 | - | 20,589 |

2019 - 2024 Capital Improvement Program Department Summary by Division and Funding Source

| Department | | Bonds | State | Federal | Other | Total |
|------------------------|---------|---------|---------|---------|----------|-----------|
| Traffic | | | | | | |
| TR Traffic Engineering | | 13,750 | - | - | - | 13,750 |
| | Traffic | 13,750 | - | - | - | 13,750 |
| | Total | 450,761 | 479,286 | 18,776 | 87,710 1 | 1,036,533 |

| Projects | 2019 | 2020 | 2021 | 2022 | 2023 | 2024 | Total |
|--|-------|-------|--------|-------|-------|--------|--------|
| Fire | | | | | | | |
| FD Administration | | | | | | | |
| Decontamination and Rehabilitation Vehicle | 350 | _ | _ | _ | _ | _ | 350 |
| Fire Air Resources Equipment Replacement | 2,250 | _ | _ | _ | _ | _ | 2,250 |
| Fire Engine Replacement | 800 | 2,500 | 1,600 | 800 | 800 | 1,600 | 8,100 |
| Fire Ladder Truck Replacement | - | 1,400 | , - | 1,400 | - | , - | 2,800 |
| Fire Lifepack 12 Cardiac Monitors the Lucas CPR Chest Compression Systems Replacement | 280 | 290 | 300 | 310 | 310 | 310 | 1,800 |
| Fire Water Tender Replacement | - | - | 425 | 425 | - | - | 850 |
| HAZMAT Response Vehicle | - | - | - | - | 1,000 | - | 1,000 |
| Shop Expansion | - | 4,000 | - | - | - | - | 4,000 |
| FD Emergency Operations | | | | | | | |
| Fire Ambulance Replacement | 700 | 700 | 1,050 | 700 | 1,050 | 700 | 4,900 |
| Fire | 4,380 | 8,890 | 3,375 | 3,635 | 3,160 | 2,610 | 26,050 |
| Health | | | | | | | |
| AHD Administration | | | | | | | |
| Public Health Facility Replacement FF&E AHD Human Services | - | 2,265 | - | - | - | - | 2,265 |
| Anchorage Senior Center | 2,222 | _ | _ | _ | _ | _ | 2,222 |
| Chugiak Senior Center | 791 | - | _ | _ | - | _ | 791 |
| Health | 3,013 | 2,265 | - | - | - | - | 5,278 |
| Library | | | | | | | |
| Library | | | | | | | |
| Library Girdwood Library - Rehabilitation and Upgrades (for 10 | 135 | - | - | - | - | - | 135 |
| Year Anniversary) Loussac Library - Elevator Modernization | 950 | _ | _ | _ | _ | _ | 950 |
| Loussac Library Phase Two | - | _ | 5,000 | _ | _ | _ | 5,000 |
| Mountain View Library - Safety Rehabilitation and Upgrades (for 10 Year Anniversary) | 75 | 1,000 | - | - | - | - | 1,075 |
| Muldoon Library Tenant Improvement at New Location | _ | 800 | _ | _ | _ | _ | 800 |
| South Anchorage - Library Materials Dispenser | - | 250 | - | - | - | - | 250 |
| Library | 1,160 | 2,050 | 5,000 | - | - | - | 8,210 |
| Maintenance & Operations | | | | | | | |
| MO Maintenance & Operations | | | | | | | |
| Anchorage Area-Wide Radio Network Infrastructure | 2,950 | - | - | - | - | - | 2,950 |
| Upgrade Anchorage Memorial Cemetery | 350 | _ | _ | _ | _ | | 350 |
| Facility Safety/Code Upgrades | 490 | 2,000 | 2,000 | 2,000 | 2,000 | 2,000 | 10,490 |
| Porcupine Building Roof Replacement | 500 | - | - | - | - | - | 500 |
| Maintenance & Operations | 4,290 | 2,000 | 2,000 | 2,000 | 2,000 | 2,000 | 14,290 |
| Parks & Recreation | | | | | | | |
| | | | | | | | |
| P&R Anch Administration Athletic Field Safety Improvements | _ | _ | _ | 150 | 150 | 150 | 450 |
| Campbell Creek Trail Rehabilitation and Way Finding | 750 | 750 | 750 | 130 | 130 | 130 | 2,250 |
| Centennial Camper Park | - | 250 | 500 | - | - | _ | 750 |
| Chanshtnu Muldoon Park, Phase III | - | 500 | 250 | 250 | - | - | 1,000 |
| Chester Creek Complex Facility Safety, Security and ADA Upgrades | 400 | - | 500 | 750 | 750 | 500 | 2,900 |
| Cuddy Family Midtown Park Warming Facility | 250 | - | - | - | - | - | 250 |
| Dave Rose Park - Parking Lot Expansion | 50 | - | - | - | - | - | 50 |
| Davis Park Upgrades | - | - | 350 | - | - | - | 350 |

| Projects | 2019 | 2020 | 2021 | 2022 | 2023 | 2024 | Total |
|---|-------|--------|-------|-------|-------|-------|--------|
| Elderberry Park | 500 | 250 | _ | _ | _ | _ | 750 |
| Facility Safety Upgrades | 200 | 100 | 100 | _ | _ | _ | 400 |
| Far North Bicentennial Park Trail Safety Upgrades | | - | 250 | _ | _ | 500 | 750 |
| Government Hill Community-wide Park Plan and | 150 | 100 | 150 | - | - | 300 | 700 |
| Improvements | | | | | | | |
| Hamilton Park Trail and Playground Renovation | 200 | - | - | - | - | - | 200 |
| Multi-Use Trails Bridge Upgrades | - | - | - | 250 | 250 | 500 | 1,000 |
| Northeast Connector Trail | 300 | - | - | - | - | - | 300 |
| Parking Lot Upgrades | - | - | - | - | 250 | 250 | 500 |
| Playground Development - All-Inclusive | - | - | - | 600 | 900 | 900 | 2,400 |
| Russian Jack Springs Park Safety and ADA Improvements | 350 | 500 | 500 | 500 | 500 | - | 2,350 |
| South Anchorage Sports Park, Phase III, Construction of Bike Park | - | - | 500 | - | - | - | 500 |
| Spenard Recreation Center Improvements | _ | _ | _ | 750 | _ | _ | 750 |
| Storck Park Winter Use Trail Improvements | _ | _ | 100 | - | _ | _ | 100 |
| Taku Park Improvements | _ | 500 | - | _ | _ | _ | 500 |
| Tikishla Park | 400 | 350 | _ | - | - | _ | 750 |
| University Lake Park | _ | 250 | _ | _ | _ | _ | 250 |
| Ure Park Improvements | 100 | 200 | _ | - | - | _ | 300 |
| William B Lyons Park Playground Installation | 300 | | _ | - | - | _ | 300 |
| Parks & Recreation | 3,950 | 3,750 | 3,950 | 3,250 | 2,800 | 3,100 | 20,800 |
| Tarks a recreation | 3,330 | 3,730 | 3,330 | 3,230 | 2,000 | 3,100 | 20,000 |
| Police | | | | | | | |
| PD Admin & Resources | | | | | | | |
| APD Alternate Dispatch Relocation to APD Training Center | - | - | 1,000 | - | - | - | 1,000 |
| APD Headquarters Evidence/Crime Lab Remodel | 3,500 | _ | _ | _ | _ | _ | 3,500 |
| APD Headquarters Expansion - Phase III - Facility Improvement Project | - | 12,500 | - | - | - | - | 12,500 |
| Southcentral Law Enforcement Tactical Range Academic Facility | - | 5,600 | - | - | - | - | 5,600 |
| Police | 3,500 | 18,100 | 1,000 | - | - | - | 22,600 |
| Project Management & Engineering | | | | | | | |
| PME Project Management & Engineering | | | | | | | |
| 120th Ave Upgrade - Johns Rd to Old Seward Hwy | 1,000 | _ | 8,000 | _ | _ | _ | 9,000 |
| 15th Ave Surface Rehab - Minnesota Dr to Gambell St | 500 | _ | 3,200 | _ | _ | _ | 3,700 |
| 2nd Ave/Nelchina St Area Storm Drain Improvements | - | 2,600 | 5,200 | _ | _ | _ | 2,600 |
| Phase II | | 2,000 | | | | | 2,000 |
| 36th Ave Resurfacing - Old Seward Hwy to Lake Otis Pkwy | - | 3,500 | - | - | 4,000 | - | 7,500 |
| 42nd Ave Upgrade - Lake Otis Pkwy to Florina St | _ | 2,000 | _ | 9,500 | _ | _ | 11,500 |
| 46th Ave Upgrade - Folker St to MOA Elmore Campus | _ | _,000 | _ | - | 2,000 | _ | 2,000 |
| 48th Ave/Cordova St Reconstruction Old Seward Hwy to International Airport Rd | - | 1,500 | - | - | 8,000 | - | 9,500 |
| 4th Ave and Reeve Blvd Area Drainage Improvements | _ | 400 | _ | - | _ | _ | 400 |
| 4th Ave Signals and Lighting Upgrade - A St to E St | 3,000 | 2,000 | _ | _ | _ | _ | 5,000 |
| 64th Ave and Meadow St Area Drainage Improvements | - | 3,000 | _ | _ | _ | _ | 3,000 |
| 88th Ave Surface Rehab - Abbott Rd to Lake Otis Pkwy | _ | 500 | 1,000 | - | - | _ | 1,500 |
| Academy Dr/Vanguard Dr Area Traffic Circulation Improvements - Brayton Dr to Abbott Rd | 3,000 | 3,000 | 6,550 | - | - | - | 12,550 |
| ADA Improvements | 500 | 500 | 500 | 500 | 500 | 500 | 3,000 |
| Alaska Railroad Crossing Rehabs | 500 | 500 | 500 | 500 | 500 | 500 | 3,000 |
| ARDSA Alley Paving | 300 | 1,000 | 1,000 | 1,000 | 1,000 | 1,000 | 5,300 |
| ARDSA Street Light Improvements | 250 | 500 | 500 | 500 | 500 | 500 | 2,750 |
| Barnan Subd Area Drainage Improvements | - | 500 | 1,500 | - | - | - | 2,000 |

| ojects | 2019 | 2020 | 2021 | 2022 | 2023 | 2024 | Total |
|--|-------|----------------|-------|-------|----------------|-------|----------------|
| Boundary Ave Surface Rehab - Oklahoma St to Muldoon Rd | - | - | 500 | 1,500 | - | - | 2,000 |
| Campbell Woods Subd Area Road and Drainage Improvements | 4,000 | 4,800 | - | 5,700 | - | - | 14,500 |
| Caravelle Dr Surface Rehab - Raspberry Rd to Jewel Lake Rd | - | - | 500 | - | 2,000 | - | 2,500 |
| Chester Creek Flooding - Lagoon to A St | _ | 2,100 | _ | _ | _ | _ | 2,100 |
| Chester Creek Flooding: Culvert Acquisition | 200 | · - | - | - | - | - | 200 |
| Chugach Way Upgrade - Spenard Rd to Arctic Blvd | - | - | - | - | 750 | 1,500 | 2,250 |
| Columbine St Area Drainage Improvements | _ | _ | _ | 1,000 | _ | 5,000 | 6,000 |
| Commercial Dr Surface Rehab - 3rd Ave to Mountain View Dr | 500 | 3,000 | - | - | - | - | 3,500 |
| Country Woods Subdivision Area Road Reconstruction | _ | _ | 750 | 2,250 | 6,000 | 6,000 | 15,000 |
| Dowling and Sunchase Bus Turnout/Stop | _ | 200 | _ | · - | · - | · - | 200 |
| Downtown Lighting and Signals Upgrades | - | - | 2,000 | 2,000 | 2,000 | 2,000 | 8,000 |
| Duben Ave Upgrade - Muldoon Rd to Bolin St | _ | 1,000 | · - | 8,200 | · - | · - | 9,200 |
| E 20th Ave Pedestrian Improvements - Tikishla Park to Bragraw St | - | 3,250 | - | - | - | - | 3,250 |
| E 68th Ave/Greenwood Dr Area Drainage Improvements | 300 | - | - | - | - | - | 300 |
| Fish Creek Improvements Phase V - Cook Inlet to Lake Otis Pkwy | - | 500 | - | - | - | - | 500 |
| Flooding, Glaciation, and Drainage Annual Program | 1,400 | 2,000 | 2,000 | 2,000 | 2,000 | 2,000 | 11,400 |
| Four Seasons Mobile Home Park Area Storm Drain mprovements | 400 | 1,600 | - | - | - | - | 2,000 |
| Geneva Woods South Subd Area Drainage Improvements | - | 400 | 1,600 | - | - | - | 2,000 |
| mage Dr/Reflection Dr Area Road Reconstruction | 2,000 | 7,500 | - | - | - | - | 9,500 |
| ntersection Resurfacing | 100 | 150 | 150 | 150 | 150 | 150 | 850 |
| Juneau St/Karluk St Area Storm Drain Improvements - 16th Ave to 20th Ave | - | 1,300 | - | - | - | - | 1,300 |
| Klatt Rd Surface Rehab Phase II - Puma St to Spyglass Cir | - | - | 200 | 1,800 | - | - | 2,000 |
| Kwik Log Subdivision Area Surface Rehab | 150 | - | - | - | - | - | 150 |
| Lake Otis Pkwy Surface Rehab - Abbott Rd to Huffman Rd | - | 1,000 | 4,000 | 4,000 | - | - | 9,000 |
| Lakehurst Dr Area Drainage Improvements Phase IV | - | 200 | - | = | - | - | 200 |
| _akeridge Subd Area Drainage Improvements | - | 400 | 1,600 | - | - | - | 2,000 |
| ois Drive Survey and Design | 500 | - | - | - | - | - | 500 |
| Low Impact Development Annual Program | 250 | 250 | 250 | 250 | 250 | 250 | 1,500 |
| Lower Ship Creek Trail Connections | - | - | 1,000 | - | - | - | 1,000 |
| M St Improvements - 4th Ave to 5th Ave | - | 2,000 | - | - | - | - | 2,000 |
| Mesquite Cir and E 80th Ave Area Lighting | 500 | - | - | - | - | - | 500 |
| Improvements Midtown Corridor Improvements, Denali St Area - | - | - | 3,000 | 2,000 | 9,000 | 9,000 | 23,000 |
| Fireweed to Tudor Rd Mountain View Dr/Bragaw St Surface Rehab - Taylor St | - | 1,300 | - | - | - | - | 1,300 |
| o McCarrey St | | 400 | | | | | 400 |
| Nichols St Area Drainage Northern Lights Blvd Eastbound Capacity | - | 100 | - | - | - | 1,000 | 100 1,000 |
| Improvements - Lake Otis Pkwy to Bragaw St Ocean Dock Rd Upgrade - Port Entrance to Whitney Rd | - | 750 | 1,250 | - | 3,000 | - | 5,000 |
| Old Seward Hwy Surface Rehab - Tudor Rd to International Airport Rd | 500 | 2,000 | - | - | - | - | 2,500 |
| Pedestrian Safety and Rehab Annual Program Pleasant Valley Subdivision Area Road and Drainage | 1,000 | 1,000 3,000 | 1,000 | 1,000 | 1,000 5,000 | 1,000 | 6,000 8,000 |
| Rehab | - | 3,000 | - | - | 5,000 | - | 0,000 |

| Projects | 2019 | 2020 | 2021 | 2022 | 2023 | 2024 | Total |
|---|--------|---------|--------|--------|------------|--------|---------|
| Potter Valley Rd Surface Rehab - Old Seward Hwy to Greece Dr | - | - | 300 | - | 3,000 | - | 3,300 |
| Providence Dr Surface Rehab - Lake Otis Pkwy to Elmore Rd | - | 500 | 2,100 | - | - | - | 2,600 |
| Quinhagak St Upgrade - E Dowling Rd to Askeland Dr | _ | - | _ | _ | 1,500 | 4,000 | 5,500 |
| Railroad Overpass Rehabilitation at W Northern Lights Blvd and E 76th Ave | - | 870 | - | = | · <u>-</u> | - | 870 |
| Recycled Asphalt Pavement (RAP) and Subbase Rehabilitation | 600 | 1,000 | 1,000 | 1,000 | 1,000 | 1,000 | 5,600 |
| Reka Dr Southside Separated Pedestrian Facility and Storm Drain Replacement - Bragaw St to Pine St | 5,200 | - | - | - | - | - | 5,200 |
| Road and Storm Drain Improvements Annual Program | 1,000 | 2,000 | 2,000 | 2,000 | 2,000 | 2,000 | 11,000 |
| Silver Spruce Dr Area Drainage | - | 50 | - | - | - | - | 50 |
| Sound Barrier/Retaining Wall Replacement | 250 | 250 | 250 | 250 | 250 | 250 | 1,500 |
| Sperstad Subdivision Area Road Reconstruction | - | 750 | - | 3,500 | - | - | 4,250 |
| Spinnaker Dr Area Storm Drain Improvements | - | - | - | 1,100 | - | - | 1,100 |
| Spruce St Upgrade/Extension - Dowling Rd to 68th Ave | 4 000 | 4 000 | 5,000 | 4,900 | 4 000 | 4 000 | 9,900 |
| Storm Drain Condition Assessment and Rehabilitation Program | 1,000 | 1,000 | 1,000 | 1,000 | 1,000 | 1,000 | 6,000 |
| Tall Spruce/Whitehall/Crawford/Terry Resurfacing | 300 | - | - | - | - | - | 300 |
| Tudor Centre Dr/Diplomacy Dr Area Resurfacing | 2,500 | - | - | - | - | - 000 | 2,500 |
| Turnagain St Upgrade - Northern Lights Blvd to 35th Ave | - | - | 4 000 | 4 000 | - | 2,000 | 2,000 |
| W 32nd and E 33rd Ave Upgrades - Arctic Blvd to Old Seward Hwy | - | 2,000 | 4,000 | 4,000 | 4,000 | - | 14,000 |
| Waldron/Alpenhorn Surface Rehab - Brayton Dr to Lake Otis Pkwy | - | 400 | 1,600 | - | - | - | 2,000 |
| Whitney Dr Upgrade - North C St to Post Rd | - | - | - | 750 | 2,250 | 9,000 | 12,000 |
| Zodiac Manor Subd Area Surface Rehab Phase 1 | - | 300 | - | - | - | - | 300 |
| Project Management & Engineering | 31,700 | 70,420 | 59,800 | 62,350 | 62,650 | 49,650 | 336,570 |
| Public Transportation | | | | | | | |
| PTD Administration | | | | | | | |
| C St and 7th Ave Bus Stop Improvement | 200 | - | - | - | - | - | 200 |
| PTD Operations & Maintenance | | | | | | | |
| Bus Stop Improvements | 76 | 98 | 42 | 92 | 92 | 92 | 492 |
| Capital Vehicle Maintenance | 40 | - | - | - | - | - | 40 |
| ITS/Automated Operating Systems | 400 | 340 | 44 | 40 | 40 | 40 | 904 |
| Support Equipment | 40 | 40 | 40 | 40 | 40 | 40 | 240 |
| Transit Facility Rehab/Upgrades | 390 | 200 | - | - | - | - | 590 |
| Transit Fleet Vehicle Replacement | 360 | 20 | 247 | 40 | 40 | 40 | 747 |
| Public Transportation | 1,506 | 698 | 373 | 212 | 212 | 212 | 3,213 |
| Traffic | | | | | | | |
| TR Traffic Engineering | | | | | | | |
| Anchorage Signal System, Signage, and Safety | 250 | 650 | 650 | 650 | 650 | 650 | 3,500 |
| Improvements | | | | | | | • |
| Intersection Safety and Congestion Relief Annual Program | 250 | 500 | 500 | 500 | 500 | 500 | 2,750 |
| School Zone Safety | 500 | 500 | 500 | 500 | 4 000 | 4 000 | 2,000 |
| Traffic Calming and Safety Improvements | 500 | 1,000 | 1,000 | 1,000 | 1,000 | 1,000 | 5,500 |
| Traffic - | 1,500 | 2,650 | 2,650 | 2,650 | 2,150 | 2,150 | 13,750 |
| Total | 54,999 | 110,823 | 78,148 | 74,097 | 72,972 | 59,722 | 450,761 |

| Projects | 2019 | 2020 | 2021 | 2022 | 2023 | 2024 | Total |
|--|--------|--------|-------|-------|-------|--------|--------|
| Library | | | | | | | |
| Library | | | | | | | |
| Downtown Library | 2,300 | - | - | - | - | - | 2,300 |
| Loussac Library Phase Two | - | 1,000 | - | - | - | - | 1,000 |
| Mountain View Library - Safety Rehabilitation and Upgrades (for 10 Year Anniversary) | - | 1,500 | - | - | - | - | 1,500 |
| Library | 2,300 | 2,500 | - | - | - | - | 4,800 |
| Maintenance & Operations | | | | | | | |
| MO Maintenance & Operations | | | | | | | |
| AFD Vehicle Maintenance Facility Upgrades | 500 | - | - | - | - | - | 500 |
| Anchorage Golf Course | 6,250 | 500 | 625 | 1,500 | 2,500 | - | 11,375 |
| Anchorage Historical Properties Renovations | 2,920 | - | - | - | - | - | 2,920 |
| Anchorage Senior Center Renovations | 3,680 | - | - | - | - | - | 3,680 |
| Anchorage Senior Center Sky Light Replacement | 250 | - | _ | _ | _ | - | 250 |
| APDES Stormwater Maintenance Equipment | 2,600 | - | _ | _ | _ | - | 2,600 |
| Ben Boeke Ice Arena Upgrades | 745 | 225 | 1,070 | 100 | 275 | - | 2,415 |
| CBERRRSA Snow Storage Site Development | _ | - | 1,000 | _ | 3,000 | - | 4,000 |
| Chugiak Senior Center Phase II and III | 5,080 | - | - | - | - | - | 5,080 |
| Dempsey Anderson Ice Arena Upgrades | 680 | 275 | 225 | 175 | 250 | - | 1,605 |
| Dena'ina Center | 1,125 | 1,000 | 275 | 250 | 200 | - | 2,850 |
| Deteriorated Properties Remediation | 900 | · - | - | - | _ | - | 900 |
| Egan Center Upgrades | 225 | - | 75 | 200 | 650 | - | 1,150 |
| Fleet Maintenance Shop | 750 | - | - | - | _ | - | 750 |
| Girdwood Multipurpose Community Facility | 2,856 | 17,500 | - | - | _ | - | 20,356 |
| Major Municipal Facility Fire Alarm System Replacement Phase III | 500 | - | - | - | - | - | 500 |
| Major Municipal Facility Upgrade Projects - Deferred | 1,200 | 1,415 | 1,350 | 1,200 | 450 | 1,200 | 6,815 |
| Performing Arts Center Upgrades | 3,700 | 1,875 | 1,900 | 2,000 | 1,850 | - | 11,325 |
| Pool Filtration System | 2,000 | - | - | - | - | - | 2,000 |
| Reeve Blvd Street Maintenance Facility | 2,300 | - | - | - | - | - | 2,300 |
| Replace Glacier City Hall and Little Bears Facilities - Girdwood | 1,500 | - | - | - | - | - | 1,500 |
| Security Fencing at Old ANMC Hospital Property | 200 | - | - | - | - | - | 200 |
| Sullivan Arena Facility Upgrades | 940 | 425 | 765 | 80 | 275 | - | 2,485 |
| Underground Contaminated Site Remediation | 1,500 | - | - | - | - | - | 1,500 |
| Maintenance & Operations | 42,401 | 23,215 | 7,285 | 5,505 | 9,450 | 1,200 | 89,056 |
| Project Management & Engineering | | | | | | | |
| PME Project Management & Engineering | | | | | | | |
| 11th Ave/12th Ave Area Road Reconstruction - East of Valley St | - | - | - | 3,900 | - | - | 3,900 |
| 15th Ave at Sitka St Pedestrian Crossing Improvements | - | - | 250 | - | - | - | 250 |
| 64th Ave Upgrade - Brayton Dr to Quinhagak St | - | - | 6,000 | - | - | - | 6,000 |
| 68th Ave Reconstruction - Brayton Dr to Lake Otis Pkwy | - | - | - | 3,000 | 1 000 | 10,000 | 13,000 |
| 7th Ave Surface Rehabilitation - L St to A St (not including G St to E St) | - | - | - | - | 1,000 | - | 1,000 |

| Projects | 2019 | 2020 | 2021 | 2022 | 2023 | 2024 | Total |
|--|----------|------|--------------|-------|----------------|-------|----------------|
| 88th Ave Upgrade - Jewel Lake Park to Jewel Lake | - | - | - | 1,000 | - | 4,000 | 5,000 |
| Rd 8th Ave at A St and C St Pedestrian Safety | - | _ | 250 | - | - | _ | 250 |
| Airport Heights Elementary School Walkway Connector - Condos to 16th Ave | - | - | 100 | - | - | - | 100 |
| Anchorage Safe Routes to Schools | - | - | 2,000 | 2,000 | 2,000 | 2,000 | 8,000 |
| Arlberg Ave Upgrade - Garmisch Rd to Aspen Mountain Rd | - | - | 1,000 | - | 2,000 | - | 3,000 |
| Birchtree/Elmore LRSA Road and Drainage | - | - | | 750 | | - | 750 |
| Boniface Pkwy Pedestrian Improvements - 22nd Ave to Debarr Rd Brooks Rd/Chugiak Rd/Cross Rd Upgrade | - | - | 700 1,500 | - | 2,700 4,000 | - | 3,400 5,500 |
| Canyon Rd Improvements - Upper DeArmoun Rd to | - | - | 2,000 | 3,000 | 7,500 | - | 12,500 |
| Chugach State Park CBERRSA Residential Pavement Rehabilitation | <u>-</u> | - | 3,000 | 3,000 | 3,000 | 3,000 | 12,000 |
| Chester Creek Cleanup | _ | _ | 500 | - | - | - | 500 |
| Chester Creek Sports Complex | _ | _ | 11,500 | _ | _ | _ | 11,500 |
| Chugach State Park Access Improvements | _ | _ | 500 | 500 | 500 | 500 | 2,000 |
| Chugiak - Eagle River Areawide Aquifer Study | _ | _ | 500 | _ | _ | _ | 500 |
| Chugiak - Eagle River Areawide Drainage Plan | - | - | 500 | - | - | - | 500 |
| Citation Rd Upgrade - Eagle River Lp Rd to Eagle River Ln | - | - | 2,000 | - | 6,000 | - | 8,000 |
| Cordova St ADA Improvements - 3rd Ave to 16th Ave | - | - | 1,000 | - | - | - | 1,000 |
| Cordova St Lighting Improvements - 3rd Ave to 16th Ave | - | - | - | - | 1,000 | - | 1,000 |
| Cordova St Trail Connections to Ship Creek and Chester Creek | - | - | - | 500 | - | 1,000 | 1,500 |
| Dale St Pedestrian Improvements - 40th Ave to Tudor Rd | - | - | 900 | - | - | - | 900 |
| Eagle River Ln Upgrade - Eagle River Rd to Ptarmigan Blvd | - | - | 1,000 | - | 3,400 | - | 4,400 |
| Eagle River Traffic Mitigation Phase I - Business Blvd to Eagle River Rd | - | - | 1,000 | - | 25,000 | - | 26,000 |
| Eagle River/Chugiak Road and Drainage Rehab | - | - | 1,400 | 1,400 | 1,400 | 1,400 | 5,600 |
| Eagle St Surface Rehab - 3rd Ave to 6th Ave | - | - | - | - | 1,000 | - | 1,000 |
| East Northern Lights Blvd Pedestrian Overpass ADA Improvements at Rogers Park Elementary Elmrich Subdivision Area Drainage | - | - | 100 | - | - | 5,100 | 5,100 |
| Fairview Area Alley Paving | _ | _ | 2,000 | _ | _ | _ | 2,000 |
| Fairview Area Lighting Upgrades | _ | _ | 1,000 | _ | _ | _ | 1,000 |
| Fireweed Ln at Arctic Blvd Pedestrian Safety | _ | _ | 200 | - | 500 | _ | 700 |
| Gilmore and Prosperity Estates Subd Area Road Resurfacing | - | - | 2,000 | - | - | - | 2,000 |
| Girdwood Airport Access Road Reconstruction | - | - | 1,200 | - | 2,400 | - | 3,600 |
| Girdwood Comprehensive Road and Drainage Study | - | - | 280 | - | - | - | 280 |
| Girdwood RSA Road and Drainage System Rehabilitation | - | - | 2,500 | - | - | - | 2,500 |
| Golden View Dr Safety Upgrades - Rabbit Creek Rd to Romania Dr | - | - | 16,000 | - | 11,000 | - | 27,000 |
| House District 27 Residential Pavement Rehabilitation | - | - | 1,500 | 1,500 | 1,500 | 1,500 | 6,000 |

| Projects | 2019 | 2020 | 2021 | 2022 | 2023 | 2024 | Total |
|--|------|------|-------|-------|--------|-------|--------|
| House District 28 Residential Pavement Rehabilitation | - | - | 1,500 | 1,500 | 1,500 | 1,500 | 6,000 |
| Lake Otis Pkwy Pedestrian Overpass ADA Improvements at Lake Otis Elementary | - | - | - | 4,900 | - | - | 4,900 |
| Laviento Dr Extension/Reconstruction - King St to 87th Ave | - | - | 2,000 | - | - | - | 2,000 |
| Little Campbell Creek Basin Improvements | - | - | 1,000 | 1,000 | 1,000 | 1,000 | 4,000 |
| Lois Dr Upgrade - Northern Lights Blvd to W 36th Ave | - | - | 3,000 | - | 6,000 | - | 9,000 |
| Lower Ship Creek Trail Connections | - | - | - | - | 13,000 | - | 13,000 |
| Maplewood St Trail Connection - Sitka St to Bannister Dr | - | - | 500 | - | 1,000 | - | 1,500 |
| Mary and Ellen Ave Area Storm Drainage | - | - | 1,000 | - | 2,000 | - | 3,000 |
| Mountain Air Dr/Hillside Dr Extension | - | - | 2,000 | 7,000 | - | - | 9,000 |
| Mountain View Area Traffic and Pedestrian Safety | - | - | 500 | - | - | - | 500 |
| Mountain View Dr Pedestrian Lighting Improvements Phase II - Lane St to Boniface Pkwy | - | - | 500 | - | 2,000 | - | 2,500 |
| North Fairview Bike and Pedestrian Safety Improvements | - | - | 500 | - | 3,500 | - | 4,000 |
| Northwood Dr Extension - Dimond Blvd to Strawberry Rd | - | - | 3,000 | - | 14,000 | - | 17,000 |
| Nunaka Valley Area Lighting Improvements | - | - | 800 | 800 | 800 | 800 | 3,200 |
| Oberg Rd Safety Trail - Deer Park Dr to Homestead Rd | - | - | 500 | - | - | - | 500 |
| Old Seward Hwy/Huffman Rd Area Local Road Rehab | - | - | 1,000 | - | - | - | 1,000 |
| Old Seward Hwy/Int'l Airport Rd Area Storm Reconstruction | - | - | 500 | - | 3,000 | - | 3,500 |
| Opal Dr Road and Drainage Rehab | - | - | - | 1,000 | - | - | 1,000 |
| Pedestrian Safety and Rehab Annual Program | - | - | 1,000 | 1,000 | 1,000 | 1,000 | 4,000 |
| Peters Creek Starner Bridge Replacement | - | - | 4,000 | - | - | - | 4,000 |
| Porcupine Trail Rd at Rabbit Creek Bridge Replacement | - | - | 300 | - | - | - | 300 |
| Queensgate Subdivision Area Road Reconstruction | - | - | - | 9,000 | - | - | 9,000 |
| Regal Mountain Dr Area Reconstruction | - | - | 4,000 | - | - | - | 4,000 |
| Rogers Park Elementary School Overpass Replacement | - | - | - | 5,100 | - | - | 5,100 |
| Senate District H Residential Pavement Rehabilitation | - | - | 3,000 | 3,000 | 3,000 | 3,000 | 12,000 |
| Senate District I Residential Pavement Rehabilitation | - | - | 3,000 | 3,000 | 3,000 | 3,000 | 12,000 |
| Senate District J Residential Pavement Rehabilitation | - | - | 3,000 | 3,000 | 3,000 | 3,000 | 12,000 |
| Senate District K Residential Pavement Rehabilitation | - | - | 3,000 | 3,000 | 3,000 | 3,000 | 12,000 |
| Senate District L Residential Pavement Rehabilitation | - | - | 3,000 | 3,000 | 3,000 | 3,000 | 12,000 |
| Senate District M Residential Pavement Rehabilitation | - | - | 3,000 | 3,000 | 3,000 | 3,000 | 12,000 |
| Small Boat Harbor Access Rd Upgrade - Ship Creek to Small Boat Harbor | - | - | 1,000 | - | - | - | 1,000 |
| South Addition Sidewalk Rehab | - | - | 500 | - | - | - | 500 |
| Spenard Area Railroad Crossing Pedestrian Safety Improvements | - | - | 100 | - | - | - | 100 |
| Stairway Replacement - Saturday Market to ARR Depot | - | - | 350 | - | - | - | 350 |

| Projects | 2019 | 2020 | 2021 | 2022 | 2023 | 2024 | Total |
|--|--------|--------|---------|--------|---------|--------|---------|
| Voyles Blvd Safety Trail - South Peters Creek Exit to Homestead Rd | - | - | 500 | - | - | - | 500 |
| W 13th Ave Retaining Wall Replacement at R St | - | - | 50 | 250 | - | - | 300 |
| W Dimond Blvd Upgrade Phase II - Jodhpur Rd to Westpark Dr | - | - | 1,500 | - | 7,000 | - | 8,500 |
| Wentworth St Surface Rehab - Northwestern Ave to South End | - | - | - | 250 | - | - | 250 |
| Wright St at E Tudor Rd Pedestrian Safety | - | - | 200 | - | 400 | - | 600 |
| Project Management & Engineering | - | - | 114,180 | 70,350 | 150,100 | 50,800 | 385,430 |
| Total | 44,701 | 25,715 | 121,465 | 75,855 | 159,550 | 52,000 | 479,286 |

| Projects | 2019 | 2020 | 2021 | 2022 | 2023 | 2024 | Total |
|---------------------------------------|--------|-------|-------|-------|-------|-------|--------|
| Parks & Recreation | | | | | | | |
| P&R Anch Administration | | | | | | | |
| Northeast Connector Trail | 1,400 | - | - | - | - | - | 1,400 |
| Parks & Recreation | 1,400 | - | - | - | - | - | 1,400 |
| Public Transportation | | | | | | | |
| PTD Administration | | | | | | | |
| Bus Storage Roof Repair | 1,250 | - | - | - | - | - | 1,250 |
| C St and 7th Ave Bus Stop Improvement | 1,000 | - | - | - | - | - | 1,000 |
| PTD Operations & Maintenance | | | | | | | |
| Bus Stop Improvements | 380 | 487 | 210 | 460 | 460 | 460 | 2,457 |
| Capital Vehicle Maintenance | 200 | - | - | - | - | - | 200 |
| ITS/Automated Operating Systems | 2,000 | 1,700 | 222 | 200 | 200 | 200 | 4,522 |
| Support Equipment | 200 | 200 | 200 | 200 | 200 | 200 | 1,200 |
| Transit Facility Rehab/Upgrades | 2,000 | 1,000 | - | - | - | - | 3,000 |
| Transit Fleet Vehicle Replacement | 1,715 | 200 | 1,232 | 200 | 200 | 200 | 3,747 |
| Public Transportation | 8,745 | 3,587 | 1,864 | 1,060 | 1,060 | 1,060 | 17,376 |
| Total | 10,145 | 3,587 | 1,864 | 1,060 | 1,060 | 1,060 | 18,776 |

| Projects | 2019 | 2020 | 2021 | 2022 | 2023 | 2024 | Total |
|---|-----------|-------|--------|-----------|-------|-------|------------|
| Economic & Community Development | | | | | | | |
| ECD Administration | | | | | | | |
| Geographic Information Systems (GIS) Image Update | 225 | - | - | - | - | - | 225 |
| Economic & Community Development | 225 | - | - | - | - | - | 225 |
| Fire | | | | | | | |
| FD Administration | | | | | | | |
| Fire Air Resources Equipment Replacement | 226 | _ | _ | _ | _ | _ | 226 |
| Fire | 226 | - | - | - | - | - | 226 |
| Health | | | | | | | |
| | | | | | | | |
| AHD Administration Animal Care and Control Facility Kennel Flooring Replacement | 60 | - | - | - | - | - | 60 |
| Health | 60 | - | - | - | - | - | 60 |
| Information Technology | | | | | | | |
| Information Technology | | | | | | | |
| IT Application Services Application Services Hardware and Software | 67 | | | | | | 67 |
| ASM and AFM Security Modules for F-5 | 97 | _ | - | _ | - | _ | 97 |
| IT Data Services | 31 | | | | | | 31 |
| Records Management Storage | 225 | _ | _ | _ | _ | _ | 225 |
| IT SAP Services | | | | | | | |
| SAP Governance, Risk, and Compliance | - | 523 | _ | - | - | _ | 523 |
| SAP Infrastructure Development | 350 | - | - | - | - | - | 350 |
| SAP Test Data Migration Server | - | 910 | - | - | - | - | 910 |
| IT Security | | | | | | | |
| Enterprise SIEM Event Logging and Correlation | - | 50 | 50 | 50 | 50 | 50 | 250 |
| Security Hardware and Software Refresh | 500 | 50 | 50 | 50 | 50 | 50 | 750 |
| IT Technology Services | 400 | | | 400 | | | 000 |
| Database Infrastructure Replacement Desktop Life Cycle Management | 100 20 | 20 | 20 | 100 20 | 20 | 20 | 200 120 |
| Network/Equipment Life Cycle Management | 300 | 300 | 300 | 300 | 300 | 300 | 1,800 |
| PBX Phone System Life Cycle Management | 75 | 75 | 75 | 75 | 75 | 75 | 450 |
| Server and Storage Hardware and Software Life Cycle Management | 403 | 200 | 200 | 200 | 200 | 200 | 1,403 |
| Information Technology | 2,137 | 2,128 | 695 | 795 | 695 | 695 | 7,145 |
| Library | | | | | | | |
| Library | | | | | | | |
| Loussac Library Phase Two | - | - | 5,000 | 30,000 | - | - | 35,000 |
| Library | - | - | 5,000 | 30,000 | - | - | 35,000 |
| Maintenance & Operations | | | | | | | |
| MO Maintenance & Operations | | | | | | | |
| 1% for Art Conservation | 50 | | _ | _ | _ | _ | 50 |
| Fleet Maintenance Replacement Purchases | 2,300 | 5,384 | 9,826 | 6,746 | 4,440 | 5,082 | 33,778 |
| Major Municipal Facility Upgrade Projects | 476 | 476 | 476 | 476 | 476 | 476 | 2,856 |
| Maintenance & Operations | 2,826 | 5,860 | 10,302 | 7,222 | 4,916 | 5,558 | 36,684 |
| Parks & Recreation | | | | | | | |
| | | | | | | | |
| P&R Eagle River/Chugiak Beach Lake Lodge and Cabin Improvements | 100 | _ | _ | _ | _ | _ | 100 |
| Beach Lake Park NW ¼ Section 25 | - | 400 | 400 | - | _ | - | 800 |
| | | | | | | | |

| Projects | 2019 | 2020 | 2021 | 2022 | 2023 | 2024 | Total |
|--|-------|-------|--------|--------|-------|-------|--------|
| Beach Lake Road Improvements | 400 | - | - | - | - | - | 400 |
| Chugiak Pool Improvements and Equipment | 250 | - | - | - | - | - | 250 |
| Dog Park(s) Planning and Development | 300 | - | - | - | - | - | 300 |
| Loretta French Park - Parking lot | - | - | - | 50 | - | - | 50 |
| Maintenance Equipment | - | 200 | - | - | - | - | 200 |
| Maintenance Shop - Fish Hatchery Road - Acquisition | - | 500 | 250 | 250 | - | - | 1,000 |
| McDonald Center - Driveway Rehabilitation | - | - | - | - | - | 250 | 250 |
| Mirror Lake - Parking Lot Rehabilitation and Striping | - | - | - | - | 500 | - | 500 |
| Oberg Soccer Fields - Parking Rehabilitation and Safety/Security Lighting | - | - | 500 | - | - | - | 500 |
| Peters Creek/Marianna Koehler - Parking rehabilitation | = | - | - | _ | - | 250 | 250 |
| Security Cameras | 70 | - | - | _ | - | - | 70 |
| Town Square Park - Pathway and Parking Rehabilitation | - | - | - | 100 | - | - | 100 |
| Parks & Recreation | 1,120 | 1,100 | 1,150 | 400 | 500 | 500 | 4,770 |
| Project Management & Engineering | | | | | | | |
| PME Project Management & Engineering | | | | | | | |
| Eagle River/Chugiak Road and Drainage Rehab | 600 | 600 | 600 | 600 | 600 | 600 | 3,600 |
| Project Management & Engineering | 600 | 600 | 600 | 600 | 600 | 600 | 3,600 |
| Total | 7,194 | 9,688 | 17,747 | 39,017 | 6,711 | 7,353 | 87,710 |

| Project | Department |
|--|------------|
| 1% for Art Conservation | MO |
| 11th Ave/12th Ave Area Road Reconstruction - East of Valley St | PME |
| 120th Ave Upgrade - Johns Rd to Old Seward Hwy | PME |
| 15th Ave at Sitka St Pedestrian Crossing Improvements | PME |
| 15th Ave Surface Rehab - Minnesota Dr to Gambell St | PME |
| 2nd Ave/Nelchina St Area Storm Drain Improvements Phase II | PME |
| 36th Ave Resurfacing - Old Seward Hwy to Lake Otis Pkwy | PME |
| 42nd Ave Upgrade - Lake Otis Pkwy to Florina St | PME |
| 46th Ave Upgrade - Folker St to MOA Elmore Campus | PME |
| 48th Ave/Cordova St Reconstruction Old Seward Hwy to International Airport Rd | PME |
| 4th Ave and Reeve Blvd Area Drainage Improvements | PME |
| 4th Ave Signals and Lighting Upgrade - A St to E St | PME |
| 64th Ave and Meadow St Area Drainage Improvements | PME |
| 64th Ave Upgrade - Brayton Dr to Quinhagak St | PME |
| 68th Ave Reconstruction - Brayton Dr to Lake Otis Pkwy | PME |
| 7th Ave Surface Rehabilitation - L St to A St (not including G St to E St) | PME |
| 88th Ave Surface Rehab - Abbott Rd to Lake Otis Pkwy | PME |
| 88th Ave Upgrade - Jewel Lake Park to Jewel Lake Rd | PME |
| 8th Ave at A St and C St Pedestrian Safety | PME |
| Academy Dr/Vanguard Dr Area Traffic Circulation Improvements - Brayton Dr to Abbott Rd | PME |
| ADA Improvements | PME |
| AFD Vehicle Maintenance Facility Upgrades | MO |
| Airport Heights Elementary School Walkway Connector - Condos to 16th Ave | PME |
| Alaska Railroad Crossing Rehabs | PME |
| Anchorage Area-Wide Radio Network Infrastructure Upgrade | MO |
| Anchorage Golf Course | MO |
| Anchorage Historical Properties Renovations | MO |
| Anchorage Memorial Cemetery | MO |
| Anchorage Safe Routes to Schools | PME |
| Anchorage Senior Center | HD |
| Anchorage Senior Center Renovations | MO |
| Anchorage Senior Center Sky Light Replacement | MO |
| Anchorage Signal System, Signage, and Safety Improvements | TR |
| Animal Care and Control Facility Kennel Flooring Replacement | HD |
| APD Alternate Dispatch Relocation to APD Training Center | PD |
| APD Headquarters Evidence/Crime Lab Remodel | PD |
| APD Headquarters Expansion - Phase III - Facility Improvement Project | PD |
| APDES Stormwater Maintenance Equipment | MO |
| Application Services Hardware and Software | IT |
| ARDSA Alley Paving | PME |

| Project | Department |
|--|------------|
| ARDSA Street Light Improvements | PME |
| Arlberg Ave Upgrade - Garmisch Rd to Aspen Mountain Rd | PME |
| ASM and AFM Security Modules for F-5 | IT |
| Athletic Field Safety Improvements | PR |
| Barnan Subd Area Drainage Improvements | PME |
| Beach Lake Lodge and Cabin Improvements | PR |
| Beach Lake Park NW 1/4 Section 25 | PR |
| Beach Lake Road Improvements | PR |
| Ben Boeke Ice Arena Upgrades | MO |
| Birchtree/Elmore LRSA Road and Drainage | PME |
| Boniface Pkwy Pedestrian Improvements - 22nd Ave to Debarr Rd | PME |
| Boundary Ave Surface Rehab - Oklahoma St to Muldoon Rd | PME |
| Brooks Rd/Chugiak Rd/Cross Rd Upgrade | PME |
| Bus Stop Improvements | PT |
| Bus Storage Roof Repair | PT |
| C St and 7th Ave Bus Stop Improvement | PT |
| Campbell Creek Trail Rehabilitation and Way Finding | PR |
| Campbell Woods Subd Area Road and Drainage Improvements | PME |
| Canyon Rd Improvements - Upper DeArmoun Rd to Chugach State Park | PME |
| Capital Vehicle Maintenance | PT |
| Caravelle Dr Surface Rehab - Raspberry Rd to Jewel Lake Rd | PME |
| CBERRRSA Residential Pavement Rehabilitation | PME |
| CBERRRSA Snow Storage Site Development | MO |
| Centennial Camper Park | PR |
| Chanshtnu Muldoon Park, Phase III | PR |
| Chester Creek Cleanup | PME |
| Chester Creek Complex Facility Safety, Security and ADA Upgrades | PR |
| Chester Creek Flooding - Lagoon to A St | PME |
| Chester Creek Flooding: Culvert Acquisition | PME |
| Chester Creek Sports Complex | PME |
| Chugach State Park Access Improvements | PME |
| Chugach Way Upgrade - Spenard Rd to Arctic Blvd | PME |
| Chugiak - Eagle River Areawide Aquifer Study | PME |
| Chugiak - Eagle River Areawide Drainage Plan | PME |
| Chugiak Pool Improvements and Equipment | PR |
| Chugiak Senior Center | HD |
| Chugiak Senior Center Phase II and III | MO |
| Citation Rd Upgrade - Eagle River Lp Rd to Eagle River Ln | PME |
| Columbine St Area Drainage Improvements | PME |
| Commercial Dr Surface Rehab - 3rd Ave to Mountain View Dr | PME |
| | |

| Project | Department |
|--|------------|
| Cordova St ADA Improvements - 3rd Ave to 16th Ave | PME |
| Cordova St Lighting Improvements - 3rd Ave to 16th Ave | PME |
| Cordova St Trail Connections to Ship Creek and Chester Creek | PME |
| Country Woods Subdivision Area Road Reconstruction | PME |
| Cuddy Family Midtown Park Warming Facility | PR |
| Dale St Pedestrian Improvements - 40th Ave to Tudor Rd | PME |
| Database Infrastructure Replacement | IT |
| Dave Rose Park - Parking Lot Expansion | PR |
| Davis Park Upgrades | PR |
| Decontamination and Rehabilitation Vehicle | FD |
| Dempsey Anderson Ice Arena Upgrades | MO |
| Dena'ina Center | MO |
| Desktop Life Cycle Management | IT |
| Deteriorated Properties Remediation | MO |
| Dog Park(s) Planning and Development | PR |
| Dowling and Sunchase Bus Turnout/Stop | PME |
| Downtown Library | LIB |
| Downtown Lighting and Signals Upgrades | PME |
| Duben Ave Upgrade - Muldoon Rd to Bolin St | PME |
| E 20th Ave Pedestrian Improvements - Tikishla Park to Bragraw St | PME |
| E 68th Ave/Greenwood Dr Area Drainage Improvements | PME |
| Eagle River Ln Upgrade - Eagle River Rd to Ptarmigan Blvd | PME |
| Eagle River Traffic Mitigation Phase I - Business Blvd to Eagle River Rd | PME |
| Eagle River/Chugiak Road and Drainage Rehab | PME |
| Eagle St Surface Rehab - 3rd Ave to 6th Ave | PME |
| East Northern Lights Blvd Pedestrian Overpass ADA Improvements at Rogers Park Elementary | PME |
| Egan Center Upgrades | MO |
| Elderberry Park | PR |
| Elmrich Subdivision Area Drainage | PME |
| Enterprise SIEM Event Logging and Correlation | IT |
| Facility Safety Upgrades | PR |
| Facility Safety/Code Upgrades | MO |
| Fairview Area Alley Paving | PME |
| Fairview Area Lighting Upgrades | PME |
| Far North Bicentennial Park Trail Safety Upgrades | PR |
| Fire Air Resources Equipment Replacement | FD |
| Fire Ambulance Replacement | FD |
| Fire Engine Replacement | FD |
| Fire Ladder Truck Replacement | FD |
| Fire Lifepack 12 Cardiac Monitors the Lucas CPR Chest Compression Systems Replacement | FD |

| Fire Water Tender Replacement Fireweed Ln at Arctic Blvd Pedestrian Safety Fireweed Ln at Arctic Blvd Pedestrian Safety Fish Creek Improvements Phase V - Cook Inlet to Lake Otis Pkwy PME Fish Creek Improvements Phase V - Cook Inlet to Lake Otis Pkwy PME Fished Maintenance Replacement Purchases MO Filed Maintenance Shop MO Filooding, Glaciation, and Drainage Annual Program PME Geneva Woods South Subd Area Storm Drain Improvements PME Geneva Woods South Subd Area Drainage Improvements PME Geneva Woods South Subd Area Drainage Improvements PME Geographic Information Systems (GIS) Image Update Girdwood Airport Access Road Reconstruction PME Girdwood Airport Access Road Reconstruction PME Girdwood Library - Rehabilitation and Upgrades (for 10 Year Anniversary) LIB Girdwood Library - Rehabilitation and Upgrades (for 10 Year Anniversary) LIB Girdwood Multipurpose Community Facility MO Girdwood RSA Road and Drainage System Rehabilitation PME Golden View Dr Safety Upgrades - Rabbit Creek Rd to Romania Dr PME Government Hill Community-wide Park Plan and Improvements PR HAZMAT Response Vehicle House District 27 Residential Pavement Rehabilitation PME Induse District 27 Residential Pavement Rehabilitation PME Induse District 28 Residential Pavement Rehabilitation PME Intersection Resurfacing Intersection Safety and Congestion Relief Annual Program TR TrS/Automated Operating Systems Juneau St/Karluk St Area Storm Drain Improvements - 16th Ave to 20th Ave PME Klatt Rd Surface Rehab Phase II - Puma St to Spyglass Cir PME Klatt Rd Surface Rehab Phase II - Puma St to Spyglass Cir PME Lake Otis Pkwy Pedestrian Overpass ADA Improvements at Lake Otis Elementary PME Lake Otis Pkwy Pedestrian Overpass ADA Improvements at Lake Otis Elementary PME Lake Otis Pkwy Surface Rehab - Abbott Rd to Huffman Rd PME Lakerides Subd Area Drainage Improvements Laviento Dr Extension/Reconstruction - King St to 87t | Project | Department |
|--|---|------------|
| Fish Creek Improvements Phase V - Cook Inlet to Lake Otis Pkwy Fleet Maintenance Replacement Purchases MO Fleet Maintenance Shop MO Fleet Maintenance Shop MO Flooding, Glaciation, and Drainage Annual Program PME Four Seasons Mobile Home Park Area Storm Drain Improvements PME Geneva Woods South Subd Area Drainage Improvements PME Geographic Information Systems (GIS) Image Update Girdwood Airport Access Road Reconstruction PME Girdwood Comprehensive Road and Drainage Study PME Girdwood Library - Rehabilitation and Upgrades (for 10 Year Anniversary) LIB Girdwood Multipurpose Community Facility MO Girdwood Multipurpose Community Facility MO Girdwood RSA Road and Drainage System Rehabilitation PME Government Hill Community-wide Park Plan and Improvements PR Hamilton Park Trail and Playground Renovation PR HAZMAT Response Vehicle House District 27 Residential Pavement Rehabilitation PME House District 28 Residential Pavement Rehabilitation PME Intersection Resurfacing PME Intersection Resurfacing PME Intersection Safety and Congestion Relief Annual Program TR ITS/Automated Operating Systems PT Juneau St/Karluk St Area Storm Drain Improvements - 16th Ave to 20th Ave PME Klatt Rd Surface Rehab Phase II - Puma St to Spyglass Cir PME Klatt Rd Surface Rehab Phase II - Puma St to Spyglass Cir PME Lake Otis Pkwy Pedestrian Overpass ADA Improvements at Lake Otis Elementary PME Lake Otis Pkwy Pedestrian Overpass ADA Improvements at Lake Otis Elementary PME Lake Otis Pkwy Surface Rehab - Abbott Rd to Huffman Rd PME Lakehurst Dr Area Drainage Improvements PME Lakehurst Dr Area Drainage Improvements PME Lakeridge Subd Area Drainage Improvements PME Lakeridge Subd Area Drainage Improvements PME Lakeridge Subd Area Drainage Improvements PME Little Campbell Creek Basin Improvements PME Little Campbell Creek Basin Improvements PME Lois Drive Survey and Design Loussac Library - Elevator | Fire Water Tender Replacement | FD |
| Fleet Maintenance Replacement Purchases MO Fleet Maintenance Shop MO Flooding, Glaciation, and Drainage Annual Program Four Seasons Mobile Home Park Area Storm Drain Improvements PME Geneva Woods South Subd Area Drainage Improvements PME Geographic Information Systems (GIS) Image Update Geographic Information Systems (GIS) Image Update Geographic Information Systems (GIS) Image Update Girdwood Airport Access Road Reconstruction Girdwood Airport Access Road Reconstruction Girdwood Comprehensive Road and Drainage Study PME Girdwood Comprehensive Road and Drainage Study Girdwood Multipurpose Community Facility Girdwood Multipurpose Community Facility Girdwood RSA Road and Drainage System Rehabilitation Gloden View Dr Safety Upgrades - Rabbit Creek Rd to Romania Dr Government Hill Community-wide Park Plan and Improvements PR Hamilton Park Trail and Playground Renovation HAZMAT Response Vehicle House District 27 Residential Pavement Rehabilitation PME House District 27 Residential Pavement Rehabilitation PME Intersection Resurfacing Intersection Resurfacing Intersection Resurfacing Intersection Safety and Congestion Relief Annual Program IT'S/Automated Operating Systems PT Juneau St/Karluk St Area Storm Drain Improvements - 16th Ave to 20th Ave PME Klatt Rd Surface Rehab Phase II - Puma St to Spyglass Cir Kwik Log Subdivision Area Surface Rehab Lake Oits Pkwy Pedestrian Overpass ADA Improvements at Lake Otis Elementary PME Lake Otis Pkwy Surface Rehab - Abbott Rd to Huffman Rd Lake Otis Pkwy Surface Rehab - Abbott Rd to Huffman Rd Lake Otis Pkwy Surface Rehab - Abbott Rd to Huffman Rd Lake Otis Pkwy Surface Rehab - Abbott Rd to Huffman Rd Lake Otis Pkwy Surface Rehab - Abbott Rd to Huffman Rd Lake Otis Pkwy Surface Rehab - Abbott Rd to Huffman Rd Lake Otis Pkwy Surface Rehab - Abbott Rd to Huffman Rd Lake Otis Pkwy Surface Rehab - Abbott Rd to Huffman Rd Lake Otis Pkwy Pedestrian Overpass ADA Improvements at Lake Otis Elementary PME Lakeridge Subd Area Drainage Improvements L | Fireweed Ln at Arctic Blvd Pedestrian Safety | PME |
| Fleet Maintenance Shop Flooding, Glaciation, and Drainage Annual Program Four Seasons Mobile Home Park Area Storm Drain Improvements PME Geneva Woods South Subd Area Drainage Improvements PME Geographic Information Systems (GIS) Image Update Geographic Information Systems (GIS) Image Update Geographic Information Systems (GIS) Image Update Girdwood Airport Access Road Reconstruction PME Girdwood Airport Access Road Reconstruction PME Girdwood Library - Rehabilitation and Upgrades (for 10 Year Anniversary) LIB Girdwood Multipurpose Community Facility MO Girdwood RSA Road and Drainage System Rehabilitation PME Golden View Dr Safety Upgrades - Rabbit Creek Rd to Romania Dr PME Golden View Dr Satety Upgrades - Rabbit Creek Rd to Romania Dr PME Government Hill Community-wide Park Plan and Improvements PR Hamilton Park Trail and Playground Renovation PR HAZMAT Response Vehicle FD House District 27 Residential Pavement Rehabilitation PME House District 28 Residential Pavement Rehabilitation PME Intersection Resurfacing PME Intersection Resurfacing PME Intersection Resurfacing PME Intersection Resurfacing PME Intersection Safety and Congestion Relief Annual Program TR ITS/Automated Operating Systems PT Juneau St/Karluk St Area Storm Drain Improvements - 16th Ave to 20th Ave PME Kwik Log Subdivision Area Surface Rehab Lake Otis Pkwy Pedestrian Overpass ADA Improvements at Lake Otis Elementary PME Lake Otis Pkwy Surface Rehab - Abbott Rd to Hulfman Rd Lakehurst Dr Area Drainage Improvements Lakeridge Subd Area Drainage Improvements Laviento Dr Extension/Reconstruction - King St to 87th Ave Little Campbell Creek Basin Improvements Lois Dr Upgrade - Northern Lights Blvd to W 36th Ave DME Lois Dr Upgrade - Northern Lights Blvd to W 36th Ave DME Lois Drupsade - Northern Lights Blvd to W 36th Ave DME Lois Drupsade - Northern Lights Blvd to W 36th Ave | Fish Creek Improvements Phase V - Cook Inlet to Lake Otis Pkwy | PME |
| Flooding, Glaciation, and Drainage Annual Program Four Seasons Mobile Home Park Area Storm Drain Improvements PME Geneva Woods South Subd Area Drainage Improvements PME Geographic Information Systems (GIS) Image Update OECD Gilmore and Prosperity Estates Subd Area Road Resurfacing PME Girdwood Airport Access Road Reconstruction PME Girdwood Comprehensive Road and Drainage Study PME Girdwood Library - Rehabilitation and Upgrades (for 10 Year Anniversary) LIB Girdwood Multipurpose Community Facility MO Girdwood RSA Road and Drainage System Rehabilitation PME Golden View Dr Safety Upgrades - Rabbit Creek Rd to Romania Dr PME Golden View Dr Safety Upgrades - Rabbit Creek Rd to Romania Dr PME Government Hill Community-wide Park Plan and Improvements PR Hamilton Park Trail and Playground Renovation PME House District 27 Residential Pavement Rehabilitation PME House District 28 Residential Pavement Rehabilitation PME Intersection Resurfacing PME Intersection Resurfacing PME Intersection Safety and Congestion Relief Annual Program TR ITS/Automated Operating Systems PT Juneau St/Karluk St Area Storm Drain Improvements - 16th Ave to 20th Ave RME Klatt RG Surfacik St Area Storm Drain Improvements at Lake Otis Elementary PME Lake Otis Pkwy Pedestrian Overpass ADA Improvements at Lake Otis Elementary PME Lake Otis Pkwy Surface Rehab - Abbott Rd to Huffman Rd Lakeriust Dr Area Drainage Improvements Phase IV Lakeriust Dr Area Drainage Improvements PME Lakeridge Subd Area Drainage Improvements Laviento Dr Extension/Reconstruction - King St to 87th Ave Little Campbell Creek Basin Improvements Laviento Dr Extension/Reconstruction - King St to 87th Ave Lois Dr Upgrade - Northern Lights Blvd to W 36th Ave Lois Dr Upgrade - Northern Lights Blvd to W 36th Ave Lois Dr Upgrade - Northern Lights Blvd to W 36th Ave Lois Dr Upgrade - Northern Lights Blvd to W 36th Ave Lois Dr Upgrade - Northern Lights Blvd to W 36th Ave Lois Drive Survey and Design Loussac Library - Elevator Modernization LIB | Fleet Maintenance Replacement Purchases | MO |
| Four Seasons Mobile Home Park Area Storm Drain Improvements PME Geneva Woods South Subd Area Drainage Improvements PME Geographic Information Systems (GIS) Image Update OECD Gilmore and Prosperity Estates Subd Area Road Resurfacing PME Girdwood Airport Access Road Reconstruction PME Girdwood Library - Rehabilitation and Upgrades (for 10 Year Anniversary) LIB Girdwood Library - Rehabilitation and Upgrades (for 10 Year Anniversary) LIB Girdwood Multipurpose Community Facility MO Girdwood Multipurpose Community Facility MO Girdwood RSA Road and Drainage System Rehabilitation PME Gooden View Dr Safety Upgrades - Rabbit Creek Rd to Romania Dr PME Government Hill Community-wide Park Plan and Improvements PR Hamilton Park Trail and Playground Renovation PR HAZMAT Response Vehicle FD House District 27 Residential Pavement Rehabilitation PME Image DirReflection Dr Area Road Reconstruction PME Intersection Resurfacing PME Intersection Resurfacing PME Intersection Safety and Congestion Relief Annual Program TR ITS/Automated Operating Systems PT Juneau St/Karluk St Area Storm Drain Improvements - 16th Ave to 20th Ave PME Klatt Rd Surface Rehab Phase II - Puma St to Spyglass Cir PME Kwik Log Subdivision Area Surface Rehab Lake Otis Pkwy Pedestrian Overpass ADA Improvements at Lake Otis Elementary PME Lake Otis Pkwy Surface Rehab - Abbott Rd to Huffman Rd Lake Otis Pkwy Surface Rehab - Abbott Rd to Huffman Rd Lakehurst Dr Area Drainage Improvements Phase IV Lakehurst Dr Area Drainage Improvements Phase IV Lakehurst Dr Extension/Reconstruction - King St to 87th Ave Little Campbell Creek Basin Improvements Lois Dr Upgrade - Northern Lights Bivd to W 36th Ave Lois Dr Upgrade - Northern Lights Bivd to W 36th Ave Lois Drive Survey and Design Loretta French Park - Parking lot Loussac Library - Elevator Modernization LIB Loussac Library Phase Two | Fleet Maintenance Shop | MO |
| Geneva Woods South Subd Area Drainage Improvements Geographic Information Systems (GIS) Image Update Geographic Information Systems (GIS) Image Update Girdwood Airport Access Road Reconstruction PME Girdwood Comprehensive Road and Drainage Study PME Girdwood Library - Rehabilitation and Upgrades (for 10 Year Anniversary) LIB Girdwood Multipurpose Community Facility MO Girdwood RSA Road and Drainage System Rehabilitation PME Golden View Dr Safety Upgrades - Rabbit Creek Rd to Romania Dr PME Government Hill Community-wide Park Plan and Improvements PR HAZMAT Response Vehicle House District 27 Residential Pavement Rehabilitation PME House District 27 Residential Pavement Rehabilitation PME Intersection Resurfacing Intersection Resurfacing Intersection Resurfacing PT Juneau St/Karluk St Area Storm Drain Improvements - 16th Ave to 20th Ave RITS/Automated Operating Systems PT Juneau St/Karluk St Area Storm Drain Improvements at Lake Otis Elementary PME Rlatt Rd Surface Rehab Phase II - Puma St to Spyglass Cir Kwik Log Subdivision Area Surface Rehab Lake Otis Pkwy Surface Rehab - Abbott Rd to Huffman Rd Lake Otis Pkwy Surface Rehab - Abbott Rd to Huffman Rd Lake Otis Pkwy Surface Rehab - Abbott Rd to Huffman Rd Lakehurst Dr Area Drainage Improvements PME Lakeridge Subd Area Drainage Improvements | Flooding, Glaciation, and Drainage Annual Program | PME |
| Geographic Information Systems (GIS) Image Update Gildmore and Prosperity Estates Subd Area Road Resurfacing Girdwood Airport Access Road Reconstruction PME Girdwood Airport Access Road Reconstruction PME Girdwood Library - Rehabilitation and Upgrades (for 10 Year Anniversary) LIB Girdwood Library - Rehabilitation and Upgrades (for 10 Year Anniversary) LIB Girdwood RSA Road and Drainage System Rehabilitation PME Golden View Dr Safety Upgrades - Rabbit Creek Rd to Romania Dr PME Government Hill Community-wide Park Plan and Improvements PR Hamilton Park Trail and Playground Renovation PRE HAZMAT Response Vehicle House District 27 Residential Pavement Rehabilitation PME House District 28 Residential Pavement Rehabilitation PME Intersection Resurfacing Intersection Resurfacing Intersection Resurfacing Intersection Resurfacing Intersection Safety and Congestion Relief Annual Program ITS/Automated Operating Systems PT Juneau St/Karlluk St Area Storm Drain Improvements - 16th Ave to 20th Ave PME Klatt Rd Surface Rehab Phase II - Puma St to Spyglass Cir Kwik Log Subdivision Area Surface Rehab Lake Otis Pkwy Pedestrian Overpass ADA Improvements at Lake Otis Elementary Lake Otis Pkwy Surface Rehab - Abbott Rd to Huffman Rd Lake Otis Pkwy Surface Rehab - Abbott Rd to Huffman Rd LakeOtis Pkwy Surface Rehab - Abbott Rd to Huffman Rd LakeOtis Pkwy Surface Rehab - Abbott Rd to Huffman Rd LakeOtis Pkwy Surface Rehab - Abbott Rd to Huffman Rd LakeOtis Pkwy Surface Rehab - Abbott Rd to Huffman Rd LakeOtis Pkwy Surface Rehab - Abbott Rd to Huffman Rd LakeOtis Pkwy Surface Rehab - Abbott Rd to Huffman Rd LakeOtis Pkwy Surface Rehab - Abbott Rd to Huffman Rd LakeOtis Pkwy Surface Rehab - Abbott Rd to Huffman Rd LakeOtis Pkwy Surface Rehab - Abbott Rd to Huffman Rd LakeOtis Pkwy Surface Rehab - Abbott Rd to Huffman Rd LakeOtis Pkwy Surface Rehab - Abbott Rd to Huffman Rd LakeOtis Pkwy Surface Rehab - Abbott Rd to Huffman Rd LakeOtis Pkwy Surface Rehab - Abbott Rd to Huffman Rd LakeOtis Pkwy Surface Rehab - Abbott Rd to Huffman Rd La | Four Seasons Mobile Home Park Area Storm Drain Improvements | PME |
| Gilmore and Prosperity Estates Subd Area Road Resurfacing PME Girdwood Airport Access Road Reconstruction PME Girdwood Comprehensive Road and Drainage Study PME Girdwood Library - Rehabilitation and Upgrades (for 10 Year Anniversary) LIB Girdwood Multipurpose Community Facility Girdwood RSA Road and Drainage System Rehabilitation PME Golden View Dr Safety Upgrades - Rabbit Creek Rd to Romania Dr PME Government Hill Community-wide Park Plan and Improvements PR Hamilton Park Trail and Playground Renovation PR HAZMAT Response Vehicle FD House District 27 Residential Pavement Rehabilitation PME Image Dir/Reflection Dr Area Road Reconstruction PME Intersection Resurfacing PME Intersection Safety and Congestion Relief Annual Program TR ITS/Automated Operating Systems PT Juneau St/Karluk St Area Storm Drain Improvements - 16th Ave to 20th Ave PME Klatt Rd Surface Rehab Phase II - Puma St to Spyglass Cir PME Lake Otis Pkwy Pedestrian Overpass ADA Improvements at Lake Otis Elementary PME Lake Otis Pkwy Surface Rehab - Abbott Rd to Huffman Rd Lake Otis Pkwy Surface Rehab - Abbott Rd to Huffman Rd Lakeinst Dr Area Drainage Improvements Phase IV Lakeinge Subd Area Drainage Improvements Lakeinge Subd Area Drainage Impro | Geneva Woods South Subd Area Drainage Improvements | PME |
| Girdwood Airport Access Road Reconstruction Girdwood Comprehensive Road and Drainage Study PME Girdwood Library - Rehabilitation and Upgrades (for 10 Year Anniversary) LIB Girdwood Multipurpose Community Facility MO Girdwood RSA Road and Drainage System Rehabilitation Golden View Dr Safety Upgrades - Rabbit Creek Rd to Romania Dr PME Government Hill Community-wide Park Plan and Improvements PR Hamilton Park Trail and Playground Renovation PR HAZMAT Response Vehicle House District 27 Residential Pavement Rehabilitation PME House District 28 Residential Pavement Rehabilitation PME Intersection Resurfacing Intersection Safety and Congestion Relief Annual Program ITS/Automated Operating Systems PT Juneau St/Karluk St Area Storm Drain Improvements - 16th Ave to 20th Ave Klatt Rd Surface Rehab Phase II - Puma St to Spyglass Cir Kwik Log Subdivision Area Surface Rehab Lake Otis Pkwy Pedestrian Overpass ADA Improvements at Lake Otis Elementary Lake Otis Pkwy Surface Rehab - Abbott Rd to Huffman Rd Lake Otis Pkwy Surface Rehab - Abbott Rd to Huffman Rd Lakeinst Dr Area Drainage Improvements Lakeinst Dr Area Drainage Improvements PME Lakeinto Dr Extension/Reconstruction - King St to 87th Ave PME Laite Campbell Creek Basin Improvements Lois Dr Upgrade - Northern Lights Blvd to W 36th Ave Lois Drive Survey and Design Loretta French Park - Parking lot Loussac Library Phase Two LiB Loussac Library Phase Two | Geographic Information Systems (GIS) Image Update | OECD |
| Girdwood Comprehensive Road and Drainage Study Girdwood Library - Rehabilitation and Upgrades (for 10 Year Anniversary) LIB Girdwood Multipurpose Community Facility MO Girdwood RSA Road and Drainage System Rehabilitation PME Golden View Dr Safety Upgrades - Rabbit Creek Rd to Romania Dr PME Government Hill Community-wide Park Plan and Improvements PR Hamilton Park Trail and Playground Renovation PR HAZMAT Response Vehicle House District 27 Residential Pavement Rehabilitation PME Image Dr/Reflection Dr Area Road Reconstruction PME Intersection Resurfacing Intersection Safety and Congestion Relief Annual Program TR ITS/Automated Operating Systems Juneau St/Karluk St Area Storm Drain Improvements - 16th Ave to 20th Ave Riatt Rd Surface Rehab Phase II - Puma St to Spyglass Cir Kwik Log Subdivision Area Surface Rehab Lake Otis Pkwy Pedestrian Overpass ADA Improvements at Lake Otis Elementary PME Lake Otis Pkwy Surface Rehab - Abbott Rd to Huffman Rd PME Lakenist Dr Area Drainage Improvements PME Lakenito Dr Extension/Reconstruction - King St to 87th Ave PME Laviento Dr Extension/Reconstruction - King St to 87th Ave Lois Dr Upgrade - Northern Lights Blvd to W 36th Ave Lois Dr Upgrade - Northern Lights Blvd to W 36th Ave Lois Dr Upgrade - Northern Lights Blvd to W 36th Ave Lois Drive Survey and Design Loresta Clibrary Phase Two | Gilmore and Prosperity Estates Subd Area Road Resurfacing | PME |
| Girdwood Library - Rehabilitation and Upgrades (for 10 Year Anniversary) Girdwood Multipurpose Community Facility MO Girdwood RSA Road and Drainage System Rehabilitation PME Golden View Dr Safety Upgrades - Rabbit Creek Rd to Romania Dr Government Hill Community-wide Park Plan and Improvements PR Hamilton Park Trail and Playground Renovation PR HAZMAT Response Vehicle House District 27 Residential Pavement Rehabilitation PME House District 28 Residential Pavement Rehabilitation PME Image Dr/Reflection Dr Area Road Reconstruction PME Intersection Resurfacing Intersection Safety and Congestion Relief Annual Program TR ITS/Automated Operating Systems Juneau St/Karluk St Area Storm Drain Improvements - 16th Ave to 20th Ave Klatt Rd Surface Rehab Phase II - Puma St to Spyglass Cir Kwik Log Subdivision Area Surface Rehab Lake Otis Pkwy Pedestrian Overpass ADA Improvements at Lake Otis Elementary PME Lake Otis Pkwy Surface Rehab - Abbott Rd to Huffman Rd PME Lakehurst Dr Area Drainage Improvements PME Lakeindige Subd Area Drainage Improvements PME Laviento Dr Extension/Reconstruction - King St to 87th Ave Little Campbell Creek Basin Improvements DME Lois Dr Upgrade - Northern Lights Blvd to W 36th Ave Lois Dr Upgrade - Northern Lights Blvd to W 36th Ave Lois Drive Survey and Design Loresta French Park - Parking lot PR Loussac Library Phase Two | Girdwood Airport Access Road Reconstruction | PME |
| Girdwood Multipurpose Community Facility Girdwood RSA Road and Drainage System Rehabilitation PME Golden View Dr Safety Upgrades - Rabbit Creek Rd to Romania Dr PME Government Hill Community-wide Park Plan and Improvements PR Hamilton Park Trail and Playground Renovation PR HAZMAT Response Vehicle House District 27 Residential Pavement Rehabilitation PME House District 28 Residential Pavement Rehabilitation PME Intersection Dr Area Road Reconstruction Intersection Resurfacing Intersection Safety and Congestion Relief Annual Program ITS/Automated Operating Systems PT Juneau St/Karluk St Area Storm Drain Improvements - 16th Ave to 20th Ave Klatt Rd Surface Rehab Phase II - Puma St to Spyglass Cir Kwik Log Subdivision Area Surface Rehab Lake Otis Pkwy Pedestrian Overpass ADA Improvements at Lake Otis Elementary BME Lake Otis Pkwy Surface Rehab - Abbott Rd to Huffman Rd PME Lakeridge Subd Area Drainage Improvements PME Lakeridge Subd Area Drainage Improvements Laviento Dr Extension/Reconstruction - King St to 87th Ave Little Campbell Creek Basin Improvements Lois Dr Upgrade - Northern Lights Blvd to W 36th Ave Lois Drive Survey and Design PME Loussac Library - Elevator Modernization LIB Loussac Library Phase Two | Girdwood Comprehensive Road and Drainage Study | PME |
| Girdwood RSA Road and Drainage System Rehabilitation PME Golden View Dr Safety Upgrades - Rabbit Creek Rd to Romania Dr PME Government Hill Community-wide Park Plan and Improvements PR Hamilton Park Trail and Playground Renovation PR HAZMAT Response Vehicle FD House District 27 Residential Pavement Rehabilitation PME House District 28 Residential Pavement Rehabilitation PME Image Dr/Reflection Dr Area Road Reconstruction PME Intersection Resurfacing PME Intersection Safety and Congestion Relief Annual Program TR ITS/Automated Operating Systems PT Juneau St/Karluk St Area Storm Drain Improvements - 16th Ave to 20th Ave PME Klatt Rd Surface Rehab Phase II - Puma St to Spyglass Cir PME Kwik Log Subdivision Area Surface Rehab Lake Otis Pkwy Pedestrian Overpass ADA Improvements at Lake Otis Elementary PME Lake Otis Pkwy Surface Rehab - Abbott Rd to Huffman Rd PME Lakehurst Dr Area Drainage Improvements Phase IV PME Lakeridge Subd Area Drainage Improvements Phase IV PME Lois Dr Upgrade - Northern Lights Blvd to W 36th Ave PME Lois Dr Upgrade - Northern Lights Blvd to W 36th Ave PME Lois Drive Survey and Design PME Lois Drive Survey and Design PME Loussac Library - Elevator Modernization LIB Loussac Library Phase Two | Girdwood Library - Rehabilitation and Upgrades (for 10 Year Anniversary) | LIB |
| Golden View Dr Safety Upgrades - Rabbit Creek Rd to Romania Dr PR Government Hill Community-wide Park Plan and Improvements PR Hamilton Park Trail and Playground Renovation PR HAZMAT Response Vehicle FD House District 27 Residential Pavement Rehabilitation PME House District 28 Residential Pavement Rehabilitation PME Image Dr/Reflection Dr Area Road Reconstruction PME Intersection Resurfacing PME Intersection Safety and Congestion Relief Annual Program TR ITS/Automated Operating Systems PT Juneau St/Karluk St Area Storm Drain Improvements - 16th Ave to 20th Ave PME Klatt Rd Surface Rehab Phase II - Puma St to Spyglass Cir PME Kwik Log Subdivision Area Surface Rehab Lake Otis Pkwy Pedestrian Overpass ADA Improvements at Lake Otis Elementary PME Lake Otis Pkwy Surface Rehab - Abbott Rd to Huffman Rd Lakehurst Dr Area Drainage Improvements Lakeridge Subd Area Drainage Improvements Lakeridge Subd Area Drainage Improvements Lakeridge Subd Area Drainage Improvements Lois Dr Upgrade - Northern Lights Blvd to W 36th Ave PME Lois Dr Upgrade - Northern Lights Blvd to W 36th Ave PME Lois Drive Survey and Design PME Loussac Library - Elevator Modernization LIB Loussac Library Phase Two | Girdwood Multipurpose Community Facility | MO |
| Government Hill Community-wide Park Plan and Improvements PR Hamilton Park Trail and Playground Renovation PR HAZMAT Response Vehicle FD House District 27 Residential Pavement Rehabilitation PME House District 28 Residential Pavement Rehabilitation PME Image Dr/Reflection Dr Area Road Reconstruction PME Intersection Resurfacing PME Intersection Safety and Congestion Relief Annual Program TR ITS/Automated Operating Systems PT Juneau St/Karluk St Area Storm Drain Improvements - 16th Ave to 20th Ave PME Klatt Rd Surface Rehab Phase II - Puma St to Spyglass Cir PME Kwik Log Subdivision Area Surface Rehab Lake Otis Pkwy Pedestrian Overpass ADA Improvements at Lake Otis Elementary PME Lake Otis Pkwy Surface Rehab - Abbott Rd to Huffman Rd PME Lakehurst Dr Area Drainage Improvements Lakeindge Subd Area Drainage Improvements Laviento Dr Extension/Reconstruction - King St to 87th Ave PME Little Campbell Creek Basin Improvements Lois Dr Upgrade - Northern Lights Blvd to W 36th Ave PME Lois Drive Survey and Design PME Loussac Library - Elevator Modernization LIB Loussac Library - Flevator Modernization LIB Loussac Library Phase Two | Girdwood RSA Road and Drainage System Rehabilitation | PME |
| Hamilton Park Trail and Playground Renovation FD HAZMAT Response Vehicle FD House District 27 Residential Pavement Rehabilitation PME House District 28 Residential Pavement Rehabilitation PME Image Dr/Reflection Dr Area Road Reconstruction PME Intersection Resurfacing PME Intersection Safety and Congestion Relief Annual Program TR ITS/Automated Operating Systems PT Juneau St/Karluk St Area Storm Drain Improvements - 16th Ave to 20th Ave PME Klatt Rd Surface Rehab Phase II - Puma St to Spyglass Cir PME Kwik Log Subdivision Area Surface Rehab PME Lake Otis Pkwy Pedestrian Overpass ADA Improvements at Lake Otis Elementary PME Lake Otis Pkwy Surface Rehab - Abbott Rd to Huffman Rd PME Lakehurst Dr Area Drainage Improvements Lakeidge Subd Area Drainage Improvements Laviento Dr Extension/Reconstruction - King St to 87th Ave PME Little Campbell Creek Basin Improvements Lois Dr Upgrade - Northern Lights Blvd to W 36th Ave PME Lois Drive Survey and Design PME Loussac Library - Elevator Modernization LIB Loussac Library Phase Two LIB LIB Loussac Library Phase Two | Golden View Dr Safety Upgrades - Rabbit Creek Rd to Romania Dr | PME |
| HAZMAT Response Vehicle House District 27 Residential Pavement Rehabilitation PME House District 28 Residential Pavement Rehabilitation PME Image Dr/Reflection Dr Area Road Reconstruction PME Intersection Resurfacing PME Intersection Safety and Congestion Relief Annual Program TR ITS/Automated Operating Systems PT Juneau St/Karluk St Area Storm Drain Improvements - 16th Ave to 20th Ave Rlatt Rd Surface Rehab Phase II - Puma St to Spyglass Cir Rwik Log Subdivision Area Surface Rehab Lake Otis Pkwy Pedestrian Overpass ADA Improvements at Lake Otis Elementary PME Lake Otis Pkwy Surface Rehab - Abbott Rd to Huffman Rd PME Lakentrat Dr Area Drainage Improvements Phase IV PME Lakeridge Subd Area Drainage Improvements Laviento Dr Extension/Reconstruction - King St to 87th Ave PME Little Campbell Creek Basin Improvements Lois Dr Upgrade - Northern Lights Blvd to W 36th Ave PME Lois Drive Survey and Design PME Loussac Library - Elevator Modernization LIB Loussac Library Phase Two | Government Hill Community-wide Park Plan and Improvements | PR |
| House District 27 Residential Pavement Rehabilitation PME House District 28 Residential Pavement Rehabilitation PME Image Dr/Reflection Dr Area Road Reconstruction PME Intersection Resurfacing PME Intersection Safety and Congestion Relief Annual Program TR ITS/Automated Operating Systems PT Juneau St/Karluk St Area Storm Drain Improvements - 16th Ave to 20th Ave PME Klatt Rd Surface Rehab Phase II - Puma St to Spyglass Cir PME Kwik Log Subdivision Area Surface Rehab Lake Otis Pkwy Pedestrian Overpass ADA Improvements at Lake Otis Elementary PME Lake Otis Pkwy Surface Rehab - Abbott Rd to Huffman Rd PME Lakehurst Dr Area Drainage Improvements Phase IV PME Lakeridge Subd Area Drainage Improvements Laviento Dr Extension/Reconstruction - King St to 87th Ave PME Little Campbell Creek Basin Improvements Lois Dr Upgrade - Northern Lights Blvd to W 36th Ave PME Lois Drive Survey and Design PME Loussac Library - Elevator Modernization LIB Loussac Library Phase Two | Hamilton Park Trail and Playground Renovation | PR |
| House District 28 Residential Pavement Rehabilitation PME Image Dr/Reflection Dr Area Road Reconstruction PME Intersection Resurfacing PME Intersection Safety and Congestion Relief Annual Program TR ITS/Automated Operating Systems PT Juneau St/Karluk St Area Storm Drain Improvements - 16th Ave to 20th Ave PME Klatt Rd Surface Rehab Phase II - Puma St to Spyglass Cir PME Kwik Log Subdivision Area Surface Rehab PME Lake Otis Pkwy Pedestrian Overpass ADA Improvements at Lake Otis Elementary PME Lake Otis Pkwy Surface Rehab - Abbott Rd to Huffman Rd PME Lakehurst Dr Area Drainage Improvements Phase IV PME Lakeridge Subd Area Drainage Improvements Phase IV PME Laviento Dr Extension/Reconstruction - King St to 87th Ave PME Little Campbell Creek Basin Improvements PME Lois Dr Upgrade - Northern Lights Blvd to W 36th Ave PME Lois Drive Survey and Design PME Loretta French Park - Parking lot PR Loussac Library - Elevator Modernization LIB Loussac Library Phase Two | HAZMAT Response Vehicle | FD |
| Image Dr/Reflection Dr Area Road Reconstruction Intersection Resurfacing Intersection Safety and Congestion Relief Annual Program TR ITS/Automated Operating Systems PT Juneau St/Karluk St Area Storm Drain Improvements - 16th Ave to 20th Ave Klatt Rd Surface Rehab Phase II - Puma St to Spyglass Cir Kwik Log Subdivision Area Surface Rehab Lake Otis Pkwy Pedestrian Overpass ADA Improvements at Lake Otis Elementary PME Lake Otis Pkwy Surface Rehab - Abbott Rd to Huffman Rd Lakehurst Dr Area Drainage Improvements Phase IV PME Lakeridge Subd Area Drainage Improvements PME Laviento Dr Extension/Reconstruction - King St to 87th Ave Little Campbell Creek Basin Improvements PME Lois Dr Upgrade - Northern Lights Blvd to W 36th Ave Lois Drive Survey and Design PME Loretta French Park - Parking lot Loussac Library Phase Two PME Litle Campsell Creek Basin Improvements LiB Loussac Library Phase Two | House District 27 Residential Pavement Rehabilitation | PME |
| Intersection Resurfacing PME Intersection Safety and Congestion Relief Annual Program TR ITS/Automated Operating Systems PT Juneau St/Karluk St Area Storm Drain Improvements - 16th Ave to 20th Ave PME Klatt Rd Surface Rehab Phase II - Puma St to Spyglass Cir PME Kwik Log Subdivision Area Surface Rehab PME Lake Otis Pkwy Pedestrian Overpass ADA Improvements at Lake Otis Elementary PME Lake Otis Pkwy Surface Rehab - Abbott Rd to Huffman Rd PME Lakehurst Dr Area Drainage Improvements Phase IV PME Lakeridge Subd Area Drainage Improvements PME Laviento Dr Extension/Reconstruction - King St to 87th Ave PME Little Campbell Creek Basin Improvements PME Lois Dr Upgrade - Northern Lights Blvd to W 36th Ave PME Lois Drive Survey and Design PME Loretta French Park - Parking lot PR Loussac Library - Elevator Modernization LIB Loussac Library Phase Two | House District 28 Residential Pavement Rehabilitation | PME |
| Intersection Safety and Congestion Relief Annual Program TR ITS/Automated Operating Systems PT Juneau St/Karluk St Area Storm Drain Improvements - 16th Ave to 20th Ave Rlatt Rd Surface Rehab Phase II - Puma St to Spyglass Cir Rwik Log Subdivision Area Surface Rehab PME Lake Otis Pkwy Pedestrian Overpass ADA Improvements at Lake Otis Elementary PME Lake Otis Pkwy Surface Rehab - Abbott Rd to Huffman Rd Lake Otis Pkwy Surface Rehab - Abbott Rd to Huffman Rd Lakehurst Dr Area Drainage Improvements Phase IV Lakeridge Subd Area Drainage Improvements PME Laviento Dr Extension/Reconstruction - King St to 87th Ave Little Campbell Creek Basin Improvements PME Lois Dr Upgrade - Northern Lights Blvd to W 36th Ave Lois Drive Survey and Design PME Loretta French Park - Parking lot Loussac Library - Elevator Modernization LIB Loussac Library Phase Two | Image Dr/Reflection Dr Area Road Reconstruction | PME |
| ITS/Automated Operating Systems Juneau St/Karluk St Area Storm Drain Improvements - 16th Ave to 20th Ave Klatt Rd Surface Rehab Phase II - Puma St to Spyglass Cir Kwik Log Subdivision Area Surface Rehab Lake Otis Pkwy Pedestrian Overpass ADA Improvements at Lake Otis Elementary PME Lake Otis Pkwy Surface Rehab - Abbott Rd to Huffman Rd Lakehurst Dr Area Drainage Improvements Phase IV Lakeridge Subd Area Drainage Improvements Laviento Dr Extension/Reconstruction - King St to 87th Ave Little Campbell Creek Basin Improvements PME Lois Dr Upgrade - Northern Lights Blvd to W 36th Ave Lois Drive Survey and Design Loretta French Park - Parking lot Loussac Library - Elevator Modernization LIB Loussac Library Phase Two | Intersection Resurfacing | PME |
| Juneau St/Karluk St Area Storm Drain Improvements - 16th Ave to 20th Ave Klatt Rd Surface Rehab Phase II - Puma St to Spyglass Cir Kwik Log Subdivision Area Surface Rehab PME Lake Otis Pkwy Pedestrian Overpass ADA Improvements at Lake Otis Elementary PME Lake Otis Pkwy Surface Rehab - Abbott Rd to Huffman Rd Lakehurst Dr Area Drainage Improvements Phase IV Lakeridge Subd Area Drainage Improvements PME Laviento Dr Extension/Reconstruction - King St to 87th Ave Little Campbell Creek Basin Improvements PME Lois Dr Upgrade - Northern Lights Blvd to W 36th Ave Lois Drive Survey and Design PME Loretta French Park - Parking lot Loussac Library - Elevator Modernization LIB Loussac Library Phase Two | Intersection Safety and Congestion Relief Annual Program | TR |
| Klatt Rd Surface Rehab Phase II - Puma St to Spyglass Cir Kwik Log Subdivision Area Surface Rehab PME Lake Otis Pkwy Pedestrian Overpass ADA Improvements at Lake Otis Elementary PME Lake Otis Pkwy Surface Rehab - Abbott Rd to Huffman Rd PME Lakehurst Dr Area Drainage Improvements Phase IV Lakeridge Subd Area Drainage Improvements PME Laviento Dr Extension/Reconstruction - King St to 87th Ave Little Campbell Creek Basin Improvements PME Lois Dr Upgrade - Northern Lights Blvd to W 36th Ave Lois Drive Survey and Design PME Loretta French Park - Parking lot Loussac Library - Elevator Modernization LIB Loussac Library Phase Two | ITS/Automated Operating Systems | PT |
| Kwik Log Subdivision Area Surface Rehab Lake Otis Pkwy Pedestrian Overpass ADA Improvements at Lake Otis Elementary PME Lake Otis Pkwy Surface Rehab - Abbott Rd to Huffman Rd PME Lakehurst Dr Area Drainage Improvements Phase IV Lakeridge Subd Area Drainage Improvements PME Laviento Dr Extension/Reconstruction - King St to 87th Ave Little Campbell Creek Basin Improvements PME Lois Dr Upgrade - Northern Lights Blvd to W 36th Ave Lois Drive Survey and Design Loretta French Park - Parking lot Loussac Library - Elevator Modernization LIB Loussac Library Phase Two | Juneau St/Karluk St Area Storm Drain Improvements - 16th Ave to 20th Ave | PME |
| Lake Otis Pkwy Pedestrian Overpass ADA Improvements at Lake Otis Elementary Lake Otis Pkwy Surface Rehab - Abbott Rd to Huffman Rd PME Lakehurst Dr Area Drainage Improvements Phase IV Lakeridge Subd Area Drainage Improvements PME Laviento Dr Extension/Reconstruction - King St to 87th Ave Little Campbell Creek Basin Improvements PME Lois Dr Upgrade - Northern Lights Blvd to W 36th Ave Lois Drive Survey and Design PME Loretta French Park - Parking lot Loussac Library - Elevator Modernization LIB Loussac Library Phase Two | Klatt Rd Surface Rehab Phase II - Puma St to Spyglass Cir | PME |
| Lake Otis Pkwy Surface Rehab - Abbott Rd to Huffman Rd Lakehurst Dr Area Drainage Improvements Phase IV Lakeridge Subd Area Drainage Improvements PME Laviento Dr Extension/Reconstruction - King St to 87th Ave Little Campbell Creek Basin Improvements PME Lois Dr Upgrade - Northern Lights Blvd to W 36th Ave Lois Drive Survey and Design PME Loretta French Park - Parking lot Loussac Library - Elevator Modernization LIB Loussac Library Phase Two | Kwik Log Subdivision Area Surface Rehab | PME |
| Lakehurst Dr Area Drainage Improvements Phase IV Lakeridge Subd Area Drainage Improvements PME Laviento Dr Extension/Reconstruction - King St to 87th Ave Little Campbell Creek Basin Improvements PME Lois Dr Upgrade - Northern Lights Blvd to W 36th Ave Lois Drive Survey and Design PME Loretta French Park - Parking lot Loussac Library - Elevator Modernization LIB Loussac Library Phase Two | Lake Otis Pkwy Pedestrian Overpass ADA Improvements at Lake Otis Elementary | PME |
| Lakeridge Subd Area Drainage Improvements Laviento Dr Extension/Reconstruction - King St to 87th Ave Little Campbell Creek Basin Improvements Lois Dr Upgrade - Northern Lights Blvd to W 36th Ave Lois Drive Survey and Design PME Loretta French Park - Parking lot Loussac Library - Elevator Modernization LIB Loussac Library Phase Two | Lake Otis Pkwy Surface Rehab - Abbott Rd to Huffman Rd | PME |
| Laviento Dr Extension/Reconstruction - King St to 87th Ave Little Campbell Creek Basin Improvements PME Lois Dr Upgrade - Northern Lights Blvd to W 36th Ave PME Lois Drive Survey and Design PME Loretta French Park - Parking lot Loussac Library - Elevator Modernization LIB Loussac Library Phase Two | Lakehurst Dr Area Drainage Improvements Phase IV | PME |
| Little Campbell Creek Basin Improvements Lois Dr Upgrade - Northern Lights Blvd to W 36th Ave PME Lois Drive Survey and Design PME Loretta French Park - Parking lot Loussac Library - Elevator Modernization LIB Loussac Library Phase Two PME LIB | Lakeridge Subd Area Drainage Improvements | PME |
| Lois Dr Upgrade - Northern Lights Blvd to W 36th Ave Lois Drive Survey and Design PME Loretta French Park - Parking lot Loussac Library - Elevator Modernization LIB Loussac Library Phase Two LIB | Laviento Dr Extension/Reconstruction - King St to 87th Ave | PME |
| Lois Drive Survey and Design PME Loretta French Park - Parking lot PR Loussac Library - Elevator Modernization LIB Loussac Library Phase Two LIB | Little Campbell Creek Basin Improvements | PME |
| Loretta French Park - Parking lot PR Loussac Library - Elevator Modernization LIB Loussac Library Phase Two LIB | Lois Dr Upgrade - Northern Lights Blvd to W 36th Ave | PME |
| Loussac Library - Elevator Modernization LIB Loussac Library Phase Two LIB | Lois Drive Survey and Design | PME |
| Loussac Library Phase Two LIB | Loretta French Park - Parking lot | PR |
| Loussac Library Phase Two LIB | Loussac Library - Elevator Modernization | LIB |
| · | · | LIB |
| | · | PME |

| Lower Ship Creek Trail Connections PME MSt Improvements - 4th Ave to 5th Ave MSt Improvements - 4th Ave to 5th Ave Msintenance Equipment PR Maintenance Shop - Fish Hatchery Road - Acquisition PR Major Municipal Facility Fire Alarm System Replacement Phase III MO Major Municipal Facility Upgrade Projects Mo Major Municipal Facility Upgrade Projects - Deferred Mo Major Minicipal Facility Upgrade Projects - Deferred Mo Mesquite Cir and E 80th Ave Area Storm Drainage PME McDonald Center - Driveway Rehabilitation and Striping PR Mountain Air Dri/Hilliside Dr Extension PME Mirror Lake - Parking Lot Rehabilitation and Striping PR Mountain Air Dri/Hilliside Dr Extension PME Mountain View Dr Pedestrian Lighting Improvements Phase II - Lane St to Boniface Pkwy PME Mountain View Dr/Bragaw St Surface Rehab - Taylor St to McCarrey St PME Mountain View Dr/Bragaw St Surface Rehab - Taylor St to McCarrey St PME Mountain View Library - Safety Rehabilitation and Upgrades (for 10 Year Anniversary) LIB Multi-Use Trails Bridge Upgrades PR PR Network/Equipment Life Cycle Management IIT Nichols St Area Drainage PME Northword/Equipment Life Cycle Management IIT PME Northeast Connector Trail PR PME Northword Dr Extension - Dimond Blvd to Strawberry Rd PME Northword Dr Extension - Dimond Blvd to Strawberry Rd PME Northword Prae Lighting Improvements - Lake Otis Pkwy to Bragaw St PME Northword Prae Lighting Improvements Oberg Rd Safety Trail - Deer Park Dr to Homestead Rd PME Oberg Soccer | Project | Department |
|--|---|------------|
| Maintenance Equipment Maintenance Shop - Fish Hatchery Road - Acquisition Major Municipal Facility Upgrade Projects Moyor Municipal Facility Upgrade Projects - Deferred Mo Major Municipal Facility Upgrade Projects - Deferred Mo Major Municipal Facility Upgrade Projects - Deferred Mo Major Municipal Facility Upgrade Projects - Deferred Mo Maplewood St Trail Connection - Sitka St to Bannister Dr Mr Mary and Ellen Ave Area Storm Drainage PME Mary and Ellen Ave Area Storm Drainage PME McDonald Center - Driveway Rehabilitation PR Mesquite Cir and E 80th Ave Area Lighting Improvements Midtown Corridor Improvements, Denali St Area - Fireweed to Tudor Rd Mirror Lake - Parking Lot Rehabilitation and Striping Mountain Air Dr/Hilliside Dr Extension Mountain Viry Internation PME Mountain View Dr/Bragaw St Surface Rehab - Taylor St to McCarrey St Mountain View Dr/Bragaw St Surface Rehab - Taylor St to McCarrey St Mouldoon Library - Safety Rehabilitation and Upgrades (for 10 Year Anniversary) LIB Multi-Use Trails Bridge Upgrades Network/Equipment Life Cycle Management IT Nichols St Area Drainage Northera Lights Bivd Eastbound Capacity Improvements PME Northera Connector Trail Northera Lights Bivd Eastbound Capacity Improvements - Lake Otis Pkwy to Bragaw St PME Northwood Dr Extension - Dimond Bivd to Strawberry Rd Nunaka Valley Area Lighting Improvements PME Northwood Dr Extension - Dimond Bivd to Strawberry Rd Nunaka Valley Area Lighting Improvements Oberg Rd Safety Trail - Deer Park Dr to Homestead Rd Oberg Soccer Fields - Parking Rehabilitation and Safety/Security Lighting PR Ocean Dock Rd Upgrade - Port Entrance to Whitney Rd Old Seward Hwy/Huffman Rd Area Local Road Rehab Old Seward Hwy/Huffman Rd Area Storm Reconstruction PME Opal Dr Road and Drainage Rehab PAME Pedestrian Safety and Rehab Annual Program PME Pedestrian Safety and Rehab Annual Program PME Pedestrian Safety and Rehab Annual Program PME | Lower Ship Creek Trail Connections | PME |
| Maintenance Shop - Fish Hatchery Road - Acquisition PR Major Municipal Facility Fire Alarm System Replacement Phase III MO Major Municipal Facility Upgrade Projects MO Major Municipal Facility Upgrade Projects - Deferred MO Major Municipal Facility Upgrade Projects - Deferred MO Major Municipal Facility Upgrade Projects - Deferred MO Maplewood St Trail Connection - Sitka St to Bannister Dr PME Mary and Ellen Ave Area Storm Drainage PME McDonald Center - Driveway Rehabilitation PR McDonald Center - Driveway Rehabilitation PR McSounder Ciri and E 80th Ave Area Lighting Improvements PME Midtown Corridor Improvements, Denall St Area - Fireweed to Tudor Rd PME Mirror Lake - Parking Lot Rehabilitation and Striping PR Mountain Air Dr/Hillside Dr Extension PME Mountain Vir Dr/Hilside Dr Extension PME Mountain View Dr/Bragaw St Surface Rehab - Taylor St to McCarrey St PME Mountain View Dr Pedestrian Lighting Improvements Phase II - Lane St to Boniface Pkwy PME Mountain View Dr/Bragaw St Surface Rehab - Taylor St to McCarrey St PME Mountain View Library - Safety Rehabilitation and Upgrades (for 10 Year Anniversary) LIB Muldoon Library Tenant Improvement at New Location LIB Multi-Use Trails Bridge Upgrades Network/Equipment Life Cycle Management IT Nichols St Area Drainage PME Northe Fairview Bike and Pedestrian Safety Improvements PME Northerast Connector Trail Northems Lights Blvd Eastbound Capacity Improvements - Lake Otis Pkwy to Bragaw St PME Northwood Dr Extension - Dimond Blvd to Strawberry Rd PME Northwood Dr Extension - Dimond Blvd to Strawberry Rd PME Oberg Rd Safety Trail - Deer Park Dr to Homested Rd Oberg Rd Safety Trail - Deer Park Dr to Homested Rd Oberg Soccer Fields - Parking Rehabilitation and Safety/Security Lighting PR Ocean Dock Rd Upgrade - Port Entrance to Whitney Rd PME Odd Seward Hwy/Huffman Rd Area Local Road Rehab PME Odd Seward Hwy/Huffman Rd Area Local Road Rehab PME Odd Seward Hwy/Huffman Rd Area Local Road Rehab PME Parking Lot Upgrades PR PRP Ponoe System Life Cycle Management PME Pedestria | M St Improvements - 4th Ave to 5th Ave | PME |
| Major Municipal Facility Upgrade Projects MO Major Municipal Facility Upgrade Projects - Deferred MO Major Municipal Facility Upgrade Projects - Deferred MO Maplewood St Trail Connection - Sitka St to Bannister Dr PME Mary and Ellen Ave Area Storm Drainage PME McDonald Center - Driveway Rehabilitation PR Mesquite Cir and E 80th Ave Area Lighting Improvements PME Midtown Corridor Improvements, Denali St Area - Fireweed to Tudor Rd PME Midtown Corridor Improvements, Denali St Area - Fireweed to Tudor Rd PME Midtown Carridor Index Person PME Mountain Air Dr/Hilliside Dr Extension PME Mountain View Lave Traffic and Pedestrian Safety PME Mountain View Dr/Bragaw St Surface Rehab - Taylor St to McCarrey St PME Mountain View Dr/Bragaw St Surface Rehab - Taylor St to McCarrey St PME Mountain View Library - Safety Rehabilitation and Upgrades (for 10 Year Anniversary) LIB Muldoon Library Tenant Improvement at New Location IT Nichols St Area Drainage PR Network/Equipment Life Cycle Management IT Nichols St Area Drainage PME | Maintenance Equipment | PR |
| Major Municipal Facility Upgrade Projects - Deferred MO Major Municipal Facility Upgrade Projects - Deferred MO Maplewood St Trail Connection - Sitka St to Banister Dr PME Mary and Ellen Ave Area Storm Drainage PME McDonald Center - Driveway Rehabilitation PR Mesquite Cir and E 80th Ave Area Lighting Improvements PME Midtown Corridor Improvements, Denall St Area - Fireweed to Tudor Rd PME Miror Lake - Parking Lot Rehabilitation and Striping PR Mountain Air Dr/Hillside Dr Extension PME Mountain View Area Traffic and Pedestrian Safety PME Mountain View Dr Pedestrian Lighting Improvements Phase II - Lane St to Boniface Pkwy PME Mountain View Dr/Bragaw St Surface Rehab - Taylor St to McCarrey St PME Mountain View Dr/Bragaw St Surface Rehab - Taylor St to McCarrey St PME Mountain View Dr/Bragaw St Surface Rehab - Taylor St to McCarrey St PME Muldoon Library Fanant Improvement at New Location LIB Multi-Use Trails Bridge Upgrades PR Network/Equipment Life Cycle Management IT Nichols St Area Drainage PME Northeast Connector Trail PR </td <td>Maintenance Shop - Fish Hatchery Road - Acquisition</td> <td>PR</td> | Maintenance Shop - Fish Hatchery Road - Acquisition | PR |
| Major Municipal Facility Upgrade Projects - Deferred PME Mary and Ellen Ave Area Storm Drainage PME McDonald Center - Driveway Rehabilitation PME McSonald Center - Driveway Rehabilitation PME McSonald Center - Driveway Rehabilitation PME Micror Lake - Parking Lot Rehabilitation and Striping PR Micror Lake - Parking Lot Rehabilitation and Striping PR Mountain Air Dr/Hillside Dr Extension PME Mountain View Dr Pedestrian Lighting Improvements Phase II - Lane St to Boniface Pkwy PME Mountain View Dr Pedestrian Lighting Improvements Phase II - Lane St to Boniface Pkwy PME Mountain View Dr/Bragaw St Surface Rehab - Taylor St to McCarrey St PME Mountain View Dr/Bragaw St Surface Rehab - Taylor St to McCarrey St PME Mountain View Dr/Bragaw St Surface Rehab - Taylor St to McCarrey St PME Mountain View Library - Safety Rehabilitation and Upgrades (for 10 Year Anniversary) LIB Multio-Use Trails Bridge Upgrades PR Network/Equipment Life Cycle Management IT Nichols St Area Drainage PME North Fairview Bike and Pedestrian Safety Improvements PME Northeast Connector Trail PR Northern Lights Blvd Eastbound Capacity Improvements - Lake Otis Pkwy to Bragaw St PME Northwood Dr Extension - Dimond Blvd to Strawberry Rd PME Northwood Dr Extension - Dimond Blvd to Strawberry Rd PME Oberg Rd Safety Trail - Deer Park Dr to Homestead Rd Oberg Rd Safety Trail - Deer Park Dr to Homestead Rd Oberg Soccer Fields - Parking Rehabilitation and Safety/Security Lighting PR Ocean Dock Rd Upgrade - Port Entrance to Whitiney Rd Old Seward Hwy/Int'l Airport Rd Area Storm Reconstruction PME Old Seward Hwy/Int'l Airport Rd Area Storm Reconstruction PME Parking Lot Upgrades PR PAPA Phone System Life Cycle Management PR Pedestrian Safety and Rehab Annual Program PME Performing Arts Center Upgrades PME | Major Municipal Facility Fire Alarm System Replacement Phase III | MO |
| Maplewood St Trail Connection - Sitka St to Bannister Dr PME Mary and Ellen Ave Area Storm Drainage PME McDonald Center - Driveway Rehabilitation PR Mesquite Cir and E 80th Ave Area Lighting Improvements PME Mictown Corridor Improvements, Denali St Area - Fireweed to Tudor Rd PME Mirror Lake - Parking Lot Rehabilitation and Striping PR Mountain Air Dr/Hillside Dr Extension PME Mountain View Area Traffic and Pedestrian Safety PME Mountain View Dr Pedestrian Lighting Improvements Phase II - Lane St to Boniface Pkwy PME Mountain View Dr/Bragaw St Surface Rehab - Taylor St to McCarrey St PME Mountain View Dr/Bragaw St Surface Rehab - Taylor St to McCarrey St PME Mountain View Dr/Bragaw St Surface Rehab - Taylor St to McCarrey St PME Mountain View Dr/Bragaw St Surface Rehab - Taylor St to McCarrey St PME Multi-Use Trails Bridge Upgrades PR Multi-Use Trails Bridge Upgrades PR Network/Equipment Life Cycle Management IT Nichols St Area Drainage PME North Fairview Bike and Pedestrian Safety Improvements PME Northern Lights Blvd Eastbound Capacity Improvements - | Major Municipal Facility Upgrade Projects | MO |
| Mary and Ellen Ave Area Storm Drainage McDonald Center - Driveway Rehabilitation McSoutie Cir and E 80th Ave Area Lighting Improvements Midown Corridor Improvements, Denali St Area - Fireweed to Tudor Rd Midrown Corridor Improvements, Denali St Area - Fireweed to Tudor Rd Midrown Corridor Improvements, Denali St Area - Fireweed to Tudor Rd Mirror Lake - Parking Lot Rehabilitation and Striping PME Mountain Air Dr/Hillside Dr Extension Mountain Air Dr/Hillside Dr Extension Mountain View Area Traffic and Pedestrian Safety Mountain View Dr Pedestrian Lighting Improvements Phase II - Lane St to Boniface Pkwy Mountain View Dr/Bragaw St Surface Rehab - Taylor St to McCarrey St Mountain View Dr/Bragaw St Surface Rehab - Taylor St to McCarrey St Mountain View Dr/Bragaw St Surface Rehab - Taylor St to McCarrey St Muldoon Library Tenant Improvement at New Location LIB Multi-Use Trails Bridge Upgrades PR Network/Equipment Life Cycle Management IT Nichols St Area Drainage PME Northe Fairview Bike and Pedestrian Safety Improvements PME Northerast Connector Trail PR Northera Lights Blvd Eastbound Capacity Improvements - Lake Otis Pkwy to Bragaw St PME Northwood Dr Extension - Dimond Blvd to Strawberry Rd Nunaka Valley Area Lighting Improvements PME Oberg Rd Safety Trail - Deer Park Dr to Homestead Rd Deerg Soccer Fields - Parking Rehabilitation and Safety/Security Lighting PR Ocean Dock Rd Upgrade - Port Entrance to Whitney Rd Old Seward Hwy Surface Rehab - Tudor Rd to International Airport Rd Did Seward Hwy/Intfl Airport Rd Area Local Road Rehab PME Old Seward Hwy/Intfl Airport Rd Area Storm Reconstruction PME Old Seward Hwy/Intfl Airport Rd Area Storm Reconstruction PME Parking Lot Upgrades PR PBX Phone System Life Cycle Management IT Pedestrian Safety and Rehab Annual Program PME Performing Arts Center Upgrades | Major Municipal Facility Upgrade Projects - Deferred | MO |
| McDonald Center - Driveway Rehabilitation PR Mesquite Cir and E 80th Ave Area Lighting Improvements PME Midtown Corridor Improvements, Denali St Area - Fireweed to Tudor Rd PME Mirror Lake - Parking Lot Rehabilitation and Striping PR Mountain Air Dr/Hillside Dr Extension PME Mountain View Area Traffic and Pedestrian Safety PME Mountain View Dr Pedestrian Lighting Improvements Phase II - Lane St to Boniface Pkwy PME Mountain View Dr/Bragaw St Surface Rehab - Taylor St to McCarrey St PME Mountain View Library - Safety Rehabilitation and Upgrades (for 10 Year Anniversary) LIB Muldoon Library Tenant Improvement at New Location LIB Multi-Use Trails Bridge Upgrades PR Network/Equipment Life Cycle Management If New Location PME Northe St Area Drainage PME Northeast Connector Trail PR Northeast Connector Trail PR Northeast Connector Trail PR Northewood Dr Extension - Dimond Blvd to Strawberry Rd Nunaka Valley Area Lighting Improvements Oberg Rd Safety Trail - Deer Park Dr to Homestead Rd Oberg Soccer Fields - Parking Rehabilitation and Safety/Security Lighting PR Ocean Dock Rd Upgrade - Port Entrance to Whitney Rd Old Seward Hwy/Huffman Rd Area Local Road Rehab Old Seward Hwy/Huffman Rd Area Storm Reconstruction PME Old Seward Hwy/Huffman Rd Area Storm Reconstruction PME PR PR PR PR PR PR PR PR PR P | Maplewood St Trail Connection - Sitka St to Bannister Dr | PME |
| Mesquite Cir and E 80th Ave Area Lighting Improvements PME Midtown Corridor Improvements, Denali St Area - Fireweed to Tudor Rd PME Mirror Lake - Parking Lot Rehabilitation and Striping PR Mountain Air Dr/Hillside Dr Extension PME Mountain View Area Traffic and Pedestrian Safety PME Mountain View Dr Pedestrian Lighting Improvements Phase II - Lane St to Boniface Pkwy PME Mountain View Dr/Bragaw St Surface Rehab - Taylor St to McCarrey St PME Mountain View Library - Safety Rehabilitation and Upgrades (for 10 Year Anniversary) LIB Multi-Use Trails Bridge Upgrades PR Network/Equipment Life Cycle Management IT Nichols St Area Drainage PME North Fairview Bike and Pedestrian Safety Improvements PME Northeast Connector Trail PR Northeast Connector Trail PR Northwood Dr Extension - Dimond Blvd to Strawberry Rd PME Northwood Dr Extension - Dimond Blvd to Strawberry Rd PME Oberg Rd Safety Trail - Deer Park Dr to Homestead Rd PME Oberg Rd Safety Trail - Deer Park Dr to Homestead Rd PME Oberg Rd Upgrade - Port Entrance to Whitney Rd PME </td <td>Mary and Ellen Ave Area Storm Drainage</td> <td>PME</td> | Mary and Ellen Ave Area Storm Drainage | PME |
| Midtown Corridor Improvements, Denali St Area - Fireweed to Tudor Rd Mirror Lake - Parking Lot Rehabilitation and Striping Mountain Air Dr/Hillside Dr Extension Mountain View Area Traffic and Pedestrian Safety Mountain View Dredestrian Lighting Improvements Phase II - Lane St to Boniface Pkwy Mountain View Dr/Bragaw St Surface Rehab - Taylor St to McCarrey St Mountain View Dr/Bragaw St Surface Rehab - Taylor St to McCarrey St Mountain View Library - Safety Rehabilitation and Upgrades (for 10 Year Anniversary) LIB Muldoon Library Tenant Improvement at New Location LIB Multi-Use Trails Bridge Upgrades PR Network/Equipment Life Cycle Management IIT Nichols St Area Drainage PME North Fairview Bike and Pedestrian Safety Improvements PME Northeast Connector Trail PR Northerat Lights Blvd Eastbound Capacity Improvements - Lake Otis Pkwy to Bragaw St PME Northwood Dr Extension - Dimond Blvd to Strawberry Rd Nunaka Valley Area Lighting Improvements Oberg Rd Safety Trail - Deer Park Dr to Homestead Rd Oberg Soccer Fields - Parking Rehabilitation and Safety/Security Lighting PR Ocean Dock Rd Upgrade - Port Entrance to Whitney Rd Old Seward Hwy/Juffman Rd Area Local Road Rehab Old Seward Hwy/Juffman Rd Area Local Road Rehab Old Seward Hwy/Intf Airport Rd Area Storm Reconstruction PME Old Seward Hwy/Intf Airport Rd Area Storm Reconstruction PME PR PR PR PR PR PR PR PR PR P | McDonald Center - Driveway Rehabilitation | PR |
| Mirror Lake - Parking Lot Rehabilitation and Striping PME Mountain Air Dr/Hillside Dr Extension PME Mountain View Area Traffic and Pedestrian Safety PME Mountain View Dr Pedestrian Lighting Improvements Phase II - Lane St to Boniface Pkwy PME Mountain View Dr/Bragaw St Surface Rehab - Taylor St to McCarrey St PME Mountain View Library - Safety Rehabilitation and Upgrades (for 10 Year Anniversary) LIB Muldoon Library Tenant Improvement at New Location LIB Multi-Use Trails Bridge Upgrades PR Network/Equipment Life Cycle Management Nichols St Area Drainage PME Northe St Area Drainage PME Northeast Connector Trail PR Northeast Connector Trail PR Northeast Connector Trail PR Northwood Dr Extension - Dimond Blvd to Strawberry Rd Nunaka Valley Area Lighting Improvements Deer Rd Safety Trail - Deer Park Dr to Homestead Rd Oberg Soccer Fields - Parking Rehabilitation and Safety/Security Lighting PR Ocean Dock Rd Upgrade - Port Entrance to Whitney Rd Old Seward Hwy/Huffman Rd Area Local Road Rehab Old Seward Hwy/Int'l Airport Rd Area Storm Reconstruction PME Old Seward Hwy/Int'l Airport Rd Area Storm Reconstruction PME Parking Lot Upgrades PR PBX Phone System Life Cycle Management PIT Pedestrian Safety and Rehab Annual Program PME Performing Arts Center Upgrades PME Performing Arts Center Upgrades PME | Mesquite Cir and E 80th Ave Area Lighting Improvements | PME |
| Mountain Air Dr/Hillside Dr ExtensionPMEMountain View Area Traffic and Pedestrian SafetyPMEMountain View Dr Pedestrian Lighting Improvements Phase II - Lane St to Boniface PkwyPMEMountain View Dr/Bragaw St Surface Rehab - Taylor St to McCarrey StPMEMountain View Library - Safety Rehabilitation and Upgrades (for 10 Year Anniversary)LIBMuldoon Library Tenant Improvement at New LocationLIBMulti-Use Trails Bridge UpgradesPRNetwork/Equipment Life Cycle ManagementITNichols St Area DrainagePMENorth Fairview Bike and Pedestrian Safety ImprovementsPMENortheast Connector TrailPRNorthern Lights Blvd Eastbound Capacity Improvements - Lake Otis Pkwy to Bragaw StPMENorthwood Dr Extension - Dimond Blvd to Strawberry RdPMENunaka Valley Area Lighting ImprovementsPMEOberg Rd Safety Trail - Deer Park Dr to Homestead RdPMEOberg Soccer Fields - Parking Rehabilitation and Safety/Security LightingPROcean Dock Rd Upgrade - Port Entrance to Whitney RdPMEOld Seward Hwy/Huffman Rd Area Local Road RehabPMEOld Seward Hwy/Huffman Rd Area Local Road RehabPMEOpal Dr Road and Drainage RehabPMEParking Lot UpgradesPRPBX Phone System Life Cycle ManagementITPedestrian Safety and Rehab Annual ProgramPMEPeters Creek Starner Bridge ReplacementPME | Midtown Corridor Improvements, Denali St Area - Fireweed to Tudor Rd | PME |
| Mountain View Area Traffic and Pedestrian Safety Mountain View Dr Pedestrian Lighting Improvements Phase II - Lane St to Boniface Pkwy Mountain View Dr/Bragaw St Surface Rehab - Taylor St to McCarrey St Mountain View Library - Safety Rehabilitation and Upgrades (for 10 Year Anniversary) LIB Muldoon Library Tenant Improvement at New Location LIB Multi-Use Trails Bridge Upgrades PR Network/Equipment Life Cycle Management IIT Nichols St Area Drainage North Fairview Bike and Pedestrian Safety Improvements PME Northeast Connector Trail Northeast Connector Trail Northwood Dr Extension - Dimond Blvd to Strawberry Rd Nunaka Valley Area Lighting Improvements Deer Rd Safety Trail - Deer Park Dr to Homestead Rd Oberg Rd Safety Trail - Deer Park Dr to Homestead Rd Oberg Soccer Fields - Parking Rehabilitation and Safety/Security Lighting Ocean Dock Rd Upgrade - Port Entrance to Whitney Rd Old Seward Hwy/Int'l Airport Rd Area Local Road Rehab Old Seward Hwy/Int'l Airport Rd Area Storm Reconstruction PME Odal Seward Hwy/Int'l Airport Rd Area Storm Reconstruction PME Opal Dr Road and Drainage Rehab Parking Lot Upgrades PR PBX Phone System Life Cycle Management PIT Pedestrian Safety and Rehab Annual Program PME Peters Creek Starner Bridge Replacement | Mirror Lake - Parking Lot Rehabilitation and Striping | PR |
| Mountain View Dr Pedestrian Lighting Improvements Phase II - Lane St to Boniface Pkwy Mountain View Dr/Bragaw St Surface Rehab - Taylor St to McCarrey St Mountain View Library - Safety Rehabilitation and Upgrades (for 10 Year Anniversary) LIB Muldoon Library Tenant Improvement at New Location LIB Multi-Use Trails Bridge Upgrades PR Network/Equipment Life Cycle Management IT Nichols St Area Drainage North Fairview Bike and Pedestrian Safety Improvements PME Northeast Connector Trail Northeast Connector Trail PR Northern Lights Blvd Eastbound Capacity Improvements - Lake Otis Pkwy to Bragaw St PME Northwood Dr Extension - Dimond Blvd to Strawberry Rd Nunaka Valley Area Lighting Improvements PME Oberg Rd Safety Trail - Deer Park Dr to Homestead Rd Oberg Soccer Fields - Parking Rehabilitation and Safety/Security Lighting PR Old Seward Hwy Surface Rehab - Tudor Rd to International Airport Rd Old Seward Hwy/Huffman Rd Area Local Road Rehab Old Seward Hwy/Int'I Airport Rd Area Storm Reconstruction PME Opal Dr Road and Drainage Rehab PAR PAR PAR PAR PAR PAR PAR PA | Mountain Air Dr/Hillside Dr Extension | PME |
| Mountain View Dr/Bragaw St Surface Rehab - Taylor St to McCarrey St Mountain View Library - Safety Rehabilitation and Upgrades (for 10 Year Anniversary) LIB Muldoon Library Tenant Improvement at New Location LIB Multi-Use Trails Bridge Upgrades PR Network/Equipment Life Cycle Management IT Nichols St Area Drainage North Fairview Bike and Pedestrian Safety Improvements PME Northeast Connector Trail PR Northeast Connector Trail Northeonat Connector Trail PR Northwood Dr Extension - Dimond Blvd to Strawberry Rd Northwood Dr Extension - Dimond Blvd to Strawberry Rd Noeng Rd Safety Trail - Deer Park Dr to Homestead Rd Oberg Rd Safety Trail - Deer Park Dr to Homestead Rd Oberg Soccer Fields - Parking Rehabilitation and Safety/Security Lighting PR Ocean Dock Rd Upgrade - Port Entrance to Whitney Rd Old Seward Hwy Surface Rehab - Tudor Rd to International Airport Rd Old Seward Hwy/Int'l Airport Rd Area Storm Reconstruction PME Old Seward Hwy/Int'l Airport Rd Area Storm Reconstruction PME Opal Dr Road and Drainage Rehab Parking Lot Upgrades PR PBX Phone System Life Cycle Management PME Petforming Arts Center Upgrades MO Peters Creek Starner Bridge Replacement | Mountain View Area Traffic and Pedestrian Safety | PME |
| Mountain View Library - Safety Rehabilitation and Upgrades (for 10 Year Anniversary) LIB Muldoon Library Tenant Improvement at New Location Multi-Use Trails Bridge Upgrades PR Network/Equipment Life Cycle Management IT Nichols St Area Drainage North Fairview Bike and Pedestrian Safety Improvements PME Northeast Connector Trail PR Northeast Connector Trail PR Northern Lights Blvd Eastbound Capacity Improvements - Lake Otis Pkwy to Bragaw St Northwood Dr Extension - Dimond Blvd to Strawberry Rd Northwood Dr Extension - Dimond Blvd to Strawberry Rd Noeng Rd Safety Trail - Deer Park Dr to Homestead Rd Oberg Rd Safety Trail - Deer Park Dr to Homestead Rd Oberg Soccer Fields - Parking Rehabilitation and Safety/Security Lighting Ocean Dock Rd Upgrade - Port Entrance to Whitney Rd Old Seward Hwy Surface Rehab - Tudor Rd to International Airport Rd Old Seward Hwy/Int'l Airport Rd Area Storm Reconstruction PME Old Seward Hwy/Int'l Airport Rd Area Storm Reconstruction PME Opal Dr Road and Drainage Rehab PAR PBX Phone System Life Cycle Management PME Pedestrian Safety and Rehab Annual Program PME Peters Creek Starner Bridge Replacement PME | Mountain View Dr Pedestrian Lighting Improvements Phase II - Lane St to Boniface Pkwy | PME |
| Muldoon Library Tenant Improvement at New Location Multi-Use Trails Bridge Upgrades Network/Equipment Life Cycle Management IIT Nichols St Area Drainage North Fairview Bike and Pedestrian Safety Improvements Northeast Connector Trail Northeast Connector Trail Northern Lights Blvd Eastbound Capacity Improvements - Lake Otis Pkwy to Bragaw St Northwood Dr Extension - Dimond Blvd to Strawberry Rd Northwood Dr Extension - Dimond Blvd to Strawberry Rd Nunaka Valley Area Lighting Improvements Oberg Rd Safety Trail - Deer Park Dr to Homestead Rd Oberg Soccer Fields - Parking Rehabilitation and Safety/Security Lighting PR Ocean Dock Rd Upgrade - Port Entrance to Whitney Rd Old Seward Hwy Surface Rehab - Tudor Rd to International Airport Rd PME Old Seward Hwy/Huffman Rd Area Local Road Rehab Old Seward Hwy/Int'l Airport Rd Area Storm Reconstruction PME Opal Dr Road and Drainage Rehab Parking Lot Upgrades PR PBX Phone System Life Cycle Management PME Pedestrian Safety and Rehab Annual Program PME Peters Creek Starner Bridge Replacement PME | Mountain View Dr/Bragaw St Surface Rehab - Taylor St to McCarrey St | PME |
| Multi-Use Trails Bridge Upgrades Network/Equipment Life Cycle Management IT Nichols St Area Drainage PME North Fairview Bike and Pedestrian Safety Improvements PME Northeast Connector Trail PR Northern Lights Blvd Eastbound Capacity Improvements - Lake Otis Pkwy to Bragaw St PME Northwood Dr Extension - Dimond Blvd to Strawberry Rd PME Nunaka Valley Area Lighting Improvements PME Oberg Rd Safety Trail - Deer Park Dr to Homestead Rd Oberg Soccer Fields - Parking Rehabilitation and Safety/Security Lighting PR Ocean Dock Rd Upgrade - Port Entrance to Whitney Rd Old Seward Hwy Surface Rehab - Tudor Rd to International Airport Rd PME Old Seward Hwy/Huffman Rd Area Local Road Rehab PME Old Seward Hwy/Int'l Airport Rd Area Storm Reconstruction PME Opal Dr Road and Drainage Rehab PME Parking Lot Upgrades PR PBX Phone System Life Cycle Management PME Pedestrian Safety and Rehab Annual Program PME Performing Arts Center Upgrades MO Peters Creek Starner Bridge Replacement | Mountain View Library - Safety Rehabilitation and Upgrades (for 10 Year Anniversary) | LIB |
| Network/Equipment Life Cycle Management Nichols St Area Drainage North Fairview Bike and Pedestrian Safety Improvements Northeast Connector Trail Northeast Connector Trail PR Northern Lights Blvd Eastbound Capacity Improvements - Lake Otis Pkwy to Bragaw St Northwood Dr Extension - Dimond Blvd to Strawberry Rd Nunaka Valley Area Lighting Improvements Oberg Rd Safety Trail - Deer Park Dr to Homestead Rd Oberg Soccer Fields - Parking Rehabilitation and Safety/Security Lighting PR Ocean Dock Rd Upgrade - Port Entrance to Whitney Rd Old Seward Hwy Surface Rehab - Tudor Rd to International Airport Rd Old Seward Hwy/Huffman Rd Area Local Road Rehab Old Seward Hwy/Int'l Airport Rd Area Storm Reconstruction PME Opal Dr Road and Drainage Rehab Parking Lot Upgrades PR PBX Phone System Life Cycle Management PME Pedestrian Safety and Rehab Annual Program PME Peters Creek Starner Bridge Replacement PME | Muldoon Library Tenant Improvement at New Location | LIB |
| Nichols St Area Drainage North Fairview Bike and Pedestrian Safety Improvements PME Northeast Connector Trail PR Northeast Connector Trail Northwood Dr Extension - Dimond Blvd to Strawberry Rd Nunaka Valley Area Lighting Improvements PME Oberg Rd Safety Trail - Deer Park Dr to Homestead Rd Oberg Soccer Fields - Parking Rehabilitation and Safety/Security Lighting PR Ocean Dock Rd Upgrade - Port Entrance to Whitney Rd Old Seward Hwy Surface Rehab - Tudor Rd to International Airport Rd Old Seward Hwy/Huffman Rd Area Local Road Rehab Old Seward Hwy/Int*I Airport Rd Area Storm Reconstruction PME Opal Dr Road and Drainage Rehab PR PBX Phone System Life Cycle Management PHE Pedestrian Safety and Rehab Annual Program PME Peters Creek Starner Bridge Replacement PME | Multi-Use Trails Bridge Upgrades | PR |
| North Fairview Bike and Pedestrian Safety Improvements Northeast Connector Trail Northeast Connector Trail Northern Lights Blvd Eastbound Capacity Improvements - Lake Otis Pkwy to Bragaw St PME Northwood Dr Extension - Dimond Blvd to Strawberry Rd Nunaka Valley Area Lighting Improvements PME Oberg Rd Safety Trail - Deer Park Dr to Homestead Rd Oberg Soccer Fields - Parking Rehabilitation and Safety/Security Lighting PR Ocean Dock Rd Upgrade - Port Entrance to Whitney Rd Old Seward Hwy Surface Rehab - Tudor Rd to International Airport Rd Old Seward Hwy/Huffman Rd Area Local Road Rehab Old Seward Hwy/Int'l Airport Rd Area Storm Reconstruction PME Opal Dr Road and Drainage Rehab Parking Lot Upgrades PR PBX Phone System Life Cycle Management PME Performing Arts Center Upgrades MO Peters Creek Starner Bridge Replacement | Network/Equipment Life Cycle Management | IT |
| Northeast Connector Trail Northern Lights Blvd Eastbound Capacity Improvements - Lake Otis Pkwy to Bragaw St PME Northwood Dr Extension - Dimond Blvd to Strawberry Rd PME Nunaka Valley Area Lighting Improvements PME Oberg Rd Safety Trail - Deer Park Dr to Homestead Rd Oberg Soccer Fields - Parking Rehabilitation and Safety/Security Lighting PR Ocean Dock Rd Upgrade - Port Entrance to Whitney Rd Old Seward Hwy Surface Rehab - Tudor Rd to International Airport Rd PME Old Seward Hwy/Huffman Rd Area Local Road Rehab PME Old Seward Hwy/Int'l Airport Rd Area Storm Reconstruction PME Opal Dr Road and Drainage Rehab PME Parking Lot Upgrades PR PBX Phone System Life Cycle Management IT Pedestrian Safety and Rehab Annual Program PME Performing Arts Center Upgrades MO Peters Creek Starner Bridge Replacement | Nichols St Area Drainage | PME |
| Northern Lights Blvd Eastbound Capacity Improvements - Lake Otis Pkwy to Bragaw St Northwood Dr Extension - Dimond Blvd to Strawberry Rd PME Nunaka Valley Area Lighting Improvements PME Oberg Rd Safety Trail - Deer Park Dr to Homestead Rd PME Oberg Soccer Fields - Parking Rehabilitation and Safety/Security Lighting PR Ocean Dock Rd Upgrade - Port Entrance to Whitney Rd Old Seward Hwy Surface Rehab - Tudor Rd to International Airport Rd PME Old Seward Hwy/Huffman Rd Area Local Road Rehab PME Old Seward Hwy/Int'l Airport Rd Area Storm Reconstruction PME Opal Dr Road and Drainage Rehab PR Parking Lot Upgrades PR PBX Phone System Life Cycle Management IT Pedestrian Safety and Rehab Annual Program PME Performing Arts Center Upgrades MO Peters Creek Starner Bridge Replacement | North Fairview Bike and Pedestrian Safety Improvements | PME |
| Northwood Dr Extension - Dimond Blvd to Strawberry Rd Nunaka Valley Area Lighting Improvements Oberg Rd Safety Trail - Deer Park Dr to Homestead Rd Oberg Soccer Fields - Parking Rehabilitation and Safety/Security Lighting PR Ocean Dock Rd Upgrade - Port Entrance to Whitney Rd Old Seward Hwy Surface Rehab - Tudor Rd to International Airport Rd PME Old Seward Hwy/Huffman Rd Area Local Road Rehab Old Seward Hwy/Int'l Airport Rd Area Storm Reconstruction PME Opal Dr Road and Drainage Rehab Parking Lot Upgrades PR PBX Phone System Life Cycle Management IT Pedestrian Safety and Rehab Annual Program PME Performing Arts Center Upgrades MO Peters Creek Starner Bridge Replacement | Northeast Connector Trail | PR |
| Nunaka Valley Area Lighting Improvements Oberg Rd Safety Trail - Deer Park Dr to Homestead Rd Oberg Soccer Fields - Parking Rehabilitation and Safety/Security Lighting PR Ocean Dock Rd Upgrade - Port Entrance to Whitney Rd Old Seward Hwy Surface Rehab - Tudor Rd to International Airport Rd PME Old Seward Hwy/Huffman Rd Area Local Road Rehab PME Old Seward Hwy/Int'l Airport Rd Area Storm Reconstruction PME Opal Dr Road and Drainage Rehab PR Parking Lot Upgrades PR PBX Phone System Life Cycle Management IT Pedestrian Safety and Rehab Annual Program PME Performing Arts Center Upgrades PME Peters Creek Starner Bridge Replacement PME | Northern Lights Blvd Eastbound Capacity Improvements - Lake Otis Pkwy to Bragaw St | PME |
| Oberg Rd Safety Trail - Deer Park Dr to Homestead Rd Oberg Soccer Fields - Parking Rehabilitation and Safety/Security Lighting PR Ocean Dock Rd Upgrade - Port Entrance to Whitney Rd PME Old Seward Hwy Surface Rehab - Tudor Rd to International Airport Rd PME Old Seward Hwy/Huffman Rd Area Local Road Rehab PME Old Seward Hwy/Int'l Airport Rd Area Storm Reconstruction PME Opal Dr Road and Drainage Rehab PME Parking Lot Upgrades PR PBX Phone System Life Cycle Management IT Pedestrian Safety and Rehab Annual Program PME Performing Arts Center Upgrades PME Peters Creek Starner Bridge Replacement PME | Northwood Dr Extension - Dimond Blvd to Strawberry Rd | PME |
| Oberg Soccer Fields - Parking Rehabilitation and Safety/Security Lighting Ocean Dock Rd Upgrade - Port Entrance to Whitney Rd Old Seward Hwy Surface Rehab - Tudor Rd to International Airport Rd Old Seward Hwy/Huffman Rd Area Local Road Rehab Old Seward Hwy/Int'l Airport Rd Area Storm Reconstruction PME Opal Dr Road and Drainage Rehab PME Parking Lot Upgrades PR PBX Phone System Life Cycle Management IT Pedestrian Safety and Rehab Annual Program PME Performing Arts Center Upgrades MO Peters Creek Starner Bridge Replacement PME | Nunaka Valley Area Lighting Improvements | PME |
| Ocean Dock Rd Upgrade - Port Entrance to Whitney Rd Old Seward Hwy Surface Rehab - Tudor Rd to International Airport Rd Old Seward Hwy/Huffman Rd Area Local Road Rehab PME Old Seward Hwy/Int'l Airport Rd Area Storm Reconstruction PME Opal Dr Road and Drainage Rehab PME Parking Lot Upgrades PR PBX Phone System Life Cycle Management IT Pedestrian Safety and Rehab Annual Program PME Performing Arts Center Upgrades PME Peters Creek Starner Bridge Replacement PME | Oberg Rd Safety Trail - Deer Park Dr to Homestead Rd | PME |
| Old Seward Hwy Surface Rehab - Tudor Rd to International Airport Rd Old Seward Hwy/Huffman Rd Area Local Road Rehab Old Seward Hwy/Int'l Airport Rd Area Storm Reconstruction Opal Dr Road and Drainage Rehab PME Parking Lot Upgrades PR PBX Phone System Life Cycle Management IT Pedestrian Safety and Rehab Annual Program PME Performing Arts Center Upgrades MO Peters Creek Starner Bridge Replacement PME | Oberg Soccer Fields - Parking Rehabilitation and Safety/Security Lighting | PR |
| Old Seward Hwy/Huffman Rd Area Local Road Rehab Old Seward Hwy/Int'l Airport Rd Area Storm Reconstruction PME Opal Dr Road and Drainage Rehab PME Parking Lot Upgrades PR PBX Phone System Life Cycle Management IT Pedestrian Safety and Rehab Annual Program PME Performing Arts Center Upgrades MO Peters Creek Starner Bridge Replacement PME | Ocean Dock Rd Upgrade - Port Entrance to Whitney Rd | PME |
| Old Seward Hwy/Int'l Airport Rd Area Storm Reconstruction Opal Dr Road and Drainage Rehab PME Parking Lot Upgrades PR PBX Phone System Life Cycle Management IT Pedestrian Safety and Rehab Annual Program PME Performing Arts Center Upgrades MO Peters Creek Starner Bridge Replacement PME | Old Seward Hwy Surface Rehab - Tudor Rd to International Airport Rd | PME |
| Opal Dr Road and Drainage RehabPMEParking Lot UpgradesPRPBX Phone System Life Cycle ManagementITPedestrian Safety and Rehab Annual ProgramPMEPerforming Arts Center UpgradesMOPeters Creek Starner Bridge ReplacementPME | Old Seward Hwy/Huffman Rd Area Local Road Rehab | PME |
| Parking Lot Upgrades PBX Phone System Life Cycle Management IT Pedestrian Safety and Rehab Annual Program PME Performing Arts Center Upgrades MO Peters Creek Starner Bridge Replacement PR PR IT PME | Old Seward Hwy/Int'l Airport Rd Area Storm Reconstruction | PME |
| PBX Phone System Life Cycle Management IT Pedestrian Safety and Rehab Annual Program PME Performing Arts Center Upgrades MO Peters Creek Starner Bridge Replacement PME | Opal Dr Road and Drainage Rehab | PME |
| Pedestrian Safety and Rehab Annual Program PME Performing Arts Center Upgrades MO Peters Creek Starner Bridge Replacement PME | Parking Lot Upgrades | PR |
| Performing Arts Center Upgrades MO Peters Creek Starner Bridge Replacement PME | PBX Phone System Life Cycle Management | IT |
| Peters Creek Starner Bridge Replacement PME | Pedestrian Safety and Rehab Annual Program | PME |
| • | Performing Arts Center Upgrades | MO |
| Peters Creek/Marianna Koehler - Parking rehabilitation PR | Peters Creek Starner Bridge Replacement | PME |
| | Peters Creek/Marianna Koehler - Parking rehabilitation | PR |

| Project | Department |
|--|------------|
| Playground Development - All-Inclusive | PR |
| Pleasant Valley Subdivision Area Road and Drainage Rehab | PME |
| Pool Filtration System | MO |
| Porcupine Building Roof Replacement | MO |
| Porcupine Trail Rd at Rabbit Creek Bridge Replacement | PME |
| Potter Valley Rd Surface Rehab - Old Seward Hwy to Greece Dr | PME |
| Providence Dr Surface Rehab - Lake Otis Pkwy to Elmore Rd | PME |
| Public Health Facility Replacement FF&E | HD |
| Queensgate Subdivision Area Road Reconstruction | PME |
| Quinhagak St Upgrade - E Dowling Rd to Askeland Dr | PME |
| Railroad Overpass Rehabilitation at W Northern Lights Blvd and E 76th Ave | PME |
| Records Management Storage | IT |
| Recycled Asphalt Pavement (RAP) and Subbase Rehabilitation | PME |
| Reeve Blvd Street Maintenance Facility | MO |
| Regal Mountain Dr Area Reconstruction | PME |
| Reka Dr Southside Separated Pedestrian Facility and Storm Drain Replacement - Bragaw St to Pine St | PME |
| Replace Glacier City Hall and Little Bears Facilities - Girdwood | MO |
| Road and Storm Drain Improvements Annual Program | PME |
| Rogers Park Elementary School Overpass Replacement | PME |
| Russian Jack Springs Park Safety and ADA Improvements | PR |
| SAP Governance, Risk, and Compliance | IT |
| SAP Infrastructure Development | IT |
| SAP Test Data Migration Server | IT |
| School Zone Safety | TR |
| Security Cameras | PR |
| Security Fencing at Old ANMC Hospital Property | MO |
| Security Hardware and Software Refresh | IT |
| Senate District H Residential Pavement Rehabilitation | PME |
| Senate District I Residential Pavement Rehabilitation | PME |
| Senate District J Residential Pavement Rehabilitation | PME |
| Senate District K Residential Pavement Rehabilitation | PME |
| Senate District L Residential Pavement Rehabilitation | PME |
| Senate District M Residential Pavement Rehabilitation | PME |
| Server and Storage Hardware and Software Life Cycle Management | IT |
| Shop Expansion | FD |
| Silver Spruce Dr Area Drainage | PME |
| Small Boat Harbor Access Rd Upgrade - Ship Creek to Small Boat Harbor | PME |
| Sound Barrier/Retaining Wall Replacement | PME |
| South Addition Sidewalk Rehab | PME |
| | |

| Project | Department |
|--|------------|
| South Anchorage - Library Materials Dispenser | LIB |
| South Anchorage Sports Park, Phase III, Construction of Bike Park | PR |
| Southcentral Law Enforcement Tactical Range Academic Facility | PD |
| Spenard Area Railroad Crossing Pedestrian Safety Improvements | PME |
| Spenard Recreation Center Improvements | PR |
| Sperstad Subdivision Area Road Reconstruction | PME |
| Spinnaker Dr Area Storm Drain Improvements | PME |
| Spruce St Upgrade/Extension - Dowling Rd to 68th Ave | PME |
| Stairway Replacement - Saturday Market to ARR Depot | PME |
| Storck Park Winter Use Trail Improvements | PR |
| Storm Drain Condition Assessment and Rehabilitation Program | PME |
| Sullivan Arena Facility Upgrades | MO |
| Support Equipment | PT |
| Taku Park Improvements | PR |
| Tall Spruce/Whitehall/Crawford/Terry Resurfacing | PME |
| Tikishla Park | PR |
| Town Square Park - Pathway and Parking Rehabilitation | PR |
| Traffic Calming and Safety Improvements | TR |
| Transit Facility Rehab/Upgrades | PT |
| Transit Fleet Vehicle Replacement | PT |
| Tudor Centre Dr/Diplomacy Dr Area Resurfacing | PME |
| Turnagain St Upgrade - Northern Lights Blvd to 35th Ave | PME |
| Underground Contaminated Site Remediation | MO |
| University Lake Park | PR |
| Ure Park Improvements | PR |
| Voyles Blvd Safety Trail - South Peters Creek Exit to Homestead Rd | PME |
| W 13th Ave Retaining Wall Replacement at R St | PME |
| W 32nd and E 33rd Ave Upgrades - Arctic Blvd to Old Seward Hwy | PME |
| W Dimond Blvd Upgrade Phase II - Jodhpur Rd to Westpark Dr | PME |
| Waldron/Alpenhorn Surface Rehab - Brayton Dr to Lake Otis Pkwy | PME |
| Wentworth St Surface Rehab - Northwestern Ave to South End | PME |
| Whitney Dr Upgrade - North C St to Post Rd | PME |
| William B Lyons Park Playground Installation | PR |
| Wright St at E Tudor Rd Pedestrian Safety | PME |
| Zodiac Manor Subd Area Surface Rehab Phase 1 | PME |

2019 Capital Improvement Budget Fire Department

| Projects | Bonds | State | Federal | Other | Total |
|---|-------|-------|---------|-------|-------|
| Decontamination and Rehabilitation Vehicle | 350 | - | - | - | 350 |
| Fire Air Resources Equipment Replacement | 2,250 | - | - | 226 | 2,476 |
| Fire Ambulance Replacement | 700 | - | - | - | 700 |
| Fire Engine Replacement | 800 | - | - | - | 800 |
| Fire Lifepack 12 Cardiac Monitors the Lucas CPR Chest Compression Systems Replacement | 280 | - | - | - | 280 |
| Total | 4,380 | - | - | 226 | 4,606 |

2019 - 2024 Capital Improvement Program Fire Department

| Projects | Year | Bonds | State | Federal | Other | Total |
|---|-------|--------|-------|---------|-------|--------|
| Anchorage Fire | | | | | | |
| Decontamination and Rehabilitation Vehicle | 2019 | 350 | - | - | - | 350 |
| Fire Air Resources Equipment Replacement | 2019 | 2,250 | - | - | 226 | 2,476 |
| Fire Engine Replacement | 2019 | 800 | - | - | - | 800 |
| | 2020 | 2,500 | - | - | - | 2,500 |
| | 2021 | 1,600 | - | - | - | 1,600 |
| | 2022 | 800 | - | - | - | 800 |
| | 2023 | 800 | - | - | - | 800 |
| | 2024 | 1,600 | - | - | - | 1,600 |
| | _ | 8,100 | - | - | - | 8,100 |
| Fire Ladder Truck Replacement | 2020 | 1,400 | - | - | - | 1,400 |
| | 2022 | 1,400 | - | - | - | 1,400 |
| | _ | 2,800 | - | - | - | 2,800 |
| Fire Water Tender Replacement | 2021 | 425 | - | - | - | 425 |
| · | 2022 | 425 | - | - | - | 425 |
| | _ | 850 | - | - | - | 850 |
| HAZMAT Response Vehicle | 2023 | 1,000 | - | - | - | 1,000 |
| Shop Expansion | 2020 | 4,000 | - | - | - | 4,000 |
| Emergency Medical Services | | | | | | |
| Fire Ambulance Replacement | 2019 | 700 | - | - | - | 700 |
| · | 2020 | 700 | _ | - | - | 700 |
| | 2021 | 1,050 | _ | - | - | 1,050 |
| | 2022 | 700 | - | - | - | 700 |
| | 2023 | 1,050 | - | - | - | 1,050 |
| | 2024 | 700 | - | - | - | 700 |
| | _ | 4,900 | - | - | - | 4,900 |
| Fire Lifepack 12 Cardiac Monitors the Lucas CPR Chest Compression Systems Replacement | 2019 | 280 | - | - | - | 280 |
| | 2020 | 290 | - | - | - | 290 |
| | 2021 | 300 | - | - | - | 300 |
| | 2022 | 310 | - | - | - | 310 |
| | 2023 | 310 | - | - | - | 310 |
| | 2024 | 310 | | | | 310 |
| | _ | 1,800 | - | - | - | 1,800 |
| | Total | 26,050 | - | - | 226 | 26,276 |

Decontamination and Rehabilitation Vehicle

Project ID FD2019005 Department Fire

Project Type Replacement Start Date May 2019

Location End Date December 2020

Description

This project is to replace the Decontamination and Rehabilitation Vehicle in accordance with Anchorage Fire Department's (AFD) apparatus replacement schedule. The AFD has a replacement schedule that follows national standards for replacement of front line fire apparatus. Vehicles typically have a lifespan of 15 years or 150,000 miles. The Municipality is requesting funding to replace one (1) Decontamination and Rehabilitation Vehicle.

| | | 2019 | 2020 | 2021 | 2022 | 2023 | 2024 | Total |
|--------------------|--|------|------|------|------|------|------|-------|
| Revenue Sources | Fund | | | | | | | |
| Bond Sale Proceeds | 431100 - Anchorage Fire SA CIP Bond | 350 | - | - | - | - | - | 350 |
| Total (| (in thousands) | 350 | - | - | - | - | - | 350 |

Fire Air Resources Equipment Replacement

Project ID AFD2015001 Department Fire

Project Type Upgrade Start Date May 2017

Location Assembly: Areawide, HD 50: Anchorage **End Date** December 2018

Areawide, Community: Anchorage Fire

Service Area

Description

This project would replace the entire inventory of Self-Contained Breathing Apparatus (SCBAs) for Anchorage Fire Department (AFD) and replace the air compressors required to support the equipment. The AFD seeks SCBAs that provide reliable in-mask communications and comply with the current national standards. The AFD has \$226,000 that is intended as a contribution to the funding of this project.

| | | 2019 | 2020 | 2021 | 2022 | 2023 | 2024 | Total |
|-----------------------------------|---|-------|------|------|------|------|------|-------|
| Revenue Sources | Fund | | | , | | | | |
| Contributions from Other Funds | 431800 - Anchorage Fire SA CIP Contributions | 226 | - | - | - | - | - | 226 |
| Bond Sale Proceeds | 431100 - Anchorage Fire SA CIP Bond | 2,250 | - | - | - | - | - | 2,250 |
| Total (| (in thousands) | 2,476 | - | - | - | - | - | 2,476 |

Fire Ambulance Replacement

Project ID AFD07008 Department Fire

Project Type Replacement Start Date May 2018

Location Assembly: Areawide, HD 50: Anchorage End Date December 2018

Areawide, Community: Areawide

Description

Programmed replacement of Areawide Emergency Medical Service (EMS) Medical Intensive Care Unit (MICU) ambulances to provide basic and advanced life support services and transport patients throughout the Municipality of Anchorage. Replace MICU ambulances in accordance with the Anchorage Fire Department's (AFD) vehicle replacement plan. Ambulances are heavily used and incur high levels of mileage. Ambulances are replaced approximately every 7 years.

| | | 2019 | 2020 | 2021 | 2022 | 2023 | 2024 | Total |
|--------------------|---|------|------|-------|------|-------|------|-------|
| Revenue Sources | Fund | | | | | | | |
| Bond Sale Proceeds | 401100 - Areawide General CIP Bond | 700 | 700 | 1,050 | 700 | 1,050 | 700 | 4,900 |
| Total (| (in thousands) | 700 | 700 | 1,050 | 700 | 1,050 | 700 | 4,900 |

Fire Engine Replacement

Project ID AFD07011 Department Fire

Project Type Replacement Start Date May 2017

Location Assembly: Areawide, HD 50: Anchorage End Date December 2018

Areawide, Community: Anchorage Fire Service Area

. .

Description

This project is to replace Fire Engine(s) in accordance with Anchorage Fire Department's (AFD) apparatus replacement schedule. The AFD has a replacement schedule that follows national standards for replacement of front line fire apparatus. The Engine Company is the most common apparatus in the fleet and carries a pump, water tank, and fire hose. It responds to all types of emergencies including fires and medical emergencies. Engine Companies typically have a lifespan of 15 years or 150,000 miles. The Municipality is requesting funding to replace two (2) Engine Companies in 2019 and three (3) Engine Companies in 2021 that may include tools, equipment and fire hose.

| | | 2019 | 2020 | 2021 | 2022 | 2023 | 2024 | Total |
|--------------------|--|------|-------|-------|------|------|-------|-------|
| Revenue Sources | Fund | | | | | | | |
| Bond Sale Proceeds | 431100 - Anchorage Fire SA CIP Bond | 800 | 2,500 | 1,600 | 800 | 800 | 1,600 | 8,100 |
| Total (| (in thousands) | 800 | 2,500 | 1,600 | 800 | 800 | 1,600 | 8,100 |

Fire Ladder Truck Replacement

Project ID AFD07018 Department Fire

Project Type Replacement Start Date May 2018

Location Assembly: Areawide, HD 50: Anchorage End Date December 2018

Areawide, Community: Anchorage Fire

Service Area

Description

This project is to replace front line ladder truck companies in accordance the Anchorage Fire Department's (AFD) apparatus replacement schedule.

The AFD has a replacement schedule that follows national standards for replacement of front line fire apparatus. The truck company carries a ladder, pump and hose. It responds to all types of emergencies including fire and medical emergencies.

| | | 2019 | 2020 | 2021 | 2022 | 2023 | 2024 | Total |
|--------------------|--|------|-------|------|-------|------|------|-------|
| Revenue Sources | Fund | | | | | , | | |
| Bond Sale Proceeds | 431100 - Anchorage Fire SA CIP Bond | - | 1,400 | - | 1,400 | - | - | 2,800 |
| Total (| (in thousands) | - | 1,400 | - | 1,400 | - | - | 2,800 |

Fire Lifepack 12 Cardiac Monitors the Lucas CPR Chest Compression Systems Replacement

Project ID AFD07022 Department Fire

Project Type Replacement Start Date May 2018

Location Assembly: Areawide, HD 50: Anchorage End Date December 2021

Areawide, Community: Areawide

Description

Areawide Emergency Medical Service (EMS) replacement of five (5) LifePack 12 cardiac monitors with new upgraded units and five (5) Lucas Cardiopulmonary Resuscitation (CPR) Chest Compression Systems for the Anchorage Fire Department (AFD).

| | | 2019 | 2020 | 2021 | 2022 | 2023 | 2024 | Total |
|--------------------|---|------|------|------|------|------|------|-------|
| Revenue Sources | Fund | | | | | | | |
| Bond Sale Proceeds | 401100 - Areawide General CIP Bond | 280 | 290 | 300 | 310 | 310 | 310 | 1,800 |
| Total (| (in thousands) | 280 | 290 | 300 | 310 | 310 | 310 | 1,800 |

Fire Water Tender Replacement

Project ID AFD07023 Department Fire

Project Type Replacement Start Date May 2020

Location Assembly: Areawide, HD 50: Anchorage **End Date** December 2020

Areawide, Community: Anchorage Fire

Service Area

Description

This project is to replace water tenders. Water tenders are used to shuttle water to areas without fire hydrants.

| | | 2019 | 2020 | 2021 | 2022 | 2023 | 2024 | Total |
|--------------------|--|------|------|------|------|------|------|-------|
| Revenue Sources | Fund | | | | | | | |
| Bond Sale Proceeds | 431100 - Anchorage Fire SA CIP Bond | - | - | 425 | 425 | - | - | 850 |
| Total (| (in thousands) | - | - | 425 | 425 | - | - | 850 |

HAZMAT Response Vehicle

Project ID FD2019001 Department Fire

Project Type Replacement Start Date May 2023

Location End Date December 2024

Description

This project is to replace the hazardous materials (HAZMAT) Response Vehicle in accordance with Anchorage Fire Department's (AFD) apparatus replacement schedule. The AFD has a replacement schedule that follows national standards for replacement of front line fire apparatus. Front line Fire Apparatus typically have a lifespan of 20 years or 150,000 miles. The Municipality is requesting funding to replace one (1) HAZMAT Response Vehicle.

| | | 2019 | 2020 | 2021 | 2022 | 2023 | 2024 | Total |
|--------------------|--|------|------|------|------|-------|------|-------|
| Revenue Sources | Fund | | | | | | | |
| Bond Sale Proceeds | 431100 - Anchorage Fire SA CIP Bond | - | - | - | - | 1,000 | - | 1,000 |
| Total (| (in thousands) | - | - | - | - | 1,000 | - | 1,000 |

Shop Expansion

Project ID FD2019006 Department Fire

Project Type Improvement Start Date May 2020

Location End Date

Description

This would be an addition on to the existing shop, providing additional bays.

Comments

Need bays to enable us to work on large apparatus, for example the tiller. Would reduce the congestion of the shop so staff could be working on multiple units at a time.

| | | 2019 | 2020 | 2021 | 2022 | 2023 | 2024 | Total |
|--------------------|--|------|-------|------|------|------|------|-------|
| Revenue Sources | Fund | | | | | | | |
| Bond Sale Proceeds | 431100 - Anchorage Fire SA CIP Bond | - | 4,000 | - | - | - | - | 4,000 |
| Total (| (in thousands) | - | 4,000 | - | - | - | - | 4,000 |

2019 Capital Improvement Budget Health Department (in thousands)

| Projects | | Bonds | State | Federal | Other | Total |
|--|-------|-------|-------|---------|-------|-------|
| Anchorage Senior Center | | 2,222 | - | - | - | 2,222 |
| Animal Care and Control Facility Kennel Flooring Replacement | | - | - | - | 60 | 60 |
| Chugiak Senior Center | | 791 | - | - | - | 791 |
| | Total | 3,013 | - | - | 60 | 3,073 |

2019 - 2024 Capital Improvement Program Health Department

(in thousands)

| Projects | Year | Bonds | State | Federal | Other | Total |
|---|-------|-------|-------|---------|-------|-------|
| Health Department | | | | | | |
| Anchorage Senior Center | 2019 | 2,222 | - | - | - | 2,222 |
| Animal Care and Control Facility Kennel Flooring Replacement | 2019 | - | - | - | 60 | 60 |
| Chugiak Senior Center | 2019 | 791 | - | - | - | 791 |
| Public Health Facility Replacement FF&E | 2020 | 2,265 | - | - | - | 2,265 |
| | Total | 5,278 | - | - | 60 | 5,338 |

Anchorage Senior Center

Project ID HHS2019001 Department Health

Project TypeImprovementStart DateJanuary 2019LocationEnd DateDecember 2019

Description

This project will replace approximately 8,000 sqft of carpet within the senior center that with regular wear and tear has become a tripping hazard for seniors. The project includes renovation of the bathrooms to bring them to Americans with Disabilities Act (ADA) compliant. Includes compliance for commode height, railings, sink and door accessibility and flooring. The roof has reached its useful life and deterioration of the structure contributes to frequent roof leaks requiring repairs and patches. The aging roof and garage facility will be addressed during this project.

Facility renovations to include:

A continuation of a 2018 project that will cover 8,000 square feet in addition to the 16,000 square feet floor covering under the original project. #5 - Department priority with estimated cost \$127,000.

Bathrooms renovated in compliance with Americans with Disabilities Act (ADA). #7 - Department priority with estimated cost \$95,000.

Aging roof repair. #9 - Department priority. Estimated cost \$800,000.

New garage facility to replace aging facility. #11 - Department priority with estimated cost \$1,200,000.

| | | 2019 | 2020 | 2021 | 2022 | 2023 | 2024 | Total |
|--------------------|---|-------|------|------|------|------|------|-------|
| Revenue Sources | Fund | | | | | | | |
| Bond Sale Proceeds | 401100 - Areawide General CIP Bond | 2,222 | - | - | - | - | - | 2,222 |
| Total (| (in thousands) | 2,222 | - | - | - | - | - | 2,222 |

Animal Care and Control Facility Kennel Flooring Replacement

Project ID HHS2016017 Department Health

Project TypeRenovationStart DateJanuary 2019LocationAssembly: Areawide, Community:End DateDecember 2019

Areawide

Description

Complete flooring repair at the Anchorage Animal Care and Control Center located at 4711 Elmore Road, Anchorage, AK 99507.

Kennel floor is worn and peeling; repairs needed for sanitation and aesthetic purposes.

Comments

#2 - Department priority. Estimated cost \$60,000.

| | | 2019 | 2020 | 2021 | 2022 | 2023 | 2024 | Total |
|-----------------------------------|--|------|------|------|------|------|------|-------|
| Revenue Sources | Fund | | | | | | | |
| Contributions from Other Funds | 401800 - Areawide General CIP Contributions | 60 | - | - | - | - | - | 60 |
| Total | (in thousands) | 60 | - | - | - | - | - | 60 |

Chugiak Senior Center

Project ID HHS2019005 Department Health

Project TypeRehabilitationStart DateJanuary 2019LocationEnd DateDecember 2019

Description

Facility renovations to include;

Carpet replacement due to buckling and detaching creating safety concerns; includes both administrative and assisted living areas. #6 Department priority with estimated cost of \$130,000.

Parking lot repair, resurfacing, and paving gravel lot. #8 Department priority with estimated cost of \$216,000.

Covered carports for residents to address safety concerns. #10 Department priority with estimated cost of \$445,000.

| | | 2019 | 2020 | 2021 | 2022 | 2023 | 2024 | Total |
|--------------------|---|------|------|------|------|------|------|-------|
| Revenue Sources | Fund | | | | | | | |
| Bond Sale Proceeds | 401100 - Areawide General CIP Bond | 791 | - | - | - | - | - | 791 |
| Total (| (in thousands) | 791 | - | - | - | - | - | 791 |

Public Health Facility Replacement FF&E

Project ID HHS98001 Department Health

Project Type Upgrade Start Date February 2019

Areawide

Description

Location

The Municipality is seeking funding for the Furniture, Fixtures, and Equipment (FF&E) associated with the replacement of the 9th and L Street headquarters for the municipal Health & Human Services department (DHHS).

Comments

#1 - Department priority. Estimated cost \$2,265,000. The Municipality is actively taking steps to relocate the Department of Health and Human Services. The current timing and schedule of the relocation and development process recommends a request for bond funds in 2020. The existing facility was first built in 1960 as a three-story hospital and subsequently expanded to five floors. Currently, the facility houses the DHHS of the MOA, serving residents of Anchorage as a major health care clinic. The new building proposal involves redevelopment of the current DHHS location as well as development in the Tudor area. FF&E is not included in the cost of the DHHS facility replacement and must be funded separately.

Replacement of the facility is necessary because 1) the structure and its major systems have passed their useful life expectancy, resulting in high maintenance costs, 2) the configuration of the facility was not designed for its current use, resulting in inefficient use of space, and 3) non-friable asbestos exists throughout the building, creating a potential health hazard. FF&E is a critical for operations in the new facility.

| | | 2019 | 2020 | 2021 | 2022 | 2023 | 2024 | Total |
|--------------------|---|------|-------|------|------|------|------|-------|
| Revenue Sources | Fund | | | | | | | |
| Bond Sale Proceeds | 401100 - Areawide General CIP Bond | - | 2,265 | - | - | - | - | 2,265 |
| Total (| (in thousands) | - | 2,265 | - | - | - | - | 2,265 |

2019 Capital Improvement Budget Information Technology Department (in thousands)

| Projects | Bonds | State | Federal | Other | Total |
|---|-------|-------|---------|-------|-------|
| Application Services Hardware and Software | - | - | - | 67 | 67 |
| ASM and AFM Security Modules for F-5 | - | - | - | 97 | 97 |
| Database Infrastructure Replacement | - | - | - | 100 | 100 |
| Desktop Life Cycle Management | - | - | - | 20 | 20 |
| Network/Equipment Life Cycle Management | - | - | - | 300 | 300 |
| PBX Phone System Life Cycle Management | - | - | - | 75 | 75 |
| Records Management Storage | - | - | - | 225 | 225 |
| SAP Infrastructure Development | - | - | - | 350 | 350 |
| Security Hardware and Software Refresh | - | - | - | 500 | 500 |
| Server and Storage Hardware and Software Life Cycle | - | - | - | 403 | 403 |
| Management | | | | | |
| Total | - | - | - | 2,137 | 2,137 |

2019 - 2024 Capital Improvement Program Information Technology Department

(in thousands)

| Projects | Year | Bonds | State | Federal | Other | Total |
|---|------|-------|-------|---------|-------|-------|
| Infrastructure | | | | | | |
| Application Services Hardware and Software | 2019 | - | - | - | 67 | 67 |
| ASM and AFM Security Modules for F-5 | 2019 | - | - | - | 97 | 97 |
| Database Infrastructure Replacement | 2019 | - | - | - | 100 | 100 |
| | 2022 | - | - | - | 100 | 100 |
| | | - | - | - | 200 | 200 |
| Desktop Life Cycle Management | 2019 | - | - | - | 20 | 20 |
| | 2020 | - | - | - | 20 | 20 |
| | 2021 | - | - | - | 20 | 20 |
| | 2022 | - | - | - | 20 | 20 |
| | 2023 | - | - | - | 20 | 20 |
| | 2024 | - | - | - | 20 | 20 |
| | | - | - | - | 120 | 120 |
| Enterprise SIEM Event Logging and Correlation | 2020 | - | - | - | 50 | 50 |
| | 2021 | _ | - | _ | 50 | 50 |
| | 2022 | _ | - | _ | 50 | 50 |
| | 2023 | - | - | - | 50 | 50 |
| | 2024 | - | - | - | 50 | 50 |
| | _ | - | - | - | 250 | 250 |
| Network/Equipment Life Cycle Management | 2019 | - | - | - | 300 | 300 |
| • | 2020 | _ | - | _ | 300 | 300 |
| | 2021 | - | - | - | 300 | 300 |
| | 2022 | - | - | - | 300 | 300 |
| | 2023 | - | - | - | 300 | 300 |
| | 2024 | - | - | - | 300 | 300 |
| | | - | - | - | 1,800 | 1,800 |
| PBX Phone System Life Cycle Management | 2019 | - | - | - | 75 | 75 |
| _ | 2020 | - | - | - | 75 | 75 |
| | 2021 | _ | - | _ | 75 | 75 |
| | 2022 | - | - | - | 75 | 75 |
| | 2023 | - | - | - | 75 | 75 |
| | 2024 | - | - | - | 75 | 75 |
| | _ | - | - | - | 450 | 450 |
| Records Management Storage | 2019 | - | - | - | 225 | 225 |

2019 - 2024 Capital Improvement Program Information Technology Department

(in thousands)

| Projects | Year | Bonds | State | Federal | Other | Total |
|--|-------|-------|-------|---------|-------|-------|
| SAP Governance, Risk, and Compliance | 2020 | - | - | - | 523 | 523 |
| SAP Infrastructure Development | 2019 | - | - | - | 350 | 350 |
| SAP Test Data Migration Server | 2020 | - | - | - | 910 | 910 |
| Security Hardware and Software Refresh | 2019 | - | - | - | 500 | 500 |
| | 2020 | - | - | - | 50 | 50 |
| | 2021 | - | - | - | 50 | 50 |
| | 2022 | - | - | - | 50 | 50 |
| | 2023 | - | - | - | 50 | 50 |
| | 2024 | - | - | - | 50 | 50 |
| | _ | - | - | - | 750 | 750 |
| Server and Storage Hardware and Software Life Cycle Management | 2019 | - | - | - | 403 | 403 |
| | 2020 | - | - | - | 200 | 200 |
| | 2021 | - | - | - | 200 | 200 |
| | 2022 | - | - | - | 200 | 200 |
| | 2023 | - | - | - | 200 | 200 |
| | 2024 | - | - | - | 200 | 200 |
| | | - | - | - | 1,403 | 1,403 |
| | Total | - | - | - | 7,145 | 7,145 |

Application Services Hardware and Software

Project ID IT2019009 Department Information Technology

Project TypeITStart DateSeptember 2019LocationEnd DateDecember 2019

Description

Application Services hardware and software licenses for laserfiche server, database migration server, and mobile devices for application testing (includes \$12K in the capital project for professional services support).

| | | 2019 | 2020 | 2021 | 2022 | 2023 | 2024 | Total |
|-------------------------------|---------------------------------------|------|------|------|------|------|------|-------|
| Revenue Sources | Fund | , | | 1 | | , | , | |
| Internal Charges to Others | 607800 - Information Technology | 67 | - | - | - | - | - | 67 |
| Total | (in thousands) | 67 | - | • | • | • | • | 67 |
| O & M Costs | | | | | | | | |
| Computer HW Maint | (MOA/AWWU) | 8 | 8 | 8 | 8 | 8 | 8 | 48 |
| Depreciation | | 7 | 13 | 13 | 13 | 13 | 8 | 67 |
| Total | (in thousands) | 15 | 21 | 21 | 21 | 21 | 16 | 115 |

ASM and AFM Security Modules for F-5

Project ID IT2019001 Department Information Technology

Project TypeITStart DateMarch 2019LocationEnd DateJuly 2019

Description

Application Security Manager (ASM) and Advanced Firewall Manager (AFM)

This project is to purchase and implement ASM and AFM modules for two F5 BIG-IP Application Delivery Controllers (ADC). The ASM and AFM modules work together to protect against and mitigate Internet security threats to applications being delivered through the ADC. Not acquiring and implementing these modules would leave applications delivered through the F5 BIG-IP less secure, and would impact plans to re-architect delivery and security of public facing web applications.

| | | 2019 | 2020 | 2021 | 2022 | 2023 | 2024 | Total |
|-------------------------------|---------------------------------------|------|------|------|------|------|------|-------|
| Revenue Sources | Fund | | | | | | | |
| Internal Charges to Others | 607800 - Information Technology | 97 | - | - | - | - | - | 97 |
| Total | (in thousands) | 97 | - | - | - | - | - | 97 |
| | | | | | | | | |
| O & M Costs | | | | | | | | |
| LT Contracts Pay Int | | 1 | 1 | 1 | 1 | 1 | 1 | 6 |
| Computer SW Maint | (MOA/AWWU) | 13 | 13 | 13 | 13 | 13 | 13 | 78 |
| Depreciation | | 6 | 19 | 19 | 19 | 19 | 15 | 97 |
| Total | (in thousands) | 20 | 33 | 33 | 33 | 33 | 29 | 181 |

Database Infrastructure Replacement

Project ID IT2019005 Department Information Technology

Project TypeITStart DateApril 2019LocationEnd DateJuly 2019

Description

Database Infrastructure Replacement - Scheduled infrastructure refresh as equipment ages. These are servers specific to Oracle and structured query language (SQL) database.

| | | 2019 | 2020 | 2021 | 2022 | 2023 | 2024 | Total |
|-------------------------------|---------------------------------------|------|------|------|------|------|------|-------|
| Revenue Sources | Fund | , | , | 1 | , | | 1 | |
| Internal Charges to Others | 607800 - Information Technology | 100 | - | - | 100 | - | - | 200 |
| Total | (in thousands) | 100 | • | • | 100 | • | • | 200 |
| O & M Costs | | | | | | | | |
| Depreciation | | 5 | 20 | 20 | 25 | 40 | 35 | 145 |
| LT Contracts Pay Int | | - | 1 | 1 | 1 | 1 | 1 | 5 |
| Computer HW Maint | (MOA/AWWU) | 20 | 20 | 20 | 20 | 20 | 20 | 120 |
| Total | (in thousands) | 25 | 41 | 41 | 46 | 61 | 56 | 270 |

Desktop Life Cycle Management

Project ID IT2019002 Department Information Technology

Project Type IT Start Date July 2019

Location End Date October 2019

Description

To purchase new desktop/laptop computers to replace existing Information Technology Department computers that have reached end of life. Desktops will have a 5-year lifespan and laptops a 3-year lifespan.

| | | 2019 | 2020 | 2021 | 2022 | 2023 | 2024 | Total |
|-------------------------------|---------------------------------------|------|------|------|------|------|------|-------|
| Revenue Sources | Fund | | | , | | ' | , | _ |
| Internal Charges to Others | 607800 - Information Technology | 20 | 20 | 20 | 20 | 20 | 20 | 120 |
| Total | (in thousands) | 20 | 20 | 20 | 20 | 20 | 20 | 120 |
| O & M Costs | | | | | | | | |
| Depreciation | | 2 | 6 | 10 | 14 | 18 | 20 | 70 |
| LT Contracts Pay Int | | - | 2 | 2 | 2 | 2 | 2 | 10 |
| Total | (in thousands) | 2 | 8 | 12 | 16 | 20 | 22 | 80 |

Enterprise SIEM Event Logging and Correlation

Project ID IT2019004 Department Information Technology

Project TypeITStart DateMarch 2019LocationEnd DateOctober 2019

Description

Enterprise Security Information and Event Management (SIEM) Event Logging and Correlation.

Provide proactive replacement and upgrades to keep MOA current with changes to the infrastructure. This software tracks and alerts on MOA abnormalities that take place all across the MOA wide network. This is a proactive tool to provide a health check on equipment by providing a single source reporting system. (This project shifted from 2018 Capital budget plan)

| | | 2019 | 2020 | 2021 | 2022 | 2023 | 2024 | Total |
|----------------------------|---------------------------------------|------|------|------|------|------|------|-------|
| Revenue Sources | Fund | | | | | | | |
| Internal Charges to Others | 607800 - Information Technology | - | 50 | 50 | 50 | 50 | 50 | 250 |
| Total | (in thousands) | - | 50 | 50 | 50 | 50 | 50 | 250 |
| O & M Costs | | | | | | | | |
| Computer SW Maint | (MOA/AWWU) | 80 | 80 | 80 | 80 | 80 | 80 | 480 |
| LT Contracts Pay Int | | 1 | 2 | 2 | 2 | 2 | 2 | 11 |
| Straight Time Labor | | 78 | 82 | 86 | 91 | 95 | 100 | 532 |
| Depreciation | | 20 | 85 | 95 | 105 | 115 | 105 | 525 |
| Total | (in thousands) | 179 | 249 | 263 | 278 | 292 | 287 | 1,548 |

Network/Equipment Life Cycle Management

Project ID IT2019006 Department Information Technology

Project TypeITStart DateMarch 2019LocationEnd DateOctober 2019

Description

Network Life Cycle Replacement - To replace outdated Enterprise infrastructure no longer supported by the manufacturer. Proactive approach to avoid network failures due to out dated equipment. Budget will be allocated towards Emergency Operations Control; Dept of Health & Human Services; City Hall Network; and Network Infrastructure and Power Distribution Units. (Maintenance for Smartnet)

| | | 2019 | 2020 | 2021 | 2022 | 2023 | 2024 | Total |
|-------------------------------|---------------------------------------|------|------|------|------|------|------|-------|
| Revenue Sources | Fund | | | | | | | |
| Internal Charges to Others | 607800 - Information Technology | 300 | 300 | 300 | 300 | 300 | 300 | 1,800 |
| Total | (in thousands) | 300 | 300 | 300 | 300 | 300 | 300 | 1,800 |
| O & M Costs | | | | | | | | |
| Computer HW Maint | (MOA/AWWU) | 60 | 60 | 60 | 60 | 60 | 60 | 360 |
| Depreciation | | 15 | 75 | 135 | 195 | 255 | 300 | 975 |
| LT Contracts Pay Int | | - | 2 | 2 | 2 | 2 | 2 | 10 |
| Total | (in thousands) | 75 | 137 | 197 | 257 | 317 | 362 | 1,345 |

PBX Phone System Life Cycle Management

Project ID IT2019007 Department Information Technology

Project TypeITStart DateMarch 2019LocationEnd DateOctober 2019

Description

Private Branch Exchange (PBX) Phone System Life Cycle Management

Continue the transition from the aging on-premise PBX phone architecture to current technology using a cloud and on-premise environment. This will replace aged headsets and purchase new licenses and voice gateways as needed.

| | | 2019 | 2020 | 2021 | 2022 | 2023 | 2024 | Total |
|----------------------------|---------------------------------------|------|------|------|------|------|------|-------|
| Revenue Sources | Fund | | | | | | | |
| Internal Charges to Others | 607800 - Information Technology | 75 | 75 | 75 | 75 | 75 | 75 | 450 |
| Total | (in thousands) | 75 | 75 | 75 | 75 | 75 | 75 | 450 |
| O & M Costs | | | | | | | | |
| Depreciation | | 7 | 22 | 37 | 52 | 67 | 75 | 260 |
| Computer HW Maint | (MOA/AWWU) | 15 | 15 | 15 | 15 | 15 | 15 | 90 |
| Total | (in thousands) | 22 | 37 | 52 | 67 | 82 | 90 | 350 |

Records Management Storage

Project ID IT2019013 Department Information Technology

Project Type IT Start Date July 2019

Location End Date September 2019

Description

Implement an electronic records management system to enable compliance with Municipal code for management, retention, and destruction of electronic records.

| | | 2019 | 2020 | 2021 | 2022 | 2023 | 2024 | Total |
|-------------------------------|---------------------------------------|------|------|------|------|------|------|-------|
| Revenue Sources | Fund | | ' | | | | " | |
| Internal Charges to Others | 607800 - Information Technology | 225 | - | - | - | - | - | 225 |
| Total | (in thousands) | 225 | - | - | • | - | _ | 225 |
| O & M Costs | | | | | | | | |
| Depreciation | | 22 | 45 | 45 | 45 | 45 | 23 | 225 |
| Computer SW Maint | (MOA/AWWU) | 45 | 45 | 45 | 45 | 45 | 45 | 270 |
| Total | (in thousands) | 67 | 90 | 90 | 90 | 90 | 68 | 495 |

SAP Governance, Risk, and Compliance

Project ID IT2019011 Department Information Technology

Project TypeITStart DateJuly 2020LocationEnd DateOctober 2020

Description

Governance, Risk, and Compliance (GRC)

MOA purchased only a trial version of SAP's GRC. GRC monitors and controls who has access to what within our organization, both in the cloud and on premise. It monitors risk level based on the municipality's risk appetite. Allows for management of regulatory and compliance policies/procedures. (Includes \$175K in the capital project for professional service support).

| | | 2019 | 2020 | 2021 | 2022 | 2023 | 2024 | Total |
|-------------------------------|---------------------------------------|------|------|------|------|------|------|-------|
| Revenue Sources | Fund | | | | | | | |
| Internal Charges to Others | 607800 - Information Technology | - | 523 | - | - | - | - | 523 |
| Total | (in thousands) | - | 523 | - | - | - | - | 523 |
| O & M Costs | | | | | | | | |
| Computer SW Maint | (MOA/AWWU) | - | 77 | 77 | 77 | 77 | 77 | 385 |
| LT Contracts Pay Int | | - | 1 | 3 | 3 | 3 | 3 | 13 |
| Depreciation | | - | 53 | 105 | 105 | 105 | 105 | 473 |
| Total | (in thousands) | - | 131 | 185 | 185 | 185 | 185 | 871 |

SAP Infrastructure Development

Project ID IT2019010 Department Information Technology

Project TypeITStart DateApril 2019LocationEnd DateJune 2019

Description

Provide an infrastructure environment to move SAP operations from the HEC environment to on-premise. Purchase of servers, backup virtualization, and specialized storage will allow MOA to reduce SAP operating costs by moving the SAP operation in-house and off the SAP sponsored HEC.

| | | 2019 | 2020 | 2021 | 2022 | 2023 | 2024 | Total |
|-------------------------------|---------------------------------------|------|------|------|------|------|------|-------|
| Revenue Sources | Fund | | | | | | | |
| Internal Charges to Others | 607800 - Information Technology | 350 | - | - | - | - | - | 350 |
| Total | (in thousands) | 350 | - | - | • | - | - | 350 |
| O & M Costs | | | | | | | | |
| Depreciation | | 35 | 70 | 70 | 70 | 70 | 35 | 350 |
| LT Contracts Pay Int | | 1 | 2 | 2 | 2 | 2 | 2 | 11 |
| Computer SW Maint | (MOA/AWWU) | 70 | 70 | 70 | 70 | 70 | 70 | 420 |
| Total | (in thousands) | 106 | 142 | 142 | 142 | 142 | 107 | 781 |

SAP Test Data Migration Server

Project ID IT2019012 Department Information Technology

Project Type IT Start Date July 2019

Location End Date September 2019

Description

SAP Test Data Migration Server (TDMS).

This was not implemented before the SAP project completed. Provides data slicing and management, shell creation, data scrambling, and system landscape management. (Includes \$160K in the capital project for professional services support).

| | | 2019 | 2020 | 2021 | 2022 | 2023 | 2024 | Total |
|-------------------------------|---------------------------------------|------|------|------|------|------|------|-------|
| Revenue Sources | Fund | , | | | , | | | |
| Internal Charges to Others | 607800 - Information Technology | - | 910 | - | - | - | - | 910 |
| Total | (in thousands) | | 910 | - | - | - | - | 910 |
| O & M Costs | | | | | | | | |
| Depreciation | | - | 46 | 182 | 182 | 182 | 182 | 774 |
| Computer HW Maint | (MOA/AWWU) | - | 165 | 165 | 165 | 165 | 165 | 825 |
| LT Contracts Pay Int | : | - | 1 | 5 | 5 | 5 | 5 | 21 |
| Total | (in thousands) | - | 212 | 352 | 352 | 352 | 352 | 1,620 |

Security Hardware and Software Refresh

Project ID IT2019003 Department Information Technology

Project TypeITStart DateMarch 2019LocationEnd DateOctober 2019

Description

This will handle a more exposed/shared environment creating a greater challenge for security. Upgrade replaces outdated enterprise firewalls and other security appliances and software no longer supported by the manufacturer. Proactive approach to avoid security failures due to out dated equipment and to include firewalls, intrusion detection, intrusion prevention for the F5 and DMZ. Budget will be allocated towards external access to MOA network. Security infrastructure supports constituent access to MOA data, technical access from MOA technical staff, 3rd party interfaces that include connectivity to the State of Alaska, and 3rd party contractors such as SAP application support, etc.

| | | 2019 | 2020 | 2021 | 2022 | 2023 | 2024 | Total |
|-------------------------------|---------------------------------------|------|------|------|------|------|------|-------|
| Revenue Sources | Fund | | | | | | | |
| Internal Charges to Others | 607800 - Information Technology | 500 | 50 | 50 | 50 | 50 | 50 | 750 |
| Total | (in thousands) | 500 | 50 | 50 | 50 | 50 | 50 | 750 |
| | | | | | | | | |
| O & M Costs | | | | | | | | |
| Computer HW Maint | (MOA/AWWU) | 100 | 100 | 100 | 100 | 100 | 100 | 600 |
| LT Contracts Pay Int | | 1 | 3 | 3 | 3 | 3 | 3 | 16 |
| Depreciation | | 25 | 105 | 115 | 125 | 135 | 120 | 625 |
| Total | (in thousands) | 126 | 208 | 218 | 228 | 238 | 223 | 1,241 |

Server and Storage Hardware and Software Life Cycle Management

Project ID IT2019008 Department Information Technology

Project TypeITStart DateMarch 2019LocationEnd DateOctober 2019

Description

Replace outdated server and aging storage hardware and software. Server hardware is refreshed every 5 years. Additional storage is needed to meet growing storage demands for back-up and recovery capacity. This includes software licenses for virtualization, back up, and recovery. (Maintenance for VmWare hardware and software and Veeam software).

| Version 2019 Approved | Ver | sion | 2019 | αA | proved |
|-----------------------|-----|------|------|----|--------|
|-----------------------|-----|------|------|----|--------|

| | | 2019 | 2020 | 2021 | 2022 | 2023 | 2024 | Total |
|-------------------------------|---------------------------------------|------|------|------|------|------|------|-------|
| Revenue Sources | Fund | | | | | | | |
| Internal Charges to Others | 607800 - Information Technology | 403 | 200 | 200 | 200 | 200 | 200 | 1,403 |
| Total | (in thousands) | 403 | 200 | 200 | 200 | 200 | 200 | 1,403 |
| O & M Costs | | | | | | | | |
| Depreciation | | 41 | 100 | 140 | 180 | 220 | 222 | 903 |
| LT Contracts Pay Int | | 1 | 3 | 3 | 3 | 3 | 3 | 16 |
| Computer HW Maint | (MOA/AWWU) | 150 | 150 | 150 | 150 | 150 | 150 | 900 |
| Total | (in thousands) | 192 | 253 | 293 | 333 | 373 | 375 | 1,819 |

2019 Capital Improvement Budget Library Department

(in thousands)

| Projects | Bonds | State | Federal | Other | Total |
|--|-------|-------|---------|-------|-------|
| Downtown Library | _ | 2,300 | - | - | 2,300 |
| Girdwood Library - Rehabilitation and Upgrades (for 10 Year Anniversary) | 135 | - | - | - | 135 |
| Loussac Library - Elevator Modernization | 950 | - | - | - | 950 |
| Mountain View Library - Safety Rehabilitation and Upgrades (for 10 Year Anniversary) | 75 | - | - | - | 75 |
| Total | 1,160 | 2,300 | _ | - | 3,460 |

2019 - 2024 Capital Improvement Program Library Department

(in thousands)

| Projects | Year | Bonds | State | Federal | Other | Total |
|--|-------|-------|-------|---------|--------|--------|
| Libraries | | | | | | |
| Downtown Library | 2019 | - | 2,300 | - | - | 2,300 |
| Girdwood Library - Rehabilitation and Upgrades (for 10 Year Anniversary) | 2019 | 135 | - | - | - | 135 |
| Loussac Library - Elevator Modernization | 2019 | 950 | - | - | - | 950 |
| Loussac Library Phase Two | 2020 | - | 1,000 | - | - | 1,000 |
| | 2021 | 5,000 | - | - | 5,000 | 10,000 |
| | 2022 | - | - | - | 30,000 | 30,000 |
| | _ | 5,000 | 1,000 | - | 35,000 | 41,000 |
| Mountain View Library - Safety Rehabilitation and Upgrades (for 10 Year Anniversary) | 2019 | 75 | - | - | - | 75 |
| | 2020 | 1,000 | 1,500 | - | - | 2,500 |
| | _ | 1,075 | 1,500 | - | - | 2,575 |
| Muldoon Library Tenant Improvement at New Location | 2020 | 800 | - | - | - | 800 |
| South Anchorage - Library Materials Dispenser | 2020 | 250 | - | - | - | 250 |
| | Total | 8,210 | 4,800 | - | 35,000 | 48,010 |

Downtown Library

Project ID LIB2019003 Department Library

Project Type New Start Date June 2019

Location End Date December 2019

Description

This state capital grant will be matched with private donations to fund a Downtown Library capital costs, which are estimated to be \$2M to purchase, renovate and furnish a space for the library. To fund the capital needs for a new 4,000 sqft downtown library to coincide with a private campaign to raise a \$12M endowment to support 100% of library operations in perpetuity (\$10M in-hand currently). A Downtown Library facility annual operations would be approximately \$500,000/year to operate a 4,000 SF facility for 39 hours/week. This cost covers three (3) full-time and one (1) part-time staff, municipal overhead (IGCs) and annual maintenance costs for materials, technology, security and facility upkeep. In order to fully fund 100% of library operations in perpetuity the Anchorage Library Foundation (ALF) estimates that it needs an endowment of \$12.5M with an annual 4% distribution to generate \$500,000/year. The Library Foundation is calculating that a modest 4% distribution rate will allow the fund to grow and keep up with the Downtown Library's increasing operating costs over time. The Foundation currently has \$10M through a trust and its own funds to go toward the endowment. They will begin a private fundraising campaign in 2019 for \$2.5M to bring the endowment to the amount needed to fund operations through perpetuity.

Comments

The Anchorage Public Library and Anchorage Library Foundation are working to establish a downtown library, which has the potential to play an important role in the revitalization of downtown and could serve as an anchor tenant for a multiuse development. This project is made possible by a generous \$9M bequest from Janet and John Goetz, long-time downtown residents who had a vision to establish a walkable library to serve the diverse needs of downtown residents, workers and visitors. The Anchorage Library Foundation has 75% of the funding needed to purchase and construct a 4,000 sqft library and pay for ALL library operations. The Municipality seeks \$2.3M from the State of Alaska for capital needs and the Anchorage Library Foundation would raise an additional \$2M in private support to go toward the existing \$10M endowment that would pay for library operations in perpetuity.

| | | 2019 | 2020 | 2021 | 2022 | 2023 | 2024 | Total |
|-----------------------------|--------------------------|-------|------|------|------|------|------|-------|
| Revenue Sources | Fund | | | | | | | |
| SOA Grant Revenue-Direct | 231900 - State Grants | 2,300 | - | - | - | - | - | 2,300 |
| Total | (in thousands) | 2,300 | - | - | - | - | - | 2,300 |

Girdwood Library - Rehabilitation and Upgrades (for 10 Year Anniversary)

Project IDLIB2018004DepartmentLibraryProject TypeRehabilitationStart DateJune 2019

Location Assembly: Section 6, Seats J & K, 28-N: **End Date** December 2019

South

Description

To conduct building system repairs and updates needed after ten years of operations. This project will primarily address an engineering study for the heating, ventilation, and air conditioning (HVAC) system that blows cold air and debris into the library (\$10K) and to make recommended repairs (\$125K).

Comments

The Gerrish (Girdwood) Library is a popular and vital community resource. As one of the few public institutions in the community, it is a lifeline for residents, providing resources that are otherwise only accessible in Anchorage. It also serves as a center for civic life in Girdwood. This bond will help the Girdwood Library respond to customer complaints of cold air and debris that blows into the children's area through the HVAC. Additionally, after over ten years of use, the building is in need of upgrades to surfaces, furniture, and equipment. This critical infusion of upgrades at the ten-year mark will extend the life of this valuable community asset.

A note about matching funds: the municipal budget does provide overall maintenance for the Gerrish (Girdwood) Library as well as the Library's Facility Manager and they have improved what they could on the design and this system.

| | | 2019 | 2020 | 2021 | 2022 | 2023 | 2024 | Total |
|--------------------|---|------|------|------|------|------|------|-------|
| Revenue Sources | Fund | | | | | | | |
| Bond Sale Proceeds | 401100 - Areawide General CIP Bond | 135 | - | - | - | - | - | 135 |
| Total (| (in thousands) | 135 | - | - | - | - | _ | 135 |

Loussac Library - Elevator Modernization

 Project ID
 LIB2019004
 Department
 Library

 Project Type
 Replacement
 Start Date
 June 2019

Location End Date December 2020

Description

This project is to modernize the four original elevators at Loussac Library, including replacement of shafts and other parts and updating to new code requirements. The current elevators are 32-years old and were manufactured by a company that has been out of business for the past twenty years. The company was bought out and the new company discontinued support for these models five years ago, which means that when a part breaks, a replacement has to be purchased on the secondary market or fabricated to fit. This results in longer out-of-service times and increased maintenance costs. The elevators are at their end of life and if planned modernization is not completed in the next few years, the Municipality risks having to do an expensive and lengthy emergency upgrades.

Comments

The Z.J. Loussac Library is one of Anchorage's premier cultural institutions, completed in 1986 as part of the "Project 80s" investment in public facilities. In commemoration of the 25th Anniversary of the Loussac, the Municipality launched a once-in-a-generation renewal of this vital and beloved Anchorage institution.

The first phase of the 2011 Loussac Library Master Plan--a renovation of the entrance and ground floor--was completed in 2017, but more work remains to be done. The Municipality and the Anchorage Library Foundation are preparing to launch a second and final phase to renovate the remaining portions of the building and address critical building and safety system upgrades.

However, this large-scale project is still several years off and in the meantime and currently there are several safety issues that need to be addressed. The elevators are the most urgent need.

| Version | 2019 | Approved |
|---------|------|----------|
|---------|------|----------|

| | | 2019 | 2020 | 2021 | 2022 | 2023 | 2024 | Total |
|--------------------|---|------|------|------|------|------|------|-------|
| Revenue Sources | Fund | | | | | | | |
| Bond Sale Proceeds | 401100 - Areawide General CIP Bond | 950 | - | - | - | - | - | 950 |
| Total (| (in thousands) | 950 | - | - | - | - | - | 950 |

Loussac Library Phase Two

Project ID LIB2017003 Department Library

Project TypeRehabilitationStart DateJanuary 2020

Location Assembly: Areawide, Community: End Date December 2021

Various

Description

Construction for Phase 2 of the Loussac Renewal.

Comments

The Z.J. Loussac Library is one of Anchorage's premier cultural institutions, completed in 1986 as part of the "Project 80s" investment in public facilities. In commemoration of the 25th Anniversary of the Loussac, the Municipality launched a once-in-a-generation renewal of this vital and beloved Anchorage institution. The Loussac Library Master Plan of 2011--produced by a team of architects, engineers and library experts--laid out a complete plan to address building deficiencies, improve building systems, and bring the facility up-to-date to respond to today's community needs.

The first phase of the Master Plan--a renovation of the entrance and ground floor--was completed in 2017, but more work remains to be done. Specific project tasks to be addressed in a second and final renovation include:

- Seismic upgrades
- · Energy efficiency improvements
- ADA upgrades
- · Building system upgrades/repairs
- Life safety upgrades
- Renovations to public spaces on the 4th floor and children's area to respond to community demand for education and workforce development programs
- New furnishings, carpet and signage to match the new spaces
- · Interior and exterior refinishing

The Municipality and the Anchorage Library Foundation are working with private funders to secure a grant to match the Municipal bond.

We are working with Rasmuson to secure a \$5M grant for Phase 2 which will be dependent upon passing a future \$5M MOA bond. The 2020 state legislative request for \$1M is for design funds that will allow us to move quickly on the project once construction funds are obtained.

| | | 2019 | 2020 | 2021 | 2022 | 2023 | 2024 | Total |
|-----------------------------|--|------|-------|--------|--------|------|------|--------|
| Revenue Sources | Fund | | | | , | , | | |
| Restricted Contributions | 401800 - Areawide General CIP Contributions | - | - | 5,000 | 30,000 | - | - | 35,000 |
| SOA Grant Revenue-Direct | 401900 - Areawide General CIP Grant | - | 1,000 | - | - | - | - | 1,000 |
| Bond Sale Proceeds | 401100 - Areawide General CIP Bond | - | - | 5,000 | - | - | - | 5,000 |
| Total (| (in thousands) | - | 1,000 | 10,000 | 30,000 | - | - | 41,000 |

Loussac Library Phase Two

O & M Costs

| Contr To Other Funds | - | 500 | 500 | 500 | 500 | - | 2,000 |
|----------------------|---|-----|-----|-----|-----|---|-------|
| Total (in thousands) | - | 500 | 500 | 500 | 500 | - | 2,000 |

Mountain View Library - Safety Rehabilitation and Upgrades (for 10 Year Anniversary)

Project IDLIB2021001DepartmentLibraryProject TypeRenovationStart DateJune 2019Location19-J: MountainviewEnd DateDecember 2022

Description

Upgrades and addition to the Mountain View Library. \$75,000 for an urgent building safety projects in 2019. \$2.5M for design, construction, furnishings, fixtures, and equipment of the 10 year rehabilitation and upgrades in 2020.

Comments

Opened in 2009, the Mountain View Library has demand and usage that far exceeds the original capacity of the building. The original floor plan for the building does not adequately serve today's needs--there is a demand for computers and collaborative work areas, dedicated teen areas, and small study rooms that the Library is currently unable to meet. Additionally, after almost ten years of heavy wear-and-tear, the building is in need of new paint, surfaces and furniture. This critical infusion of maintenance and upgrades at the ten-year mark will make sure the city extends the life of this valuable community asset.

In 2019, the Library has a more urgent need to address a building safety and security issues. 1) The landscaping for the original design of the building included a central cement feature on the back patio facing Clark Elementary to serve as a Children's Reading Garden. Unfortunately, the feature creates a large secluded, unsecured space that has become a haven for illicit activity. After hours, people congregate in this area to do drugs and camp. It requires constant trash clean-up and is unsuitable for children's activities. The Library would like to remove the cement structure and repair/relandscape the patio at a cost of \$50K, which will eliminate the secluded space and make it easier for police to view the area during their patrols. 2) the building is in need of an upgrade to security cameras at a cost of \$25k for cameras, a server and other associated technology. When the building was designed, security needs weren't as high and camera technology was not as advanced. The current system does not have enough cameras to adequately cover the library and its grounds and expanding/adding new cameras.

| | | 2019 | 2020 | 2021 | 2022 | 2023 | 2024 | Total |
|-----------------------------|--|------|-------|------|------|------|------|-------|
| Revenue Sources | Fund | | | | | | | |
| SOA Grant Revenue-Direct | 401900 - Areawide General CIP Grant | - | 1,500 | - | - | - | - | 1,500 |
| Bond Sale Proceeds | 401100 - Areawide General CIP Bond | 75 | 1,000 | - | - | - | - | 1,075 |
| Total (| (in thousands) | 75 | 2,500 | - | - | - | - | 2,575 |

Muldoon Library Tenant Improvement at New Location

Project IDLIB2020001DepartmentLibraryProject TypeNewStart DateJune 2019LocationAssembly: Section 5, Seats H & IEnd DateJune 2020

Description

Tenant improvements and new furniture and equipment for a new library location.

Comments

The current library lease ends in 2019 and the library plans to move to a new location that has better visibility and is more closely tied into the recent housing and retail developments that have grown in the area. These funds will provide tenant improvements and new furniture and equipment in a new location. There is an increased population and development moving into Muldoon, creating a need and opportunity for the library to lease a space that is better suited for community needs. Improvements would include a meeting room that could be used when the library is closed in a building with better visibility.

| | | 2019 | 2020 | 2021 | 2022 | 2023 | 2024 | Total |
|--------------------|---|------|------|------|------|------|------|-------|
| Revenue Sources | Fund | | | , | | | | |
| Bond Sale Proceeds | 401100 - Areawide General CIP Bond | - | 800 | - | - | - | - | 800 |
| Total (| (in thousands) | - | 800 | - | - | - | - | 800 |

South Anchorage - Library Materials Dispenser

Project IDLIB2019001DepartmentLibraryProject TypeNewStart DateJune 2020

Location Assembly: Areawide **End Date** December 2020

Description

To purchase a library materials dispenser and associated capital installation for South Anchorage at a cost of \$250,000.

Comments

South Anchorage has one of the largest population bases in the city and no library within a 3-5 mile radius. The Dimond Branch Library was closed more than five years ago. While it is not feasible to pay staffing costs for a full branch library, a dispenser in a mall or other high-traffic building would allow the public to pick up reading/viewing materials, return items and pick up holds. We have had numerous requests to bring back Dimond Library. Given the current economy, this would allow us to test a new concept and provide service to an under served neighborhood. It would require daily staff attention, but it would be minimal and could be done with existing staff. Based on national standards of a branch per 30,000 people, Anchorage Public Library (APL) is in the bottom 25th percentile and this dispenser would help us better meet community needs.

| | | 2019 | 2020 | 2021 | 2022 | 2023 | 2024 | Total |
|--------------------|---|------|------|------|------|------|------|-------|
| Revenue Sources | Fund | | | | | | ' | |
| Bond Sale Proceeds | 401100 - Areawide General CIP Bond | - | 250 | - | - | - | - | 250 |
| Total (| (in thousands) | - | 250 | - | - | - | - | 250 |

2019 Capital Improvement Budget Maintenance & Operations Department

(in thousands)

| Projects | Bonds | State | Federal | Other | Total |
|--|-------|--------|---------|-------|--------|
| 1% for Art Conservation | - | - | - | 50 | 50 |
| AFD Vehicle Maintenance Facility Upgrades | - | 500 | - | - | 500 |
| Anchorage Area-Wide Radio Network Infrastructure | 2,950 | - | - | - | 2,950 |
| Upgrade | | | | | |
| Anchorage Golf Course | - | 6,250 | - | - | 6,250 |
| Anchorage Historical Properties Renovations | - | 2,920 | - | - | 2,920 |
| Anchorage Memorial Cemetery | 350 | - | - | - | 350 |
| Anchorage Senior Center Renovations | - | 3,680 | - | - | 3,680 |
| Anchorage Senior Center Sky Light Replacement | - | 250 | - | - | 250 |
| APDES Stormwater Maintenance Equipment | - | 2,600 | - | - | 2,600 |
| Ben Boeke Ice Arena Upgrades | - | 745 | - | - | 745 |
| Chugiak Senior Center Phase II and III | - | 5,080 | - | - | 5,080 |
| Dempsey Anderson Ice Arena Upgrades | - | 680 | - | - | 680 |
| Dena'ina Center | - | 1,125 | - | - | 1,125 |
| Deteriorated Properties Remediation | - | 900 | - | - | 900 |
| Egan Center Upgrades | - | 225 | - | - | 225 |
| Facility Safety/Code Upgrades | 490 | - | - | - | 490 |
| Fleet Maintenance Replacement Purchases | - | - | - | 2,300 | 2,300 |
| Fleet Maintenance Shop | - | 750 | - | - | 750 |
| Girdwood Multipurpose Community Facility | - | 2,856 | - | - | 2,856 |
| Major Municipal Facility Fire Alarm System Replacement Phase III | - | 500 | - | - | 500 |
| Major Municipal Facility Upgrade Projects | - | - | - | 476 | 476 |
| Major Municipal Facility Upgrade Projects - Deferred | - | 1,200 | - | - | 1,200 |
| Performing Arts Center Upgrades | - | 3,700 | - | - | 3,700 |
| Pool Filtration System | - | 2,000 | - | - | 2,000 |
| Porcupine Building Roof Replacement | 500 | - | - | - | 500 |
| Reeve Blvd Street Maintenance Facility | - | 2,300 | - | - | 2,300 |
| Replace Glacier City Hall and Little Bears Facilities - Girdwood | - | 1,500 | - | - | 1,500 |
| Security Fencing at Old ANMC Hospital Property | - | 200 | - | - | 200 |
| Sullivan Arena Facility Upgrades | - | 940 | - | - | 940 |
| Underground Contaminated Site Remediation | - | 1,500 | - | - | 1,500 |
| Total | 4,290 | 42,401 | - | 2,826 | 49,517 |

2019 - 2024 Capital Improvement Program Maintenance & Operations Department

(in thousands)

| Projects | Year | Bonds | State | Federal | Other | Total |
|---|------|--------|--------|---------|-------|--------|
| Maintenance & Operations - Code/Safety Improv | | | | | | |
| Anchorage Area-Wide Radio Network Infrastructure Upgrade | 2019 | 2,950 | - | - | - | 2,950 |
| Deteriorated Properties Remediation | 2019 | - | 900 | - | - | 900 |
| Facility Safety/Code Upgrades | 2019 | 490 | - | - | - | 490 |
| | 2020 | 2,000 | - | - | - | 2,000 |
| | 2021 | 2,000 | - | - | - | 2,000 |
| | 2022 | 2,000 | - | - | - | 2,000 |
| | 2023 | 2,000 | - | - | - | 2,000 |
| | 2024 | 2,000 | - | - | - | 2,000 |
| | | 10,490 | - | - | - | 10,490 |
| Major Municipal Facility Fire Alarm System Replacement Phase III | 2019 | - | 500 | - | - | 500 |
| Maintenance & Operations - Fac Improv/Renov | | | | | | |
| 1% for Art Conservation | 2019 | - | - | - | 50 | 50 |
| AFD Vehicle Maintenance Facility Upgrades | 2019 | - | 500 | - | - | 500 |
| Anchorage Golf Course | 2019 | - | 6,250 | - | - | 6,250 |
| | 2020 | - | 500 | - | - | 500 |
| | 2021 | - | 625 | - | - | 625 |
| | 2022 | - | 1,500 | - | - | 1,500 |
| | 2023 | - | 2,500 | - | - | 2,500 |
| | | - | 11,375 | - | - | 11,375 |
| Anchorage Historical Properties Renovations | 2019 | - | 2,920 | - | - | 2,920 |
| Anchorage Memorial Cemetery | 2019 | 350 | - | - | - | 350 |
| Anchorage Senior Center Renovations | 2019 | - | 3,680 | - | - | 3,680 |
| Anchorage Senior Center Sky Light Replacement | 2019 | - | 250 | - | - | 250 |
| Ben Boeke Ice Arena Upgrades | 2019 | - | 745 | - | - | 745 |
| | 2020 | - | 225 | - | - | 225 |
| | 2021 | - | 1,070 | - | - | 1,070 |
| | 2022 | - | 100 | - | - | 100 |
| | 2023 | - | 275 | - | - | 275 |
| | | - | 2,415 | - | - | 2,415 |
| CBERRRSA Snow Storage Site Development | 2021 | - | 1,000 | - | - | 1,000 |

2019 - 2024 Capital Improvement Program Maintenance & Operations Department

(in thousands)

| Projects | Year | Bonds | State | Federal | Other | Total |
|---|------|-------|--------|---------|-------|--------|
| CBERRRSA Snow Storage Site Development | 2023 | - | 3,000 | - | - | 3,000 |
| | _ | - | 4,000 | - | - | 4,000 |
| Chugiak Senior Center Phase II and III | 2019 | - | 5,080 | - | - | 5,080 |
| Dempsey Anderson Ice Arena Upgrades | 2019 | - | 680 | - | - | 680 |
| | 2020 | - | 275 | - | - | 275 |
| | 2021 | - | 225 | - | - | 225 |
| | 2022 | - | 175 | - | - | 175 |
| | 2023 | - | 250 | - | - | 250 |
| | _ | - | 1,605 | - | - | 1,605 |
| Dena'ina Center | 2019 | - | 1,125 | - | - | 1,125 |
| | 2020 | - | 1,000 | - | - | 1,000 |
| | 2021 | - | 275 | - | - | 275 |
| | 2022 | - | 250 | - | - | 250 |
| | 2023 | - | 200 | - | - | 200 |
| | | - | 2,850 | - | - | 2,850 |
| Egan Center Upgrades | 2019 | - | 225 | - | - | 225 |
| | 2021 | - | 75 | - | - | 75 |
| | 2022 | - | 200 | - | - | 200 |
| | 2023 | - | 650 | - | - | 650 |
| | _ | - | 1,150 | - | - | 1,150 |
| Fleet Maintenance Shop | 2019 | - | 750 | - | - | 750 |
| Girdwood Multipurpose Community Facility | 2019 | - | 2,856 | - | - | 2,856 |
| · | 2020 | - | 17,500 | - | - | 17,500 |
| | | - | 20,356 | - | - | 20,356 |
| Major Municipal Facility Upgrade Projects | 2019 | - | - | - | 476 | 476 |
| | 2020 | - | - | - | 476 | 476 |
| | 2021 | - | - | - | 476 | 476 |
| | 2022 | - | - | - | 476 | 476 |
| | 2023 | - | - | - | 476 | 476 |
| | 2024 | - | - | - | 476 | 476 |
| | | - | - | - | 2,856 | 2,856 |
| Major Municipal Facility Upgrade Projects - Deferred | 2019 | - | 1,200 | - | - | 1,200 |
| | 2020 | - | 1,415 | - | - | 1,415 |
| | 2021 | - | 1,350 | - | - | 1,350 |
| | | | | | | |

2019 - 2024 Capital Improvement Program Maintenance & Operations Department

(in thousands)

| Projects | Year | Bonds | State | Federal | Other | Total |
|---|--------|--------|--------|---------|--------|---------|
| Major Municipal Facility Upgrade Projects - Deferred | 2022 | - | 1,200 | - | - | 1,200 |
| | 2023 | - | 450 | - | - | 450 |
| | 2024 | - | 1,200 | - | - | 1,200 |
| | | - | 6,815 | - | - | 6,815 |
| Performing Arts Center Upgrades | 2019 | - | 3,700 | - | - | 3,700 |
| | 2020 | - | 1,875 | - | - | 1,875 |
| | 2021 | - | 1,900 | - | - | 1,900 |
| | 2022 | - | 2,000 | - | - | 2,000 |
| | 2023 _ | - | 1,850 | - | - | 1,850 |
| | | - | 11,325 | - | - | 11,325 |
| Pool Filtration System | 2019 | - | 2,000 | - | - | 2,000 |
| Porcupine Building Roof Replacement | 2019 | 500 | - | - | - | 500 |
| Reeve Blvd Street Maintenance Facility | 2019 | - | 2,300 | - | - | 2,300 |
| Replace Glacier City Hall and Little Bears Facilities - Girdwood | 2019 | - | 1,500 | - | - | 1,500 |
| Security Fencing at Old ANMC Hospital Property | 2019 | - | 200 | - | - | 200 |
| Sullivan Arena Facility Upgrades | 2019 | - | 940 | - | - | 940 |
| | 2020 | - | 425 | - | - | 425 |
| | 2021 | - | 765 | - | - | 765 |
| | 2022 | - | 80 | - | - | 80 |
| | 2023 | - | 275 | - | - | 275 |
| | | - | 2,485 | - | - | 2,485 |
| Underground Contaminated Site Remediation | 2019 | - | 1,500 | - | - | 1,500 |
| Maintenance & Operations - Fleet Services | | | | | | |
| APDES Stormwater Maintenance Equipment | 2019 | - | 2,600 | - | - | 2,600 |
| Fleet Maintenance Replacement Purchases | 2019 | - | - | - | 2,300 | 2,300 |
| | 2020 | - | - | - | 5,384 | 5,384 |
| | 2021 | - | - | - | 9,826 | 9,826 |
| | 2022 | - | - | - | 6,746 | 6,746 |
| | 2023 | - | - | - | 4,440 | 4,440 |
| | 2024 _ | - | - | - | 5,082 | 5,082 |
| | _ | - | - | - | 33,778 | 33,778 |
| | Total | 14,290 | 89,056 | - | 36,684 | 140,030 |

1% for Art Conservation

Project ID PW2013013 Department Maintenance & Operations

Project TypeRenovationStart DateJuly 2019LocationAssembly: Areawide, HD 50: AnchorageEnd DateJune 2024

Areawide, Community: Areawide

Description

The funding will be used to address some of the backlog of public art conservation issues facing the 1% for Art program.

\$20,000 for Spanish Memorial to be repaired and relocated to Anchorage Cemetery

\$ 7,500 for Sheila Wyne "Fish" at C Street and Tudor Road

\$10,000 for "Fishing Rods" on 15th Avenue

\$12,500 for Condition Assessment Survey of Interior Artworks (approx. 200 pieces)

\$50,000 total funds requested.

Comments

The 1% for Art program now cares for over 491 installations of public artwork located throughout the Municipality in schools, fire stations, senior centers, and many other public facilities. The 1% for Art funds spent on art commissions since 1978 is just over \$14,669,855 from various sources of funding; this is the closest estimation of the value of the collection at this time. The Municipality of Anchorage Public Works Department provides \$20,000 in base funding for funding capital improvements to the existing 1% for Art program assets which is a fraction of the current needs for the collection. One reason the needs are so high currently is that 169 of the installations throughout the city were created in the 1980s and are therefore 30 years old or more.

To alleviate the shortage of resources to pay for the backlog of conservation work program staff (1 FTE) is applying for local, state and federal grants. Another source of funding for capital improvements is drafted to update the municipal code to set aside 10% of the 1% for Art allocation to pay for conservation, although not all sources of funds will allow the set aside. In 2014 program staff received an additional \$10,788 in grants to supplement the base funding to address the needs of the public art collection which includes artwork created through the 1% for Art program and gifts given to the Municipality.

The Anchorage 1% for Art program began in 1978 when Anchorage Municipal Code 7.40 was enacted. The code was based on the State of Alaska's 1% for Art program AS 35.27 enacted in 1975. The Municipality of Anchorage owns the collections created through the program, 169 installations of public art were created in the 1980s (37%) of the 473 installations of public art.

From 1978 until 2006 the Anchorage Museum collection staff conserved the art collection. When the Anchorage Museum privatized in 2006 the conservation of the public art collection was administered by the Municipality of Anchorage's 1% for Art program staff (1 FTE).

| | | 2019 | 2020 | 2021 | 2022 | 2023 | 2024 | Total |
|--------------------------------|--|------|------|------|------|------|------|-------|
| Revenue Sources | Fund | | | , | | | | |
| Contributions from Other Funds | 401800 - Areawide General CIP Contributions | 50 | - | - | - | - | - | 50 |
| Total | (in thousands) | 50 | - | - | - | - | - | 50 |

AFD Vehicle Maintenance Facility Upgrades

Project ID PW2012007 Department Maintenance & Operations

Project TypeImprovementStart DateJuly 2019LocationAssembly: Areawide, HD 50: AnchorageEnd DateJune 2024

Areawide, Community: Anchorage Fire

Service Area

Description

Addition of electrical hoists to replace the hydraulic hoists and other additional equipment that has over-tasked the electrical service.

Comments

Entire electrical service must be upgraded.

Anchorage Fire Department:

\$ 500,000 Install Electrical/Code Upgrades

| | | 2019 | 2020 | 2021 | 2022 | 2023 | 2024 | Total |
|-----------------------------|---|------|------|------|------|------|------|-------|
| Revenue Sources | Fund | | | | | | | |
| SOA Grant Revenue-Direct | 431900 - Anchorage Fire SA CIP Grant | 500 | - | - | - | - | - | 500 |
| Total | (in thousands) | 500 | - | - | - | - | - | 500 |

Anchorage Area-Wide Radio Network Infrastructure Upgrade

Project ID PW2012048 Department Maintenance & Operations

Project TypeUpgradeStart DateJuly 2019LocationHD 50: Anchorage AreawideEnd DateJune 2024

Description

Upgrade the Anchorage Area-Wide Area Radio Network (AWARN) infrastructure to comply with mandates for Alaskan public safety communications interoperability.

This funding request will be used to replace 13 microwave links that connect interagency (Anchorage Police Department, Anchorage Fire Department, and other municipal departments) voice and data radio communication sites together. These links allow mobile personnel throughout the Municipality to communicate among themselves as well as other governmental agencies. The existing equipment was purchased between 1999 and 2006 is obsolete, no longer supported by manufacturers and becoming undependable.

Comments

AWARN is the Anchorage portion of the statewide interoperable public safety network. Municipal departments communicate amongst themselves and with state and federal law enforcement and emergency medical responder partners via this network. The State and Federal partners are currently performing a life cycle and technology upgrade on the statewide system. It is necessary to perform a similar update to the Anchorage system, AWARN, to maintain interoperability among local, state, and federal authorities for the most efficient and prompt delivery of public safety services to Anchorage residents.

| Version 2019 Appro | oved | | | | | | | |
|--------------------|---|-------|------|------|------|------|------|-------|
| | | 2019 | 2020 | 2021 | 2022 | 2023 | 2024 | Total |
| Revenue Sources | Fund | , | ' | ' | ' | ' | , | |
| Bond Sale Proceeds | 401100 - Areawide General CIP Bond | 2,950 | - | - | - | - | - | 2,950 |
| Total | (in thousands) | 2,950 | - | - | - | - | - | 2,950 |
| O & M Costs | | | | | | | | |
| Supplies | | 1 | 1 | 2 | 2 | - | - | 6 |
| Total | (in thousands) | 1 | 1 | 2 | 2 | - | - | 6 |

Anchorage Golf Course

Project ID MOD08309 Department Maintenance & Operations

Project TypeRenovationStart DateJuly 2019LocationAssembly: Areawide, 23-L: Taku,End DateJune 2024

Community: Areawide

Description

Building systems are wearing out due to age. Major maintenance is required for the entire golf course. The roof is constructed of cedar shakes and are beyond their useful life.

A master plan for the Anchorage Golf Course was recently completed to improve play-ability, renovate the gold course to current United States Golf Association (USGA) standards for hosting of potential tournament play, and provide a signature golf course visiting tourists will want to play during their visit. Additionally, facilities for non-golfing events and visitors will be enhanced providing increased revenue opportunities for weddings, business meetings, holiday parties, etc.

Comments

The Anchorage Golf Course facility is 28 years old.

2019

\$ 500,000 Replace Roof

\$1,050,000 Replace Heating, Ventilation, and Air Conditioning (HVAC)

\$ 400,000 Replace Kitchen and Code Upgrades

\$ 475,000 Replace Exterior Doors/Windows

\$ 525,000 Parking Lot/Sidewalk Improvements

\$3,300,000 Irrigation Renovation

2020

\$ 200,000 Seismic Bracing

\$ 200,000 Renovate Interior Walls

\$ 100,000 Exterior Improvements

2021:

\$ 350,000 Upgrade Interior/Emergency Lighting

\$ 150,000 Electrical Upgrades

\$ 50,000 Upgrade Entrance Gate

\$ 75,000 Flooring Improvements

2022

\$1,500,000 Master Plan Implementation Phase I

2023

\$2,500,000 Master Plan Implementation Phase II

| | | 2019 | 2020 | 2021 | 2022 | 2023 | 2024 | Total |
|-----------------------------|--|-------|------|------|-------|-------|------|--------|
| Revenue Sources | Fund | | | | | | | |
| SOA Grant Revenue-Direct | 461900 - Anch Bowl Parks & Rec SA CIP Grant | 6,250 | 500 | 625 | 1,500 | 2,500 | - | 11,375 |
| Total | (in thousands) | 6,250 | 500 | 625 | 1,500 | 2,500 | - | 11,375 |

Anchorage Historical Properties Renovations

Project ID PW2013002 Department Maintenance & Operations

Project TypeRenovationStart DateJuly 2019LocationAssembly: Areawide, HD-SD:End DateJune 2024

Community-wide, Community: Areawide

Description

Anchorage's historical properties are in need of renovations to help protect the structures, increase safety features for users, and install modern, efficient heating systems. Anchorage's centennial celebration was in 2015; continued renovations for future celebrations are imperative so these historic buildings can be preserved and receive heightened public appreciation and attention during heritage events.

Comments

Designated Anchorage historic properties are in need of renovations for adequate preservation and protection of the aging structures. This State capital grant request includes:

Brown's Point Cottages (2)

\$200,000 Remediate Lead Paint/Repaint Ext.

\$100,000 Upgr Misc. Inter.

\$ 50,000 Upgr Mechanical

Cottage 25

\$100,000 Renovate Interior/Rehab Roof

Government Hill Community Center

\$150,000 Repl Boiler/Upgr Mechanical

\$100,000 Renovate Misc. Inter.

\$100,000 Renovate, Repaint Ext./Upgr Sewer Lift Station

Old City Hall

\$450,000 Renovate/Repaint Exterior and Concrete

\$300,000 Site Work/Drainage Problems

\$250,000 Repl Boiler/Upgr Mechanical

\$175,000 Renovate Misc. Interior/Upgr Electrical

Oscar Anderson House

\$100,000 Site Work/Run-off Flood Prevention

\$100,000 Repl Ext. Concrete/Renovate Siding/Windows

\$ 30,000 Basement New Carpet

\$ 40,000 Repl Entry, Porch, Railing/Repl Shingle Roof

Pioneer School House

\$200,000 Remediate Lead Paint/Renovate Ext.

\$100,000 Rebuild/Renovate Ext. Windows

\$100,000 Renovate Dance Floor

\$175,000 Upgr Misc. Inter./Electrical

\$ 50,000 Repl Ext. Concrete/Repair

\$ 50,000 Repl Boiler/Remediate Asbestos

| | | 2019 | 2020 | 2021 | 2022 | 2023 | 2024 | Total |
|-----------------------------|--|-------|------|------|------|------|------|-------|
| Revenue Sources | Fund | | | | | | | |
| SOA Grant Revenue-Direct | 401900 - Areawide General CIP Grant | 2,920 | - | - | - | - | - | 2,920 |
| Total | (in thousands) | 2,920 | - | - | - | - | - | 2,920 |

Anchorage Memorial Cemetery

Project ID PW2013027 Department Maintenance & Operations

Project TypeImprovementStart DateJuly 2019LocationAssembly: Section 1, Seat B, HD-SD:End DateJune 2024

Community-wide, Community:

Downtown

Description

Anchorage Memorial Cemetery Improvements:

- Perimeter Fence Repair & Renovations: Anchorage Memorial Park Cemetery perimeter fence repair and repaint. The fence was installed in 1991 and requires new paint throughout. Additionally, a number of sections have been hit by motor vehicles requiring panel replacement.
- Replace Damaged Iron Entry Gates
- Replace Single Flag Pole with Upgraded US, AK, & MOA Flag Poles
- Upgrade Visitor Seating Area
- Repaint Cemetery Facilities
- Replace Damaged Retaining Wall
- Renovate Lawn Markers

Comments

The historic Anchorage Memorial Cemetery is in need of several major repairs and renovations to amenities within the cemetery. The requested funding and planned projects will go a long way towards preserving this historic site and provide a positive experience for visitors.

| | | 2019 | 2020 | 2021 | 2022 | 2023 | 2024 | Total |
|--------------------|---|------|------|------|------|------|------|-------|
| Revenue Sources | Fund | | | ' | | | | |
| Bond Sale Proceeds | 401100 - Areawide General CIP Bond | 350 | - | - | - | - | - | 350 |
| Total (| (in thousands) | 350 | - | - | - | - | - | 350 |

Anchorage Senior Center Renovations

Project ID PW2012053 Department Maintenance & Operations

Project TypeUpgradeStart DateJuly 2019LocationAssembly: Areawide, HD-SD:
Community-wide, Community: VariousEnd DateJune 2024

Description

This project will provide funding for various facility upgrades and safety enhancements at the Anchorage Senior Center facility.

Comments

This grant will provide upgrades and safety enhancements in the following areas:

- Renovation of restrooms to comply with accessibility requirements.
- Multiple site upgrades, to include the reconstruction of parking lots, sidewalk additions, site grading to establish proper drainage.
- Seismic enhancements to building wall/roof connections; main canopy; heating, ventilation, and air conditioning (HVAC); and electrical equipment.
- Replacement of rain gutter and downspouts and repairs to flashings at sloped roofs. Repairs to exterior wall joints and windows.
- Replacement of interior finishes such as flooring, cove base, suspended tile ceilings, acoustical panels and exterior and interior doors and corresponding hardware. The replacement or enhancement of existing floors, gypsum walls and ceilings.
- Replacement, repair, or enhancement of mechanical systems and components; i.e. plumbing, boilers, water heaters, and ventilation systems. Reaching end of service life and will measurably advance energy usage efficiency.
- Replacement of campus lighting systems, exit signs and fire signal devices, the repair or enhancement of electrical service distribution components, and safety testing of grounding and distribution systems.
- · Garage addition to maintenance building to replace current lean-to and connex for heated dry storage.

| | | 2019 | 2020 | 2021 | 2022 | 2023 | 2024 | Total |
|-----------------------------|--|-------|------|------|------|------|------|-------|
| Revenue Sources | Fund | | | | | | | |
| SOA Grant Revenue-Direct | 401900 - Areawide General CIP Grant | 3,680 | - | - | - | - | - | 3,680 |
| Total | (in thousands) | 3,680 | - | - | - | - | - | 3,680 |

Anchorage Senior Center Sky Light Replacement

Project ID MO2017007 Department Maintenance & Operations

Project Type Replacement Start Date July 2019

Location Assembly: Areawide, HD 50: Anchorage End Date December 2024

Areawide, Community: Areawide

Description

\$ 250,000 Replace Sky Light

Replace sky light at Anchorage Senior Center. Sky light has reached its useful life and deterioration of the structure contributes to frequent roof leaks requiring repairs and patches.

| | | 2019 | 2020 | 2021 | 2022 | 2023 | 2024 | Total |
|-----------------------------|--|------|------|------|------|------|------|-------|
| Revenue Sources | Fund | | | | | | | |
| SOA Grant Revenue-Direct | 401900 - Areawide General CIP Grant | 250 | - | - | - | - | - | 250 |
| Total | (in thousands) | 250 | - | - | - | - | - | 250 |

APDES Stormwater Maintenance Equipment

Project ID MOD10924 Department Maintenance & Operations

Project TypeNewStart DateJuly 2019LocationAssembly: Areawide, HD-SD:End DateJune 2024

Community-wide, Community: ARDSA

Councils

Description

Alaska Pollutant Discharge Elimination System (APDES)

Phase II of permit requires 3 full summer sweeps which is increasing maintenance costs and wear and tear on sweeper fleet. Additionally, Phase II permit also requires annual inspection and cleaning of all stormwater catch basins (approx. 15,000). The additional sweepers and vactor truck are needed to enable MOA to meet mandates of the APDES permit.

Comments

Provide funding for acquisition of four (4) Waterless Street Sweepers and two (2) Vactor Truck to enable MOA to meet mandated permit requirement for stormwater management under the APDES Stormwater Permit Phase II implemented February 2010.

\$2,600,000 Acquisition of four Waterless Street Sweepers/two Vactor Trucks

| Version | 2019 A | pproved |
|---------|--------|---------|
|---------|--------|---------|

| | | 2019 | 2020 | 2021 | 2022 | 2023 | 2024 | Total |
|-----------------------------|--------------------------------|-------|------|------|------|------|------|-------|
| Revenue Sources | Fund | 1 | , | 1 | | , | | |
| SOA Grant Revenue-Direct | 441900 - ARDSA CIP Grant | 2,600 | - | - | - | - | - | 2,600 |
| Tot | al (in thousands) | 2,600 | - | - | - | - | - | 2,600 |
| O & M Costs | | | | | | | | |
| Supplies | | - | 16 | 16 | 17 | 17 | 17 | 83 |
| Tot | al (in thousands) | - | 16 | 16 | 17 | 17 | 17 | 83 |

Ben Boeke Ice Arena Upgrades

Project ID MOD08306 Department Maintenance & Operations

Project TypeUpgradeStart DateJuly 2019LocationAssembly: Areawide, 18-I: Spenard,End DateJune 2024

Community: Areawide

Description

The original building systems and amenities are aging and costly to repair, with parts becoming obsolete; an upgrade to newer system components is much needed to ensure that the facility can continue to be used for its intended purposes. Other upgrades are necessary to meet these objectives, as well.

Exterior and interior renovations are necessary to protect the facility, and to ensure a continued positive experience for building users. Various mechanical upgrades are necessary as original systems continue to age, leading to failure, and parts becoming obsolete.

Comments

The Ben Boeke Ice Arena is one of Anchorage's premier cultural institutions completed in 1983 during the "Project 80's" era when the State of Alaska used its new oil earnings to significantly invest in public facilities which were lacking prior to that time. Now that the facility is 29 years old, state funding is requested for capital renovations necessary to protect the State's original investment in this facility that has served Anchorage and Alaska so well.

Ben Boeke Ice Arena hosts 10 youth hockey groups, 2 figure skating clubs, 4 adult hockey associations, 116 adult recreational hockey teams, open skate for recreational skaters, and learn-to-skate programs. Additionally the facility hosts several competitions and tournaments attended by athletes statewide.

2019:

\$ 150,000 Sound System Replacement (Rinks 1 and 2)

\$ 400,000 Replace Dehumidification System

\$ 100,000 Replace Rubber Matting

\$ 75,000 Exterior Door Replacement

\$ 20,000 Purchase Walk Behind Floor Scrubber

2020:

\$ 75,000 Upgrade Fire and Security-Video Surveillance Systems

\$ 75,000 Install Cafe/Espresso Shop

\$ 75,000 Upgrade Concession Area

2021:

\$ 75,000 Replace Bleachers in Rink 2

\$ 125,000 Zamboni Replacement

\$ 80,000 Entrance Skylight Replacement

\$ 75,000 Roll Up Door Replacement

2022:

\$ 100,000 Exterior Concrete Work

2023:

\$ 275,000 Locker Room Upgrades

| | | 2019 | 2020 | 2021 | 2022 | 2023 | 2024 | Total |
|-----------------------------|--|------|------|-------|------|------|------|-------|
| Revenue Sources | Fund | | | | | | | |
| SOA Grant Revenue-Direct | 461900 - Anch Bowl Parks & Rec SA CIP Grant | 745 | 225 | 1,070 | 100 | 275 | - | 2,415 |
| Tota | l (in thousands) | 745 | 225 | 1,070 | 100 | 275 | - | 2,415 |

June 2027

CBERRRSA Snow Storage Site Development

End Date

Project ID PW2010002 Department Maintenance & Operations

Project Type Improvement Start Date July 2021

Assembly: Section 2, Seats A & C, 12-F: Chugiak/Gateway, 13-G: Fort Richardson/North Eagle River, 14-G: Eagle River/Chugach State Park, Community: Birchwood, Community: Chugiak, Community: Eklutna Valley,

Community: Eagle River, Community: Eagle River Valley, Community: South

Fork (E.R.)

Description

Location

This project will construct a snow disposal facility serving the Chugiak, Birchwood, Eagle River Rural Road Service Area (CBERRRSA).

Comments

State grant funding is proposed. The population growth and corresponding development in the Eagle River valley has produced a need for increased snow storage capacity. Using existing facilities is increasingly expensive as the trips made by dump trucks are greater and further.

The grant funding may be used for planning, design, utility relocation, easement acquisition, construction, and any activity related to the improvements mentioned above.

| | | 2019 | 2020 | 2021 | 2022 | 2023 | 2024 | Total |
|-----------------------------|-----------------------------------|------|------|-------|------|-------|------|-------|
| Revenue Sources | Fund | | | | | | | |
| SOA Grant Revenue-Direct | 419900 - CBERRRSA CIP Grant | - | - | 1,000 | - | 3,000 | - | 4,000 |
| Total | (in thousands) | - | - | 1,000 | - | 3,000 | - | 4,000 |

Chugiak Senior Center Phase II and III

Project ID MOD08311 Department Maintenance & Operations

Project TypeUpgradeStart DateJuly 2019LocationAssembly: Section 2, Seats A & C, 11-F:End DateJune 2024

Greater Palmer, 12-F:

Chugiak/Gateway, Community: Chugiak

Description

Funding would provide needed facility enhancements, with specific improvements to include covered carports, and parking lot rehabilitation; engineering assessment of septic system; landscape upgrades; heating, ventilation, and air conditioning (HVAC) upgrades; apartment renovation; and design/construction of additional apartments.

Chugach - Eagle River Senior Center has a waiting list of 40 - 50 people consistently for independent housing. This will build 20 additional apartments; this phase has been estimated to be \$4M.

Comments

\$5,080,000 HVAC Replacement, renovations, and construction.

The Chugiak Senior Center is a 100,000 sq. ft. facility, built in 1975 owned by MOA. Much of the grant will provide upgrades and safety enhancements to the parking area, and landscaping improvements. The Center provides a 100-250 meals per day, and the need is increasing. Parking lot upgrades will enhance safety for elderly patrons utilizing the facility.

| Version | 2010 / | nnroved |
|---------|--------|----------|
| version | 7019 F | annioven |

| | | 2019 | 2020 | 2021 | 2022 | 2023 | 2024 | Total |
|-----------------------------|--|-------|------|------|------|------|------|-------|
| Revenue Source | s Fund | | | | | | | |
| SOA Grant Revenue-Direct | 401900 - Areawide General CIP Grant | 5,080 | - | - | - | - | - | 5,080 |
| To | tal (in thousands) | 5,080 | - | - | - | - | - | 5,080 |
| O & M Costs | | | | | | | | |
| Supplies | | _ | 10 | 22 | 22 | 22 | 22 | 98 |
| · · | tal (in thousands) | - | 10 | 22 | 22 | 22 | 22 | 98 |

Dempsey Anderson Ice Arena Upgrades

Project ID MOD08305 Department Maintenance & Operations

Project TypeUpgradeStart DateJuly 2019LocationAssembly: Areawide, 16-H: CollegeEnd DateJune 2024

Gate, Community: Areawide

Description

The original building systems and amenities are aging and costly to repair, with parts becoming obsolete; an upgrade to newer system components is much needed to ensure that the facility can continue to be used for its intended purposes. Other upgrades are necessary to meet these objectives, as well.

Comments

The Dempsey Anderson Ice Arena is one of Anchorage's premier cultural institutions completed in 1983 during the "Project 80's" era when the State of Alaska used its new oil earnings to significantly invest in public facilities which were lacking prior to that time. Now that the facility is 30 years old, state funding is requested for capital renovations necessary to protect the State's original investment in this facility that has served Anchorage and Alaska so well.

2019:

- \$ 150,000 Replace Sound System (Rinks 1 and 2)
- \$ 75,000 Install Security Camera System
- \$ 75,000 Replace Rubber Matting (Team Rooms, Players Box, Concession Stand)
- \$ 200,000 Install Concession Stand in Lobby
- \$ 60,000 Roll Up Door Replacement
- \$ 70,000 Lighting Upgrades
- \$ 50,000 Upgrade Computer & Office Equipment

2020:

- \$ 50,000 Replace Floor Scrubber
- \$ 125,000 Replace Zamboni
- \$ 100,000 Relocate Condensing Tower

2021:

- \$ 75,000 Bathroom/Locker Room Upgrades
- \$ 75,000 Replace Rubber Matting
- \$ 75,000 Re-paint Interior

2022

- \$ 100,000 Repair Exterior Concrete
- \$ 75,000 Upgrade Bleachers

2023

- \$ 150,000 Replace Exterior Doors
- \$ 100,000 Replace Hot Water Boiler

| | | 2019 | 2020 | 2021 | 2022 | 2023 | 2024 | Total |
|-----------------------------|--|------|------|------|------|------|------|-------|
| Revenue Sources | Fund | | | | | | | |
| SOA Grant Revenue-Direct | 461900 - Anch Bowl Parks & Rec SA CIP Grant | 680 | 275 | 225 | 175 | 250 | - | 1,605 |
| Total | (in thousands) | 680 | 275 | 225 | 175 | 250 | - | 1,605 |

Dena'ina Center

Project ID PW12996 Department Maintenance & Operations

Project TypeImprovementStart DateJuly 2019LocationAssembly: Areawide, 18-I: Spenard, Community: AreawideEnd DateJune 2024

Description

The Dena'ina Center was opened in Fall 2008 to allow for larger events to be introduced to Anchorage and Alaska. The success of the building far exceeded the anticipated usage from the beginning and components are beginning to show wear.

To maintain the facility as State of the Art, items will need to be replaced when the lifecycle of the components are reached to attract national audiences to Anchorage and Alaska.

Comments

2019

- \$ 100,000 Upgrade Security Cameras, Closed Circuit Television (CCTV), and Building Telecom System
- \$ 175,000 Purchase Floor Care Equipment
- \$ 75,000 Augment Hot Water Heater
- \$ 775,000 Replace Carpeting

2020

\$1,000,000 Concession Stand and Signage Improvements

2021

\$ 275,000 Install LED Meeting Room Signage

2022

- \$ 50.000 Window Treatments/Third Floor
- \$ 50,000 Re-seal Concrete and Fill Cracks
- \$ 150,000 Upgrade Kitchen Bakery and Washing Area

2023:

\$ 200,000 Upgrade Kitchen Catering Equipment

| | | 2019 | 2020 | 2021 | 2022 | 2023 | 2024 | Total |
|-----------------------------|--|-------|-------|------|------|------|------|-------|
| Revenue Sources | Fund | | | | | | | |
| SOA Grant Revenue-Direct | 401900 - Areawide General CIP Grant | 1,125 | 1,000 | 275 | 250 | 200 | - | 2,850 |
| Total | (in thousands) | 1,125 | 1,000 | 275 | 250 | 200 | - | 2,850 |

Deteriorated Properties Remediation

Project ID PW2012057 Department Maintenance & Operations

Project TypeRehabilitationStart DateJuly 2019LocationAssembly: Areawide, HD-SD:End DateJune 2024

Community-wide, Community: Areawide

Description

This project will evaluate and restore hazardous derelict buildings to a safe condition. Removal of various blighted and deteriorated structures.

Comments

Several abandoned derelict building throughout the Municipality present a public hazard in their current state of disrepair. These building attract undesirable activities, present a fire hazard, and have various structural problems which will increase in severity without taking measures to remediate the hazards. The Municipality funded \$200,000 in the 2018 operations budget to support this program.

| | | 2019 | 2020 | 2021 | 2022 | 2023 | 2024 | Total |
|-----------------------------|--|------|------|------|------|------|------|-------|
| Revenue Source | s Fund | | | | | | | |
| SOA Grant Revenue-Direct | 401900 - Areawide General CIP Grant | 900 | - | - | - | - | - | 900 |
| То | tal (in thousands) | 900 | - | - | - | - | - | 900 |
| O & M Costs | | | | | | | | |
| Supplies | | - | 2 | 2 | 2 | 2 | 2 | 10 |
| To | tal (in thousands) | - | 2 | 2 | 2 | 2 | 2 | 10 |

Egan Center Upgrades

Project ID MOD07511 Department Maintenance & Operations

Project TypeReplacementStart DateJuly 2019LocationAssembly: Areawide, 18-I: Spenard, Community: AreawideEnd DateJune 2024

Description

The original building systems and amenities are aging and costly to repair with parts quickly becoming obsolete. An upgrade to newer systems components is much needed to ensure that the facility can continue to be used for its intended purpose. Other upgrades are necessary to meet facility objectives as well.

Comments

The Egan Center is one of Anchorage's premier cultural institutions completed in 1983 during the "Project 80's" era when the State of Alaska used its new oil earnings to significantly invest in public facilities which were lacking prior to that time. Now that the facility is over 25 years old, state funding is requested for capital renovations necessary to protect the State's original investment in this facility that has served Anchorage and Alaska so well.

2019:

\$ 225,000 Remodel of Fixed Concession Stand

2021:

\$ 75,000 Replace Main Lobby Directory

2022

- \$ 125,000 Replace Combi-Therm Ovens
- \$ 75,000 Replace Exterior Stainless Steel @ Entry

2023

- \$ 350,000 Replace Carpeting
- \$ 300,000 LED Meeting Room Entrance Signage

| | | 2019 | 2020 | 2021 | 2022 | 2023 | 2024 | Total |
|-----------------------------|--|------|------|------|------|------|------|-------|
| Revenue Sources | Fund | | | | | | | |
| SOA Grant Revenue-Direct | 401900 - Areawide General CIP Grant | 225 | - | 75 | 200 | 650 | - | 1,150 |
| Total | (in thousands) | 225 | - | 75 | 200 | 650 | - | 1,150 |

Facility Safety/Code Upgrades

Project ID PW129005 Department Maintenance & Operations

Project TypeImprovementStart DateJuly 2019LocationAssembly: Areawide, HD 50: AnchorageEnd DateJune 2024

Areawide, Community: Areawide

Description

With our older buildings constantly encountering safety and code issues it is beyond the scope of maintenance budgets to correct the problems. This funding will help install various safety and code upgrades to Municipal facilities, i.e. sprinkler bracing; seismic bracing; lead/asbestos abatement; electrical; heating, ventilation, and air conditioning (HVAC); mechanical upgrades; handicap accessibility improvements; roof replacement; and energy efficiency upgrades. These projects have been recommended by the MOA insurance carrier and Risk Management.

Comments

Many of the Municipal Facilities are between 20 and 50 years old.

2019:

\$ 350,000 Upgrade Welding Bay & Code Upgrades

\$ 140,000 West High Pool LED Lighting Upgrade

| | | 2019 | 2020 | 2021 | 2022 | 2023 | 2024 | Total |
|--------------------|---|------|-------|-------|-------|-------|-------|--------|
| Revenue Sources | Fund | | | | | | | |
| Bond Sale Proceeds | 401100 - Areawide General CIP Bond | 490 | 2,000 | 2,000 | 2,000 | 2,000 | 2,000 | 10,490 |
| Total (| (in thousands) | 490 | 2,000 | 2,000 | 2,000 | 2,000 | 2,000 | 10,490 |

Fleet Maintenance Replacement Purchases

Project ID MOD07028 Department Maintenance & Operations

Project TypeReplacementStart DateJanuary 2019LocationAssembly: Areawide, HD 50: AnchorageEnd DateDecember 2024

Areawide, Community: Areawide

Description

Fleet Maintenance provides various Municipal General Government agencies with appropriate vehicles and equipment to deliver respective public services. Vehicles and equipment referenced are replacements of existing fleet inventory and have met their useful lives. Vehicles used beyond their useful lives can experience frequent down time and high maintenance costs if not replaced in a timely fashion. The other funding source will come from the Net Assets account in the Fleet Fund that is primarily funded with contributions from other funds.

Comments

2019 Fleet Vehicle Replacements \$2,300,000 PROJECTED BUY: \$1,500,000 - 25 APD, \$800,000 - 3 Heavy Equipment

2020 Fleet Vehicle Replacements \$5,384,000 PROJECTED BUY: \$3,289,000 -75 APD, \$1,390,000 - 8 Heavy Equipment, \$705,000 - 19 General Govt Light Equip

2021 Fleet Vehicle Replacements \$9,826,000 PROJECTED BUY: \$4,892,000 - 103 APD, \$3,829,000 - 17 Heavy Equipment, \$1,105,000 - 30 General Govt Light Equip

2022 Fleet Vehicle Replacements \$6,746,000 PROJECTED BUY: \$2,568,000 - 55 APD, \$4,136,000 - 13 Heavy Equipment, \$42,000 - 1 General Govt Light Equip

2023 Fleet Vehicle Replacements \$4,440,000 PROJECTED BUY: \$1,516,000 - 31 APD, \$2,892,000 - 13 Heavy Equipment, \$32,000 - 1 General Govt Light Equip

2024 Fleet Vehicle Replacements \$5,082,000 PROJECTED BUY: \$2,222,000 - 44 APD, \$2,279,000 - 6 Heavy Equipment, \$581,000 - 16 General Govt Light Equip

| | | 2019 | 2020 | 2021 | 2022 | 2023 | 2024 | Total |
|--------------------------------|---|-------|-------|-------|-------|-------|-------|--------|
| Revenue Sources | Fund | | | | | | | |
| Contributions from Other Funds | 601800 - Equipment Maintenance CIP | 2,300 | 5,384 | 9,826 | 6,746 | 4,440 | 5,082 | 33,778 |
| Total | (in thousands) | 2,300 | 5,384 | 9,826 | 6,746 | 4,440 | 5,082 | 33,778 |

Fleet Maintenance Shop

Project ID MOD07510 Department Maintenance & Operations

Project TypeReplacementStart DateJuly 2019LocationAssembly: Areawide, HD 50: AnchorageEnd DateJune 2024

Areawide, Community: Areawide

Description

Renovate Fleet Maintenance shops.

Comments

Refurbish fleet maintenance facility.

\$750,000 Renovate Purchased Facilities.

The current Fleet Maintenance Shops at 4333 Bering Street lack space for current operations. The existing buildings are over 30 years old and do not meet the standards for a modern maintenance shop responsible for maintaining a fleet of over 1,000 vehicles including police vehicles and snow removal equipment.

| | | 2019 | 2020 | 2021 | 2022 | 2023 | 2024 | Total |
|-----------------------------|---|------|------|------|------|------|------|-------|
| Revenue Sources | Fund | | | , | | | | |
| SOA Grant Revenue-Direct | 601800 - Equipment Maintenance CIP | 750 | - | - | - | - | - | 750 |
| Tot | al (in thousands) | 750 | - | - | - | - | - | 750 |
| O & M Costs | | | | | | | | |
| Supplies | | - | 10 | 16 | 16 | 16 | 16 | 74 |
| Tot | al (in thousands) | - | 10 | 16 | 16 | 16 | 16 | 74 |

Girdwood Multipurpose Community Facility

Project ID PW2013033 Department Maintenance & Operations

Project TypeNewStart DateJuly 2019LocationAssembly: Section 6, Seats J & K, 27-N:End DateJune 2024

Basher, Community: Girdwood Valley

Description

The proposed Girdwood Multi-Use Center is a quantum step in infrastructure growth for Girdwood. The project is spearheaded by Turnagain Arm Service Coalition (TASC), a cooperative group consisting of Girdwood Health Clinic, Inc., Little Bears Playhouse, Inc., and Girdwood Community and Recreation Center Task Force. The group is driven by the vision of a vibrant community anchor in the Girdwood South Townsite area that will serve not only the Girdwood community but the Four Valleys and visitors, and be an outstanding asset to the economic engine that is the Girdwood recreational complex. The Municipality of Anchorage has shown support by reserving a 6.8 acre tract in the South Townsite. TASC will participate in the Rasmuson Foundation pre-development process. In 2014 the Girdwood Community requested \$2,793,570 to launch design, review, permitting and geotechnical site work; with inflation the current request is for \$2,856,000.

Comments

Note: project added to the 2014 CIB via Assembly amendment #22.

| Version | 2019 | Approved |
|---------|------|----------|
|---------|------|----------|

| | | 2019 | 2020 | 2021 | 2022 | 2023 | 2024 | Total |
|-----------------------------|--|-------|--------|------|------|------|------|--------|
| Revenue Sources | Fund | | , | , | , | , | , | |
| SOA Grant Revenue-Direct | 406900 - Girdwood Valley SA CIP Grant | 2,856 | 17,500 | - | - | - | - | 20,356 |
| Tota | al (in thousands) | 2,856 | 17,500 | - | - | - | - | 20,356 |
| O & M Costs | | | | | | | | |
| Operating Supplies | ; | - | - | 12 | 25 | 25 | 25 | 87 |
| Tota | al (in thousands) | - | - | 12 | 25 | 25 | 25 | 87 |

Major Municipal Facility Fire Alarm System Replacement Phase III

Project ID MOD08301 Department Maintenance & Operations

Project TypeReplacementStart DateJuly 2019LocationAssembly: Areawide, HD 50: AnchorageEnd DateJune 2024

Areawide, Community: Areawide

Description

The Municipality of Anchorage is seeking a \$500,000 capital maintenance grant to replace outdated fire alarm system panels in selected major municipal facilities.

Comments

The aged components the fire system need to be upgraded based on the lack of available replacement parts, the use of hard wiring instead of fiber optics or wireless, and the cost of repairs to this aging system.

Legislative Scope

The fire alarm systems are all integrated and report to one panel located in the Z.J. Loussac Library. The central panel in the library has been updated while fire alarm panels in the various municipal buildings need to be updated to newer technology to fully realize functional fire safety improvements.

| | | 2019 | 2020 | 2021 | 2022 | 2023 | 2024 | Total |
|-----------------------------|--|------|------|------|------|------|------|-------|
| Revenue Sources | Fund | | | | | | | |
| SOA Grant Revenue-Direct | 401900 - Areawide General CIP Grant | 500 | - | - | - | - | - | 500 |
| Total | (in thousands) | 500 | - | - | - | - | - | 500 |

Major Municipal Facility Upgrade Projects

Project ID MOD07013 Department Maintenance & Operations

Project TypeImprovementStart DateJuly 2019LocationAssembly: Areawide, HD 50: AnchorageEnd DateJune 2024

Areawide, Community: Areawide

Description

The Municipality owns several aging major facilities constructed in the 1980's and earlier that are in need of refurbishment. Roofs, electrical, and mechanical systems have reached their normal like expectancy and are in need of replacement. Building code upgrades are also needed to bring facilities up to current standards and enhance public safety.

Comments

The Municipality increased local funding for major facility upgrades in 2004 when annual State grant funding for various MOA facilities was discontinued. Since that time, local funds have been the primary source for many, much needed building repairs. This funding could provide local match funds for State grant funds to help alleviate growing deferred maintenance projects.

The funding source of \$476K will come as a contribution from the Areawide Operating Fund.

The following list of Major Municipal Facility Upgrades may be included for budget period 2019 (2019 thru 2024 Maj. Projects reprioritized and identified at respective year's capital budget preparation).

2019: VARIOUS FACILITIES:

\$100,000 Emergency Repairs

\$150,000 Mechanical/Heating, Ventilation, and Air Conditioning (HVAC) Upgrades

- \$ 40,000 Parking Lot/Paving Repairs
- \$ 50,000 Emergency Roof Repairs
- \$ 50,000 Energy Conservation Upgrades
- \$ 40,000 Refurbish Building Exteriors

VARIOUS FIRE STATIONS:

\$ 35,000 Emergency Repairs

SWIMMING POOLS:

\$ 100,000 Install Automated Building Controls

TRANSIT MAINTENANCE:

\$ 45,000 Power Wash Maintenance Buildings

| | | 2019 | 2020 | 2021 | 2022 | 2023 | 2024 | Total |
|------------------------------|--|------|------|------|------|------|------|-------|
| Revenue Sources | Fund | , | , | , | , | , | , | |
| Unrestricted Contribution | 401800 - Areawide General CIP Contributions | 476 | 476 | 476 | 476 | 476 | 476 | 2,856 |
| Tota | al (in thousands) | 476 | 476 | 476 | 476 | 476 | 476 | 2,856 |

Major Municipal Facility Upgrade Projects - Deferred

Project ID MOD07010 Department Maintenance & Operations

Project TypeImprovementStart DateJuly 2019LocationAssembly: Areawide, HD 50: AnchorageEnd DateJune 2024

Areawide, Community: Areawide

Description

The Municipality is attempting to "catch up" on years of deferred maintenance projects within its aging facility inventory. Most of these facilities are 20-30 years old, and have reached the normal life expectancy of the buildings' major systems.

Comments

The Municipality of Anchorage is seeking a \$1.2 million capital maintenance grant to address facility maintenance needs that have been deferred for many years and are now in need of completion. For 2019, \$1.2 million worth of capital maintenance needs for municipal facilities have been identified, \$586 thousand is budgeted from local capital funds and is available as local matching funds if needed.

2019: Deferred. Muni. Fac. Repair/Upgrade Projects

FIRE STATIONS:

\$350,000 Design and remedy wastewater drainage/Fire Training Center

ANCHORAGE SENIOR CENTER: \$50,000 Safety and Code Upgrades

CHUGIAK SENIOR CENTER:

\$400,000 Upgrade Heating, Ventilation, and Air Conditioning (HVAC) pneumatic controls

RUSSIAN JACK GREENHOUSE:

\$300,000 Replace roofs and renovate exterior

ANIMAL CONTROL:

\$100,000 Replace vinyl flooring and repaint kennel floor

| | | 2019 | 2020 | 2021 | 2022 | 2023 | 2024 | Total |
|-----------------------------|--|-------|-------|-------|-------|------|-------|-------|
| Revenue Sources | Fund | | | | | | | |
| SOA Grant Revenue-Direct | 401900 - Areawide General CIP Grant | 1,200 | 1,415 | 1,350 | 1,200 | 450 | 1,200 | 6,815 |
| Total | (in thousands) | 1,200 | 1,415 | 1,350 | 1,200 | 450 | 1,200 | 6,815 |

Performing Arts Center Upgrades

Project ID MOD08304 Department Maintenance & Operations

Project TypeImprovementStart DateJuly 2019LocationAssembly: Areawide, 18-I: Spenard,End DateJune 2024

Community: Areawide

Description

The Anchorage Center for the Performing Arts is one of Anchorage's premier cultural institutions and a cultural destination for all of Alaska. Now over 20 years old, significant upgrades are necessary to continue safe and efficient operation of the facility into the future.

Comments

Proposed projects by year:

2019:

- \$1,200,000 Replace/Upgrade Fire Detection System
- \$ 450,000 Replace HVAC System Phase II
- \$ 150,000 Replace Regional Transmitting System
- \$1,000,000 Seismic Bracing
- \$ 50,000 Replace Harrison Lobby Column Lights
- \$ 150,000 Upgrade Fire Curtains (Atwood, Discovery, & Laurence)
- \$ 350,000 Replace Theatrical Curtains (Atwood, Discovery, & Laurence)
- \$ 175,000 Replace Exterior Column & Lighting
- \$ 175,000 Upgrade Lobby Sound & Speaker System

2020:

- \$ 150,000 Replace Harrison Lobby Stairway Carpet
- \$ 100,000 Replace Discovery Theatre Carpet
- \$ 175,000 Upgrade Security System
- \$ 400,000 Re-tile Public Bathroom Floors
- \$ 225,000 Upgrade Sennheiser System
- \$ 225,000 Upgrade Loading Dock
- \$ 400,000 Digitize Sound System Phase I
- \$ 200,000 Replace Gottstein Theatre Column Lights & Carpet

2021:

- \$ 650,000 Digitize Sound System Phase II
- \$ 700,000 Replace Discovery Theatre Pit Lift & Deck
- \$ 150,000 Upgrade Theatre Rigging Systems
- \$ 100,000 Re-tile Turquoise Lobby Floors
- \$ 150,000 Replace Sydney Laurence Sound Door
- 75,000 Install Sydney Laurence Acoustic Treatments
- \$ 75,000 Motorize Atwood & Discovery Curtains

2022:

- \$1,050,000 Paint Exterior
- \$ 425,000 Replace Poppy Carpet
- \$ 525,000 Replace Atwood Seat Fabric

2023:

- \$ 650,000 Upgrade Lobby Elevators
- \$ 675,000 Replace Exterior & Interior Doors
- \$ 275,000 Paint Interior Theatres
- \$ 100,000 Replace Man Lifts
- \$ 75,000 Replace Lighting Rails Atwood & Discovery
- \$ 50,000 Upgrade Booster Water Pump
- \$ 25,000 Complete Harrison Lobby Restroom

Performing Arts Center Upgrades

| Version 2019 Appro | oved | | | | | | | |
|-----------------------------|--|-------|-------|-------|-------|-------|------|--------|
| | | 2019 | 2020 | 2021 | 2022 | 2023 | 2024 | Total |
| Revenue Sources | Fund | | | | | | | |
| SOA Grant Revenue-Direct | 401900 - Areawide General CIP Grant | 3,700 | 1,875 | 1,900 | 2,000 | 1,850 | - | 11,325 |
| Total | (in thousands) | 3,700 | 1,875 | 1,900 | 2,000 | 1,850 | - | 11,325 |

Pool Filtration System

Project ID PW2012003 Department Maintenance & Operations

Project TypeImprovementStart DateJuly 2019LocationAssembly: Areawide, HD 50: AnchorageEnd DateJune 2024

Areawide, Community: Anc Parks & Rec

Commission

Description

Replacing pool filtering systems will increase the efficiency and safety of the pools. The new system will allow filter media to be replaced without closing pool.

Comments

All of the Pools have different kinds of filtering systems. Standardizing the pool filtration system will improve maintenance, efficiencies, and decrease pool down time.

\$2,000,000 Replace Pool Filtration Systems

| | | 2019 | 2020 | 2021 | 2022 | 2023 | 2024 | Total |
|-----------------------------|--|-------|------|------|------|------|------|-------|
| Revenue Sources | Fund | | | | | | | |
| SOA Grant Revenue-Direct | 461900 - Anch Bowl Parks & Rec SA CIP Grant | 2,000 | - | - | - | - | - | 2,000 |
| Total | (in thousands) | 2,000 | - | - | - | - | - | 2,000 |

Porcupine Building Roof Replacement

Project ID MO2017012 Department Maintenance & Operations

Project Type Replacement Start Date May 2019

Location End Date September 2021

Description

Porcupine Building, 3001 Porcupine Drive, roof replacement.

Comments

The building is the former Oil and Gas Office Building and was purchased from the State of Alaska in 2011. In 2008, prior to the purchase of the building by the MOA, the roof was inspected and determined to be at the end of its useful life. 10 years later, after patching those areas that leaked, the roof needs to be replaced as soon as possible to protect the 12,000 square feet of interior space. Currently, the building is leased to a non-profit group that works with disadvantaged citizens and native youth for education in life and work skills. This non-profit entity is renovating the interior of the building and has painted the exterior. A new roof is needed to preserve the expected useful like of the building.

| | | 2019 | 2020 | 2021 | 2022 | 2023 | 2024 | Total |
|--------------------|---|------|------|------|------|------|------|-------|
| Revenue Sources | Fund | | | | | | | |
| Bond Sale Proceeds | 401100 - Areawide General CIP Bond | 500 | - | - | - | - | - | 500 |
| Total | (in thousands) | 500 | - | - | - | - | _ | 500 |

Reeve Blvd Street Maintenance Facility

Project ID PW2012058 Department Maintenance & Operations

Project TypeNewStart DateJuly 2019LocationAssembly: Section 2, Seats A & C, 18-I:End DateJune 2024

Spenard, Community: ARDSA Councils

Description

Design and construct a new Street Maintenance satellite facility off Reeve Boulevard near downtown Anchorage and the Central Business District. This project would fund construction of a new Street Maintenance satellite facility in north Anchorage near downtown to provide additional staging of personnel and snow removal equipment. The new facility would improve response times for work orders and snow removal operations in the downtown Central Business District and north Anchorage locations. An additional staging facility in north Anchorage and near downtown will reduce mobilization efforts transporting heavy equipment across town, and reduce fuel costs. Currently nearly all the maintenance equipment is located at our Northwood Drive/International Airport Road location and requires a significant commute to/from many work locations.

Comments

Funding for this project will go towards design and construction of a new Street Maintenance satellite facility off Reeve Boulevard near downtown Anchorage and the Central Business District. A new Street Maintenance satellite facility in north Anchorage near downtown will provide additional staging of personnel and snow removal equipment which will improve response times for work orders and snow removal operations in the downtown Central Business District and north Anchorage neighborhoods.

| Varsian | 2010 | Approved |
|---------|------|----------|
| version | 7019 | ADDIOVED |

| | | 2019 | 2020 | 2021 | 2022 | 2023 | 2024 | Total |
|-----------------------------|--------------------------------|-------|------|------|------|------|------|-------|
| Revenue Sources | Fund | | | 1 | , | 1 | | |
| SOA Grant Revenue-Direct | 441900 - ARDSA CIP Grant | 2,300 | - | - | - | - | - | 2,300 |
| Tota | l (in thousands) | 2,300 | - | • | • | - | • | 2,300 |
| O & M Costs | | | | | | | | |
| Supplies | | - | 12 | 24 | 25 | 26 | 26 | 113 |
| Tota | l (in thousands) | - | 12 | 24 | 25 | 26 | 26 | 113 |

Replace Glacier City Hall and Little Bears Facilities - Girdwood

Project ID PW2012002 Department Maintenance & Operations

Project TypeReplacementStart DateJuly 2019LocationAssembly: Section 6, Seats J & K, 27-N:End DateJune 2024

Basher, Community: Girdwood Valley

Description

Facilities are unsafe and may collapse if snow is allowed to build up on roofs. Tenant will not be allowed to enter facility until snow is cleaned from roof.

Comments

Buildings were analyzed by a structural engineer. Both facilities do not meet design standards for snow load.

Glacier City Hall/Little Bear Facilities \$1,500,000 Demolish Existing Buildings/Construct New Facility

| | | 2019 | 2020 | 2021 | 2022 | 2023 | 2024 | Total |
|-----------------------------|--|-------|------|------|------|------|------|-------|
| Revenue Source | s Fund | | | | | | | |
| SOA Grant Revenue-Direct | 406900 - Girdwood Valley SA CIP Grant | 1,500 | - | - | - | - | - | 1,500 |
| То | tal (in thousands) | 1,500 | - | - | - | - | - | 1,500 |
| O & M Costs | | | | | | | | |
| Supplies | | - | 3 | 6 | 7 | 7 | 7 | 30 |
| То | tal (in thousands) | - | 3 | 6 | 7 | 7 | 7 | 30 |

Security Fencing at Old ANMC Hospital Property

Project ID PW2012050 Department Maintenance & Operations

Project TypeImprovementStart DateJuly 2019Location18-I: Spenard, Community: DowntownEnd DateJune 2024

Description

Install security fencing at old Alaska Native Medical Center (ANMC) property to prevent trespassing and other unsavory activities on grounds.

Comments

Damage to the existing fence has been constant as trespassers seek access to the property to establish camps.

| | | 2019 | 2020 | 2021 | 2022 | 2023 | 2024 | Total |
|-----------------------------|--|------|------|------|------|------|------|-------|
| Revenue Sources | Fund | , | , | 1 | , | , | , | |
| SOA Grant Revenue-Direct | 401900 - Areawide General CIP Grant | 200 | - | - | - | - | - | 200 |
| Tota | l (in thousands) | 200 | - | - | - | - | - | 200 |
| O & M Costs | | | | | | | | |
| Supplies | | - | 2 | 2 | 2 | 2 | 2 | 10 |
| Tota | l (in thousands) | - | 2 | 2 | 2 | 2 | 2 | 10 |

Sullivan Arena Facility Upgrades

Project ID MOD08307 Department Maintenance & Operations

Project TypeRenovationStart DateJuly 2019LocationAssembly: Areawide, 18-I: Spenard,End DateJune 2024

Community: Areawide

Description

Fire and security systems are necessary for continued public safety; exterior and interior renovations are necessary to protect the facility, and to insure a continued positive experience for building users. Various mechanical upgrades are necessary as original systems age and parts become obsolete.

Comments

Completed in 1983 with State grant funding, Sullivan Arena is Anchorage's premier large event venues. Now 35 years old, capital renovations are necessary to protect the State's investment.

2019

- \$ 75,000 Replace Riding Floor Scrubber
- \$ 50,000 Replace Computer Network Server
- \$ 90,000 Upgrade Security Camera System
- \$ 175,000 Replace Concession Counters
- \$ 125,000 Replace Zamboni
- \$ 300,000 Replace Exterior/Interior Doors and Locking Systems
- \$ 125,000 Replace Folding Chairs Phase I

2020:

- \$ 275,000 Exterior Sidewalk Repairs
- \$ 150,000 Repaint Exterior

2021:

- \$ 100,000 Lighting Upgrades
- \$ 65,000 Replace Computers and Software Phase II
- \$ 150,000 Replace Exterior Administration Stairway
- \$ 100,000 Replace Parking Lot Equipment
- \$ 350,000 Parking Lot Repairs/Upgrades

2022:

\$ 80,000 Replace Trash Compactor

2023

- \$ 150,000 Upgrade Concession Equipment
- \$ 125,000 Replace Zamboni

| | | 2019 | 2020 | 2021 | 2022 | 2023 | 2024 | Total |
|-----------------------------|--|------|------|------|------|------|------|-------|
| Revenue Sources | Fund | | | | | | | |
| SOA Grant Revenue-Direct | 401900 - Areawide General CIP Grant | 940 | 425 | 765 | 80 | 275 | - | 2,485 |
| Total | (in thousands) | 940 | 425 | 765 | 80 | 275 | - | 2,485 |

Underground Contaminated Site Remediation

Project ID MOD07027 Department Maintenance & Operations

Project TypeImprovementStart DateJuly 2019LocationAssembly: Areawide, HD 50: AnchorageEnd DateJune 2024

Areawide, Community: Areawide

Description

The once accepted practice of storing hazardous petroleum products in unprotected single-walled underground storage tanks has resulted in a number of sites where the tanks leaked and contaminated the sites. The majority of these contaminated sites have been cleaned up but there are several that are still remaining. The Municipality of Anchorage is dedicated to removing the contamination from these sites and restoring them to their natural uncontaminated environment with the help of the requested funding. The Municipality of Anchorage is seeking a \$1,500,000 capital maintenance grant to continue the Municipality's efforts toward remediation of contaminated underground sites and to maintain regulatory compliance with all of our fueling sites.

Comments

The Municipality has multiple petroleum contaminated sites that require remediation. These sites include, for example, the New Anchorage Jail, Brother Francis Shelter, Bering Street Maintenance, Transit Maintenance, and Old Fire Station 7. The Municipality also has (1) 20,000 gallon single walled catholically protected steel tank that is beyond its useful life and must be replaced in the near future and obsolete tank monitoring systems that are used for regulatory Environmental Protection Agency (EPA) and State of Alaska (SOA) Department of Environmental Conservation (DEC) compliance.

\$1,500,000 Underground Storage Tank Removal/Replacement/MOA Properties

| Version | 2019 | Approved |
|---------|------|----------|
|---------|------|----------|

| | | 2019 | 2020 | 2021 | 2022 | 2023 | 2024 | Total |
|-----------------------------|--|-------|------|------|------|------|------|-------|
| Revenue Sources | Fund | | | | | | | |
| SOA Grant Revenue-Direct | 401900 - Areawide General CIP Grant | 1,500 | - | - | - | - | - | 1,500 |
| Total | (in thousands) | 1,500 | - | - | - | - | - | 1,500 |

2019 Capital Improvement Budget Parks & Recreation Department

(in thousands)

| Projects | Bonds | State | Federal | Other | Total |
|--|----------|-------|---------|-------|-------|
| Beach Lake Lodge and Cabin Improvements | _ | - | - | 100 | 100 |
| Beach Lake Road Improvements | - | - | - | 400 | 400 |
| Campbell Creek Trail Rehabilitation and Way Finding | 750 | - | - | - | 750 |
| Chester Creek Complex Facility Safety, Security and ADA Upgrades | 400 | - | - | - | 400 |
| Chugiak Pool Improvements and Equipment | - | - | - | 250 | 250 |
| Cuddy Family Midtown Park Warming Facility | 250 | - | - | - | 250 |
| Dave Rose Park - Parking Lot Expansion | 50 | - | - | - | 50 |
| Dog Park(s) Planning and Development | - | - | - | 300 | 300 |
| Elderberry Park | 500 | - | - | - | 500 |
| Facility Safety Upgrades | 200 | - | - | - | 200 |
| Government Hill Community-wide Park Plan and Improvements | 150 | - | - | - | 150 |
| Hamilton Park Trail and Playground Renovation | 200 | - | - | - | 200 |
| Northeast Connector Trail | 300 | - | 1,400 | - | 1,700 |
| Russian Jack Springs Park Safety and ADA Improvements | 350 | - | - | - | 350 |
| Security Cameras | - | - | - | 70 | 70 |
| Tikishla Park | 400 | - | - | - | 400 |
| Ure Park Improvements | 100 | - | - | - | 100 |
| William B Lyons Park Playground Installation | 300 | - | - | - | 300 |
| Tot | al 3,950 | - | 1,400 | 1,120 | 6,470 |

2019 - 2024 Capital Improvement Program Parks & Recreation Department

(in thousands)

| Projects | Year | Bonds | State | Federal | Other | Total |
|---|--------|-------|-------|---------|-------|-------|
| Chugiak Fire | | | | | | |
| Mirror Lake - Parking Lot Rehabilitation and Striping | 2023 | - | - | - | 500 | 500 |
| Eagle River Parks & Recreation | | | | | | |
| Beach Lake Lodge and Cabin Improvements | 2019 | - | - | - | 100 | 100 |
| Beach Lake Park NW 1/4 Section 25 | 2020 | - | - | - | 400 | 400 |
| | 2021 _ | - | - | - | 400 | 400 |
| | | - | - | - | 800 | 800 |
| Beach Lake Road Improvements | 2019 | - | - | - | 400 | 400 |
| Chugiak Pool Improvements and Equipment | 2019 | - | - | - | 250 | 250 |
| Dog Park(s) Planning and Development | 2019 | - | - | - | 300 | 300 |
| Loretta French Park - Parking lot | 2022 | - | - | - | 50 | 50 |
| Maintenance Equipment | 2020 | - | - | - | 200 | 200 |
| Maintenance Shop - Fish Hatchery Road - Acquisition | 2020 | - | - | - | 500 | 500 |
| | 2021 | - | - | - | 250 | 250 |
| | 2022 _ | - | - | - | 250 | 250 |
| | | - | - | - | 1,000 | 1,000 |
| McDonald Center - Driveway Rehabilitation | 2024 | - | - | - | 250 | 250 |
| Oberg Soccer Fields - Parking Rehabilitation and Safety/Security Lighting | 2021 | - | - | - | 500 | 500 |
| Peters Creek/Marianna Koehler - Parking rehabilitation | 2024 | - | - | - | 250 | 250 |
| Security Cameras | 2019 | - | - | - | 70 | 70 |
| Town Square Park - Pathway and Parking Rehabilitation | 2022 | - | - | - | 100 | 100 |
| Parks Development | | | | | | |
| Athletic Field Safety Improvements | 2022 | 150 | _ | - | - | 150 |
| , , | 2023 | 150 | - | - | - | 150 |
| | 2024 | 150 | - | - | - | 150 |
| | _ | 450 | - | - | - | 450 |
| Centennial Camper Park | 2020 | 250 | - | - | - | 250 |

2019 - 2024 Capital Improvement Program Parks & Recreation Department

(in thousands)

| Projects | Year | Bonds | State | Federal | Other | Total |
|--|--------|-------|-------|---------|-------|-------|
| Centennial Camper Park | 2021 | 500 | - | - | - | 500 |
| | | 750 | - | - | - | 750 |
| Chanshtnu Muldoon Park, Phase III | 2020 | 500 | - | - | - | 500 |
| | 2021 | 250 | - | - | - | 250 |
| | 2022 | 250 | - | - | - | 250 |
| | | 1,000 | - | - | - | 1,000 |
| Chester Creek Complex Facility Safety, Security and ADA Upgrades | 2019 | 400 | - | - | - | 400 |
| | 2021 | 500 | - | - | - | 500 |
| | 2022 | 750 | - | - | - | 750 |
| | 2023 | 750 | - | - | - | 750 |
| | 2024 _ | 500 | - | - | - | 500 |
| | | 2,900 | - | - | - | 2,900 |
| Cuddy Family Midtown Park Warming Facility | 2019 | 250 | - | - | - | 250 |
| Dave Rose Park - Parking Lot Expansion | 2019 | 50 | - | - | - | 50 |
| Davis Park Upgrades | 2021 | 350 | - | - | - | 350 |
| Elderberry Park | 2019 | 500 | - | - | - | 500 |
| | 2020 | 250 | - | - | - | 250 |
| | _ | 750 | - | - | - | 750 |
| Facility Safety Upgrades | 2019 | 200 | - | - | - | 200 |
| | 2020 | 100 | - | - | - | 100 |
| | 2021 | 100 | - | - | - | 100 |
| | _ | 400 | - | - | - | 400 |
| Government Hill Community-wide Park Plan and Improvements | 2019 | 150 | - | - | - | 150 |
| | 2020 | 100 | - | - | - | 100 |
| | 2021 | 150 | - | - | - | 150 |
| | 2024 | 300 | - | - | - | 300 |
| | | 700 | - | - | - | 700 |
| Hamilton Park Trail and Playground Renovation | 2019 | 200 | - | - | - | 200 |
| Parking Lot Upgrades | 2023 | 250 | - | - | - | 250 |
| | 2024 | 250 | - | - | - | 250 |
| | _ | 500 | - | - | - | 500 |
| Playground Development - All-Inclusive | 2022 | 600 | - | - | - | 600 |
| | 2023 | 900 | - | - | - | 900 |
| | | | | | | |

2019 - 2024 Capital Improvement Program Parks & Recreation Department

(in thousands)

| Projects | Year | Bonds | State | Federal | Other | Total |
|---|------|-------|-------|---------|-------|-------|
| Playground Development - All-Inclusive | 2024 | 900 | - | - | - | 900 |
| | _ | 2,400 | - | - | - | 2,400 |
| Russian Jack Springs Park Safety and ADA Improvements | 2019 | 350 | - | - | - | 350 |
| · | 2020 | 500 | - | - | - | 500 |
| | 2021 | 500 | - | - | - | 500 |
| | 2022 | 500 | - | - | - | 500 |
| | 2023 | 500 | - | - | - | 500 |
| | _ | 2,350 | - | - | - | 2,350 |
| South Anchorage Sports Park, Phase III, Construction of Bike Park | 2021 | 500 | - | - | - | 500 |
| Spenard Recreation Center Improvements | 2022 | 750 | - | - | - | 750 |
| Taku Park Improvements | 2020 | 500 | - | - | - | 500 |
| Tikishla Park | 2019 | 400 | _ | _ | - | 400 |
| | 2020 | 350 | - | - | - | 350 |
| | _ | 750 | - | - | - | 750 |
| University Lake Park | 2020 | 250 | - | - | - | 250 |
| Ure Park Improvements | 2019 | 100 | - | - | - | 100 |
| | 2020 | 200 | - | - | - | 200 |
| | _ | 300 | - | - | - | 300 |
| William B Lyons Park Playground Installation | 2019 | 300 | - | - | - | 300 |
| Trails | | | | | | |
| Campbell Creek Trail Rehabilitation and Way Finding | 2019 | 750 | - | - | - | 750 |
| | 2020 | 750 | - | - | - | 750 |
| | 2021 | 750 | - | - | - | 750 |
| | _ | 2,250 | - | - | - | 2,250 |
| Far North Bicentennial Park Trail Safety Upgrades | 2021 | 250 | - | - | - | 250 |
| | 2024 | 500 | - | - | - | 500 |
| | _ | 750 | - | - | - | 750 |
| Multi-Use Trails Bridge Upgrades | 2022 | 250 | - | - | - | 250 |
| | 2023 | 250 | - | - | - | 250 |
| | 2024 | 500 | | | - | 500 |
| | _ | 1,000 | - | - | - | 1,000 |
| Northeast Connector Trail | 2019 | 300 | - | 1,400 | - | 1,700 |

2019 - 2024 Capital Improvement Program Parks & Recreation Department

(in thousands)

| Projects | Year | Bonds | State | Federal | Other | Total |
|---|-------|--------|-------|---------|-------|--------|
| Storck Park Winter Use Trail Improvements | 2021 | 100 | - | - | - | 100 |
| | Total | 20,800 | - | 1,400 | 4,770 | 26,970 |

Athletic Field Safety Improvements

Project ID PR2017015 Department Parks & Recreation

Project TypeImprovementStart DateJune 2018LocationAssembly: Areawide, HD 50: AnchorageEnd DateOctober 2027

Areawide

Description

Renovation of the fields includes providing replacement of fences/backstops, dugouts, regrading of the field, field repairs, irrigation system, new lighting system and additional parking spaces.

| | | 2019 | 2020 | 2021 | 2022 | 2023 | 2024 | Total |
|----------------------|---|------|------|------|------|------|------|-------|
| Revenue Sources | Fund | | | | | | | |
| Bond Sale Proceeds | 461100 - Anch Bowl Parks & Rec SA CIP Bond | - | - | - | 150 | 150 | 150 | 450 |
| Total | (in thousands) | - | - | - | 150 | 150 | 150 | 450 |
| O & M Costs | | | | | | | | |
| Contr To Other Funds | S | - | - | - | 6 | 6 | 6 | 18 |
| Total (| (in thousands) | - | - | - | 6 | 6 | 6 | 18 |

Beach Lake Lodge and Cabin Improvements

Project ID PR2019023 Department Parks & Recreation

Project TypeImprovementStart DateJanuary 2019LocationEnd DateDecember 2021

Description

Funds will be used to replace the roof, windows, and flooring of the lodge and the windows in the cabins.

| | | 2019 | 2020 | 2021 | 2022 | 2023 | 2024 | Total |
|-----------------------------------|---|------|------|------|------|------|------|-------|
| Revenue Sources | Fund | | | | | | ' | |
| Contributions from Other Funds | 462800 - ER/Chugiak Park & Rec SA CIP Contrib | 100 | - | - | - | - | - | 100 |
| Total | (in thousands) | 100 | - | - | - | - | - | 100 |

Beach Lake Park NW 1/4 Section 25

Project ID PR2019026 Department Parks & Recreation

Project TypeImprovementStart DateJanuary 2020LocationEnd DateDecember 2021

Description

2020 funds will be use to fund park plan priorities, Phase I 2021 funds will be use to fund park plan priorities, Phase II $\,$

| | | 2019 | 2020 | 2021 | 2022 | 2023 | 2024 | Total |
|--------------------------------|---|------|------|------|------|------|------|-------|
| Revenue Sources | Fund | | | ' | | | , | |
| Contributions from Other Funds | 462800 - ER/Chugiak Park & Rec SA CIP Contrib | - | 400 | 400 | - | - | - | 800 |
| Total | (in thousands) | - | 400 | 400 | - | - | - | 800 |

Beach Lake Road Improvements

Project ID PR2019022 Department Parks & Recreation

Project TypeImprovementStart DateJanuary 2019LocationEnd DateDecember 2021

Description

Fill, grade, and rap Beach Lake Road from South Birchwood to Chugiak Dog Mushing Association (CDMA) parking.

| | | 2019 | 2020 | 2021 | 2022 | 2023 | 2024 | Total |
|-----------------------------------|---|------|------|------|------|------|------|-------|
| Revenue Sources | Fund | | | , | | | ' | |
| Contributions from Other Funds | 462800 - ER/Chugiak Park & Rec SA CIP Contrib | 400 | - | - | - | - | - | 400 |
| Total | (in thousands) | 400 | - | - | - | - | - | 400 |

Campbell Creek Trail Rehabilitation and Way Finding

Project ID PR2017004 Department Parks & Recreation

Project TypeRehabilitationStart DateJune 2018

Assembly: Section 4, Seats F & G, End Date October 2022
Assembly: Section 6, Seats J & K, HD
50: Anchorage Areawide, Community:
Areawide, Community: Basher,

Community: Sand Lake, Community:

Taku/Campbell

Description

Location

Funds will be used to rehabilitate priority areas within the trail corridor and implement new way-finding and signage for the trail corridor.

| • | | | | | | | | |
|---|---|------|------|------|------|------|------|-------|
| | | 2019 | 2020 | 2021 | 2022 | 2023 | 2024 | Total |
| Revenue Sources | Fund | | , | | | , | | |
| Bond Sale Proceeds | 461100 - Anch Bowl Parks & Rec SA CIP Bond | 750 | 750 | 750 | - | - | - | 2,250 |
| Total (| (in thousands) | 750 | 750 | 750 | - | - | - | 2,250 |
| O & M Costs | | | | | | | | |
| Contr To Other Funds | 3 | 38 | 38 | 38 | 38 | 38 | - | 190 |
| Total (| (in thousands) | 38 | 38 | 38 | 38 | 38 | - | 190 |

Centennial Camper Park

Project ID PR2019016 Department Parks & Recreation

Project TypeImprovementStart DateJune 2020LocationEnd DateOctober 2025

Description

Centennial Camper Park Improvements - Renovate two bath houses, expand the security system, purchase and install bear resistant food storage containers at tent sites, and install fencing and electronic gates. The bath house renovations includes improved Americans with Disabilities Act (ADA) access, ventilation, plumbing, finishes, and security.

| | 0040 | |
|---------|------|----------|
| version | 2019 | Approved |

| | | 2019 | 2020 | 2021 | 2022 | 2023 | 2024 | Total |
|----------------------|---|------|------|------|------|------|------|-------|
| Revenue Sources | Fund | | | | | | | |
| Bond Sale Proceeds | 461100 - Anch Bowl Parks & Rec SA CIP Bond | - | 250 | 500 | - | - | - | 750 |
| Total | (in thousands) | - | 250 | 500 | - | - | - | 750 |
| O & M Costs | | | | | | | | |
| Contr To Other Funds | | - | 10 | 20 | - | - | - | 30 |
| Total | (in thousands) | - | 10 | 20 | - | - | - | 30 |

Chanshtnu Muldoon Park, Phase III

Project ID PR2019001 Department Parks & Recreation

Project TypeImprovementStart DateJune 2019LocationEnd DateOctober 2021

Description

Chanshtnu Muldoon Park, Phase II of the adopted master plan which includes, bridges, trails, a dog park and other community identified priorities.

| Version 2019 Appro | oved | | | | | | | |
|----------------------|---|------|------|------|------|------|------|-------|
| | | 2019 | 2020 | 2021 | 2022 | 2023 | 2024 | Total |
| Revenue Sources | Fund | | , | , | | 1 | 1 | |
| Bond Sale Proceeds | 461100 - Anch Bowl Parks & Rec SA CIP Bond | - | 500 | 250 | 250 | - | - | 1,000 |
| Total | (in thousands) | - | 500 | 250 | 250 | - | - | 1,000 |
| O & M Costs | | | | | | | | |
| Contr To Other Funds | S | - | 20 | 10 | 10 | - | - | 40 |
| Total | (in thousands) | - | 20 | 10 | 10 | - | - | 40 |

Chester Creek Complex Facility Safety, Security and ADA Upgrades

Project ID PR2019012 Department Parks & Recreation

Project TypeImprovementStart DateJune 2019LocationEnd DateOctober 2023

Description

This project is scheduled to be an ongoing project to provide funding for the improvement of the Chester Creek Complex facilities through improve safety, security, and Americans with Disabilities Act (ADA) upgrades. Improvements include renovation, upgrades, or replacement of major building systems and roof, painting, installation of energy efficient lighting and other environmentally sustainable building components, ADA access improvements, and related work. The individual projects will address health and safety codes, extend the life of the asset, improve access for all, and reduce energy costs.

| Version 2019 Appro | ved | | | | | | | |
|----------------------|---|------|------|------|------|------|------|-------|
| | | 2019 | 2020 | 2021 | 2022 | 2023 | 2024 | Total |
| Revenue Sources | Fund | | , | , | | , | | |
| Bond Sale Proceeds | 461100 - Anch Bowl Parks & Rec SA CIP Bond | 400 | - | 500 | 750 | 750 | 500 | 2,900 |
| Total | (in thousands) | 400 | - | 500 | 750 | 750 | 500 | 2,900 |
| O & M Costs | | | | | | | | |
| Contr To Other Funds | S | 6 | 20 | 30 | 30 | 20 | - | 106 |
| Total | (in thousands) | 6 | 20 | 30 | 30 | 20 | _ | 106 |

Chugiak Pool Improvements and Equipment

Project ID PR2019024 Department Parks & Recreation

Project TypeReplacementStart DateJanuary 2019LocationEnd DateDecember 2021

Description

Replace failing heat exchanger and piping; upgrade the alarm system; replace lockers and pool amenities; assess, design, and replace the pool deck; assess and improve and the pool's mechanical system.

| | | 2019 | 2020 | 2021 | 2022 | 2023 | 2024 | Total |
|-----------------------------------|---|------|------|------|------|------|------|-------|
| Revenue Sources | Fund | | | | | | | |
| Contributions from Other Funds | 462800 - ER/Chugiak Park & Rec SA CIP Contrib | 250 | - | - | - | - | - | 250 |
| Total | (in thousands) | 250 | - | - | - | - | - | 250 |

Cuddy Family Midtown Park Warming Facility

Project ID PR2019004 Department Parks & Recreation

Project TypeNewStart DateJune 2019LocationEnd DateOctober 2023

Description

In partnership with private donors, park bond funds will be used to help construct a warming facility for the speed skating oval.

| | | 2019 | 2020 | 2021 | 2022 | 2023 | 2024 | Total |
|----------------------|---|------|------|------|------|------|------|-------|
| Revenue Sources | Fund | | | | | | | |
| Bond Sale Proceeds | 461100 - Anch Bowl Parks & Rec SA CIP Bond | 250 | - | - | - | - | - | 250 |
| Total | (in thousands) | 250 | - | - | - | - | - | 250 |
| O & M Costs | | | | | | | | |
| Contr To Other Funds | 5 | 10 | - | - | - | - | - | 10 |
| Total (| (in thousands) | 10 | - | - | - | - | - | 10 |

Dave Rose Park - Parking Lot Expansion

Project ID PR2019002 Department Parks & Recreation

Project TypeImprovementStart DateJune 2019LocationEnd DateOctober 2023

Description

Expand parking lot and improved Americans with Disabilities Act (ADA) access to the popular inclusive playground and picnic shelter.

| Version 2019 Approved | Ver | sion | 2019 | αA | proved |
|-----------------------|-----|------|------|----|--------|
|-----------------------|-----|------|------|----|--------|

| | | 2019 | 2020 | 2021 | 2022 | 2023 | 2024 | Total |
|----------------------|---|------|------|------|------|------|------|-------|
| Revenue Sources | Fund | , | | | | | | |
| Bond Sale Proceeds | 461100 - Anch Bowl Parks & Rec SA CIP Bond | 50 | - | - | - | - | - | 50 |
| Total (| (in thousands) | 50 | - | - | - | - | - | 50 |
| O & M Costs | | | | | | | | |
| Contr To Other Funds | s | 12 | - | - | - | - | - | 12 |
| Total (| (in thousands) | 12 | - | - | - | - | - | 12 |

Davis Park Upgrades

Project ID PR2019018 Department Parks & Recreation

Project TypeImprovementStart DateJune 2019LocationEnd DateOctober 2024

Description

Improve the the usability and safety of the park. The improvements are in alignment with the park master plan priorities that were approved by the community councils.

Ranked as the #1 Parks & Rec priority for the Mountain View Community Council for 2019.

| | | 2019 | 2020 | 2021 | 2022 | 2023 | 2024 | Total |
|---------------------|---|------|------|------|------|------|------|-------|
| Revenue Sources | Fund | | | | | | | |
| Bond Sale Proceeds | 461100 - Anch Bowl Parks & Rec SA CIP Bond | - | - | 350 | - | - | - | 350 |
| Total | (in thousands) | - | - | 350 | - | - | - | 350 |
| O & M Costs | | | | | | | | |
| Contr To Other Fund | S | - | - | 14 | - | - | - | 14 |
| Total | (in thousands) | - | - | 14 | - | - | - | 14 |

Dog Park(s) Planning and Development

Project ID PR2019021 Department Parks & Recreation

Project Type Improvement Start Date January 2018

Location Assembly: Section 2, Seats A & C, 12-F: End Date December 2019

Chugiak/Gateway, 13-G: Fort Richardson/North Eagle River, 14-G: Eagle River/Chugach State Park, Community: Chugiak, Community: Eagle

River

Description

Plan and develop destination dog parks at Small Firehouse Lane and Seabolt Dog Park.

| | | 2019 | 2020 | 2021 | 2022 | 2023 | 2024 | Total |
|--------------------------------|---|------|------|------|------|------|------|-------|
| Revenue Sources | Fund | | | | | | | |
| Contributions from Other Funds | 462800 - ER/Chugiak Park & Rec SA CIP Contrib | 300 | - | - | - | - | - | 300 |
| Total | (in thousands) | 300 | - | - | - | - | - | 300 |

Elderberry Park

Project ID PR2019009 Department Parks & Recreation

Project TypeImprovementStart DateJune 2019LocationEnd DateOctober 2022

Description

Elderberry Park: Implementation of the adopted master plan which includes new access to the Coastal Trail and renovation of the existing plaza and playground.

Comments

Ranked as the #8 Parks & Rec priority for the Downtown Community Council for 2019. Ranked as the #2 Parks & Rec priority for the South Addition Community Council for 2019.

| | | 2019 | 2020 | 2021 | 2022 | 2023 | 2024 | Total |
|----------------------|---|------|------|------|------|------|------|-------|
| Revenue Sources | Fund | | | | | | | |
| Bond Sale Proceeds | 461100 - Anch Bowl Parks & Rec SA CIP Bond | 500 | 250 | - | - | - | - | 750 |
| Total | (in thousands) | 500 | 250 | - | - | - | - | 750 |
| O & M Costs | | | | | | | | |
| Contr To Other Funds | s | 20 | 10 | - | - | - | - | 30 |
| Total (| (in thousands) | 20 | 10 | - | - | - | - | 30 |

Facility Safety Upgrades

Project ID PR2018007 Department Parks & Recreation

Project Type Upgrade **Start Date** June 2018

Location Assembly: Areawide, 18-I: Spenard, 20-**End Date** November 2021

J: Downtown Anchorage, 21-K: West

Anchorage, HD 50: Anchorage Areawide

Description

Replace Fairview Recreation Center's deteriorated hallway floor and subfloor; upgrade the security system at Spenard Recreation Center, Lidia Selkregg Chalet, Municipal Green House, and Mulcahy Stadium

| | | 2019 | 2020 | 2021 | 2022 | 2023 | 2024 | Total |
|---------------------|---|------|------|------|------|------|------|-------|
| Revenue Sources | Fund | | | | | | | |
| Bond Sale Proceeds | 461100 - Anch Bowl Parks & Rec SA CIP Bond | 200 | 100 | 100 | - | - | - | 400 |
| Total | (in thousands) | 200 | 100 | 100 | - | - | - | 400 |
| O & M Costs | | | | | | | | |
| Contr To Other Fund | s | 6 | 4 | 4 | 4 | - | - | 18 |
| Total | (in thousands) | 6 | 4 | 4 | 4 | - | - | 18 |

Far North Bicentennial Park Trail Safety Upgrades

Project ID PR2021001 Department Parks & Recreation

Project TypeImprovementStart DateJune 2021LocationEnd DateOctober 2025

Description

Safety upgrade of trail system and pedestrian bridges. Project elements include upland and wetland restoration, invasive species removal, native plant re-vegetation, trail and bridge repair or replacement as needed.

Comments

The following community councils ranked this project on their Parks & Rec priority lists:

Abbott Loop: #6 Scenic Foothills: #2 University Area: #3

| | | 2019 | 2020 | 2021 | 2022 | 2023 | 2024 | Total |
|----------------------|---|------|------|------|------|------|------|-------|
| Revenue Sources | Fund | , | | | | | | |
| Bond Sale Proceeds | 461100 - Anch Bowl Parks & Rec SA CIP Bond | - | - | 250 | - | - | 500 | 750 |
| Total (| (in thousands) | - | - | 250 | - | - | 500 | 750 |
| O & M Costs | | | | | | | | |
| Contr To Other Funds | | - | - | 10 | - | - | 20 | 30 |
| Total (| (in thousands) | - | - | 10 | - | - | 20 | 30 |

Government Hill Community-wide Park Plan and Improvements

Project ID PR2019007 Department Parks & Recreation

Project TypeImprovementStart DateJune 2019LocationEnd DateOctober 2022

Description

Renovate and improve neighborhood parks and based upon community council priorities

| | | 2019 | 2020 | 2021 | 2022 | 2023 | 2024 | Total |
|----------------------|---|------|------|------|------|------|------|-------|
| Revenue Sources | Fund | | 1 | · | | | 1 | |
| Bond Sale Proceeds | 461100 - Anch Bowl Parks & Rec SA CIP Bond | 150 | 100 | 150 | - | - | 300 | 700 |
| Total | (in thousands) | 150 | 100 | 150 | - | - | 300 | 700 |
| O & M Costs | | | | | | | | |
| Contr To Other Funds | S | 6 | 4 | 6 | - | 12 | - | 28 |
| Total | (in thousands) | 6 | 4 | 6 | - | 12 | - | 28 |

Hamilton Park Trail and Playground Renovation

Project ID PR2019006 Department Parks & Recreation

Project TypeRenovationStart DateJune 2019LocationEnd DateOctober 2021

Description

Renovate trail and install an inclusive playground.

Comments

Ranked as the #1 Parks & Rec priority of the Old Seward/Oceanview Community Council for 2019.

| | | 2019 | 2020 | 2021 | 2022 | 2023 | 2024 | Total |
|----------------------|---|------|------|------|------|------|------|-------|
| Revenue Sources | Fund | | | | | | , | |
| Bond Sale Proceeds | 461100 - Anch Bowl Parks & Rec SA CIP Bond | 200 | - | - | - | - | - | 200 |
| Total (| (in thousands) | 200 | - | - | - | - | - | 200 |
| O & M Costs | | | | | | | | |
| Contr To Other Funds | S | 8 | - | - | - | - | - | 8 |
| Total (| (in thousands) | 8 | - | - | - | - | - | 8 |

Loretta French Park - Parking lot

Project IDPR2019030DepartmentParks & Recreation

Project TypeRehabilitationStart DateJanuary 2022LocationEnd DateDecember 2022

Description

Funds will be used to restripe the parking lot and repair curbs.

| | | 2019 | 2020 | 2021 | 2022 | 2023 | 2024 | Total |
|-----------------------------------|---|------|------|------|------|------|------|-------|
| Revenue Sources | Fund | | | | | | , | |
| Contributions from Other Funds | 462800 - ER/Chugiak Park & Rec SA CIP Contrib | - | - | - | 50 | - | - | 50 |
| Total | (in thousands) | - | - | - | 50 | - | - | 50 |

Maintenance Equipment

Project ID PR2019028 Department Parks & Recreation

Project TypeNewStart DateJanuary 2020LocationEnd DateDecember 2020

Description

Funds will be used to purchase a water truck.

| | | 2019 | 2020 | 2021 | 2022 | 2023 | 2024 | Total |
|--------------------------------|---|------|------|------|------|------|------|-------|
| Revenue Sources | Fund | | | | | | | |
| Contributions from Other Funds | 462800 - ER/Chugiak Park & Rec SA CIP Contrib | - | 200 | - | - | - | - | 200 |
| Total | (in thousands) | - | 200 | - | - | - | - | 200 |

Maintenance Shop - Fish Hatchery Road - Acquisition

Project ID PR2019027 Department Parks & Recreation

Project TypeNewStart DateJanuary 2020LocationEnd DateDecember 2022

Description

Funds in 2020 will be used to purchase land and buildings for a new maintenance shop and install fencing, lighting and security.

Funds in 2021 will be used to improve and or expand the storage area.

Funds in 2022 will be used to make final improvements.

| | | 2019 | 2020 | 2021 | 2022 | 2023 | 2024 | Total |
|--------------------------------|---|------|------|------|------|------|------|-------|
| Revenue Sources | Fund | | | | | | | |
| Contributions from Other Funds | 462800 - ER/Chugiak Park & Rec SA CIP Contrib | - | 500 | 250 | 250 | - | - | 1,000 |
| Total | (in thousands) | - | 500 | 250 | 250 | - | - | 1,000 |

McDonald Center - Driveway Rehabilitation

Project ID PR2019034 Department Parks & Recreation

Project TypeRehabilitationStart DateJanuary 2024LocationEnd DateDecember 2024

Description

Funds will be used to rehab the McDonald Center driveway.

| | | 2019 | 2020 | 2021 | 2022 | 2023 | 2024 | Total |
|-----------------------------------|---|------|------|------|------|------|------|-------|
| Revenue Sources | Fund | | | ' | | | | |
| Contributions from Other Funds | 462800 - ER/Chugiak Park & Rec SA CIP Contrib | - | - | - | - | - | 250 | 250 |
| Total | (in thousands) | - | - | - | - | - | 250 | 250 |

Mirror Lake - Parking Lot Rehabilitation and Striping

Project ID PR2019032 Department Parks & Recreation

Project TypeRehabilitationStart DateJanuary 2023LocationEnd DateDecember 2023

Description

Funds will be used to rehab the parking lot and restripe.

| | | 2019 | 2020 | 2021 | 2022 | 2023 | 2024 | Total |
|--------------------------------|---|------|------|------|------|------|------|-------|
| Revenue Sources | Fund | | | ' | | | , | |
| Contributions from Other Funds | 462800 - ER/Chugiak Park & Rec SA CIP Contrib | - | - | - | - | 500 | - | 500 |
| Total | (in thousands) | - | - | - | - | 500 | - | 500 |

Multi-Use Trails Bridge Upgrades

Project ID APR2015002 Department Parks & Recreation

Project TypeReplacementStart DateJune 2019LocationAssembly: Areawide, HD-SD:End DateOctober 2023

Community-wide, Community: Areawide

Description

Most of the 30 bridges along Anchorage's Trails System are 40 years or older. Capital funds will be used to repair or replace aging bridges along Anchorage's major multi-use trails.

| | | 2019 | 2020 | 2021 | 2022 | 2023 | 2024 | Total |
|----------------------|---|------|------|------|------|------|------|-------|
| Revenue Sources | Fund | , | , | 1 | | 1 | | |
| Bond Sale Proceeds | 461100 - Anch Bowl Parks & Rec SA CIP Bond | - | - | - | 250 | 250 | 500 | 1,000 |
| Total (| (in thousands) | - | - | - | 250 | 250 | 500 | 1,000 |
| O & M Costs | | | | | | | | |
| Contr To Other Funds | s | - | - | - | 10 | 10 | 20 | 40 |
| Total | (in thousands) | - | - | _ | 10 | 10 | 20 | 40 |

Northeast Connector Trail

Project ID PR2019011 Department Parks & Recreation

Project TypeNewStart DateJune 2019LocationEnd DateOctober 2024

Description

Park bond funds will provide a 20% match to the Anchorage Metropolitan Area Transportation Solutions (AMATS) Federal Grant. Total funds will be used to construct a new trail boardwalk and bridge providing a non-motorized connection to Far North Bicentennial Park.

| | 0040 | |
|---------|------|----------|
| version | 2019 | Approved |

| | | 2019 | 2020 | 2021 | 2022 | 2023 | 2024 | Total |
|--------------------------------|--|-------|------|------|------|------|------|-------|
| Revenue Sources | Fund | | | | | | | |
| Other Federal Grant Revenue | 461900 - Anch Bowl Parks & Rec SA CIP Grant | 1,400 | - | - | - | - | - | 1,400 |
| Bond Sale Proceeds | 461100 - Anch Bowl Parks & Rec SA CIP Bond | 300 | - | - | - | - | - | 300 |
| Total | (in thousands) | 1,700 | • | - | • | - | - | 1,700 |
| O & M Costs | | | | | | | | |
| Contr To Other Funds | s | 12 | - | - | - | - | - | 12 |
| Total | (in thousands) | 12 | - | - | - | - | - | 12 |

Oberg Soccer Fields - Parking Rehabilitation and Safety/Security Lighting

Project ID PR2019029 Department Parks & Recreation

Project TypeRehabilitationStart DateJanuary 2021LocationEnd DateDecember 2021

Description

Funds will be used to rehabilitate the parking lot and install lighting to improve the safety and security of the parking lot.

| | | 2019 | 2020 | 2021 | 2022 | 2023 | 2024 | Total |
|--------------------------------|---|------|------|------|------|------|------|-------|
| Revenue Sources | Fund | | | | , | , | ' | |
| Contributions from Other Funds | 462800 - ER/Chugiak Park & Rec SA CIP Contrib | - | - | 500 | - | - | - | 500 |
| Total | (in thousands) | - | - | 500 | - | - | _ | 500 |

Parking Lot Upgrades

Project ID PR2019003 Department Parks & Recreation

Project Type Improvement Start Date June 2019

Location End Date October 2024

| version 2019 Appro | | | | | | | | |
|----------------------|---|------|------|------|------|------|------|-------|
| | | 2019 | 2020 | 2021 | 2022 | 2023 | 2024 | Total |
| Revenue Sources | Fund | | | | | | | |
| Bond Sale Proceeds | 461100 - Anch Bowl Parks & Rec SA CIP Bond | - | - | - | - | 250 | 250 | 500 |
| Total (| (in thousands) | - | - | - | - | 250 | 250 | 500 |
| O & M Costs | | | | | | | | |
| Contr To Other Funds | s | - | - | - | - | 10 | 10 | 20 |
| Total (| (in thousands) | - | - | - | - | 10 | 10 | 20 |

Peters Creek/Marianna Koehler - Parking rehabilitation

Project ID PR2019033 Department Parks & Recreation

Project TypeRehabilitationStart DateJanuary 2024LocationEnd DateDecember 2024

Description

Funds will be used to rehab the Peter Creek/Marianna Koehler parking lots.

| | | 2019 | 2020 | 2021 | 2022 | 2023 | 2024 | Total |
|-----------------------------------|---|------|------|------|------|------|------|-------|
| Revenue Sources | Fund | | | | | | | |
| Contributions from Other Funds | 462800 - ER/Chugiak Park & Rec SA CIP Contrib | - | - | - | - | - | 250 | 250 |
| Total | (in thousands) | - | - | - | - | - | 250 | 250 |

Playground Development - All-Inclusive

Project ID PR2017001 Department Parks & Recreation

Project Type Upgrade **Start Date** June 2018

Location Assembly: Areawide, HD-SD: **End Date** December 2022

Community-wide, HD 50: Anchorage

Areawide

Description

No child should be denied access to a park, these upgrades would design and install all-inclusive playgrounds in Chugach Foothills Park and Frontierland Park that welcome kids and families of all abilities to learn, play and grow together. Relevant improvements to be in coordination with the National Association for Recreational Equality (NARE).

Comments

New

| Version | 2019 A | pproved |
|---------|--------|---------|
|---------|--------|---------|

| | | 2019 | 2020 | 2021 | 2022 | 2023 | 2024 | Total |
|----------------------|---|------|------|------|------|------|------|-------|
| Revenue Sources | Fund | , | | | | | | |
| Bond Sale Proceeds | 461100 - Anch Bowl Parks & Rec SA CIP Bond | - | - | - | 600 | 900 | 900 | 2,400 |
| Total | (in thousands) | - | - | - | 600 | 900 | 900 | 2,400 |
| O & M Costs | | | | | | | | |
| Contr To Other Funds | s | - | - | - | 24 | 36 | 36 | 96 |
| Total (| (in thousands) | - | - | - | 24 | 36 | 36 | 96 |

Russian Jack Springs Park Safety and ADA Improvements

Project ID PR2019005 Department Parks & Recreation

Project TypeRehabilitationStart DateJune 2018LocationEnd DateOctober 2023

Description

Russian Jack Springs Park: Community priorities as established in the active master planning for this community use park including Americans with Disabilities Act (ADA) improvements.

| Version 2019 Appro | ved | | | | | | | |
|----------------------|---|------|------|------|------|------|------|-------|
| | | 2019 | 2020 | 2021 | 2022 | 2023 | 2024 | Total |
| Revenue Sources | Fund | 1 | , | , | , | , | 1 | |
| Bond Sale Proceeds | 461100 - Anch Bowl Parks & Rec SA CIP Bond | 350 | 500 | 500 | 500 | 500 | - | 2,350 |
| Total (in thousands) | | 350 | 500 | 500 | 500 | 500 | - | 2,350 |
| O & M Costs | | | | | | | | |
| Contr To Other Funds | | 14 | 20 | 20 | 20 | 20 | - | 94 |
| Total (in thousands) | | 14 | 20 | 20 | 20 | 20 | _ | 94 |

Security Cameras

Project ID PR2019025 Department Parks & Recreation

Project Type New Start Date

Location End Date

| | | 2019 | 2020 | 2021 | 2022 | 2023 | 2024 | Total |
|-----------------------------------|---|------|------|------|------|------|------|-------|
| Revenue Sources | Fund | | | | | | ' | |
| Contributions from Other Funds | 462800 - ER/Chugiak Park & Rec SA CIP Contrib | 70 | - | - | - | - | - | 70 |
| Total | (in thousands) | 70 | - | - | - | _ | _ | 70 |

South Anchorage Sports Park, Phase III, Construction of Bike Park

Project ID PR2018001 Department Parks & Recreation

Project Type New Start Date June 2018

Location Assembly: Section 6, Seats J & K, 23-L: End Date December 2021

Taku, 24-L: Oceanview

Description

Bond funds will be used to construct a bike park at South Anchorage Sports Park as identified in the Master Plan.

| | | 2019 | 2020 | 2021 | 2022 | 2023 | 2024 | Total |
|----------------------|---|------|------|------|------|------|------|-------|
| Revenue Sources | Fund | , | | , | | , | | |
| Bond Sale Proceeds | 461100 - Anch Bowl Parks & Rec SA CIP Bond | - | - | 500 | - | - | - | 500 |
| Total (in thousands) | | - | - | 500 | - | - | - | 500 |
| O & M Costs | | | | | | | | |
| Contr To Other Funds | | - | - | 20 | - | - | - | 20 |
| Total | (in thousands) | - | - | 20 | - | - | - | 20 |

Spenard Recreation Center Improvements

Project IDPR2019015DepartmentParks & Recreation

Project TypeImprovementStart DateJune 2019LocationEnd DateOctober 2022

Description

Construct indoor playground and expand fitness center.

| | | 2019 | 2020 | 2021 | 2022 | 2023 | 2024 | Total |
|----------------------|---|------|------|------|------|------|------|-------|
| Revenue Sources | Fund | | , | , | , | , | , | |
| Bond Sale Proceeds | 461100 - Anch Bowl Parks & Rec SA CIP Bond | - | - | - | 750 | - | - | 750 |
| Total (in thousands) | | - | - | - | 750 | - | - | 750 |
| O & M Costs | | | | | | | | |
| Contr To Other Funds | | - | - | - | 30 | - | - | 30 |
| Total (in thousands) | | - | - | - | 30 | - | - | 30 |

Storck Park Winter Use Trail Improvements

Project IDPR2019017DepartmentParks & Recreation

Project TypeImprovementStart DateJune 2021LocationEnd DateOctober 2021

Description

Improve Storck Park Winter Trail

| | | 2019 | 2020 | 2021 | 2022 | 2023 | 2024 | Total |
|---------------------|---|------|------|------|------|------|------|-------|
| Revenue Sources | Fund | | | | | | 1 | |
| Bond Sale Proceeds | 461100 - Anch Bowl Parks & Rec SA CIP Bond | - | - | 100 | - | - | - | 100 |
| Total | (in thousands) | - | - | 100 | - | - | - | 100 |
| O & M Costs | | | | | | | | |
| Contr To Other Fund | S | - | - | 4 | - | - | - | 4 |
| Total | (in thousands) | _ | _ | 4 | - | _ | _ | 4 |

Taku Park Improvements

Project IDPR2019019DepartmentParks & Recreation

Project TypeImprovementStart DateJune 2020LocationEnd DateOctober 2020

Description

Bond funds will be used to rehab the park, playground, trail and parking lot.

| | | 2019 | 2020 | 2021 | 2022 | 2023 | 2024 | Total |
|----------------------|---|------|------|------|------|------|------|-------|
| Revenue Sources | Fund | , | , | 1 | , | , | | |
| Bond Sale Proceeds | 461100 - Anch Bowl Parks & Rec SA CIP Bond | - | 500 | - | - | - | - | 500 |
| Total | (in thousands) | - | 500 | - | - | - | - | 500 |
| O & M Costs | | | | | | | | |
| Contr To Other Funds | s | - | 20 | - | - | - | - | 20 |
| Total (| (in thousands) | - | 20 | - | - | - | - | 20 |

Tikishla Park

Project ID PR2019013 Department Parks & Recreation

Project TypeImprovementStart DateJune 2019LocationEnd DateOctober 2022

Description

Install an inclusive playground, new plaza and picnic shelter and safety improvements in accordance with the Park Master Plan priorities.

| Version | 2019 | Approved |
|---------|------|----------|
|---------|------|----------|

| | | 2019 | 2020 | 2021 | 2022 | 2023 | 2024 | Total |
|----------------------|---|------|------|------|------|------|------|-------|
| Revenue Sources | Fund | , | , | , | , | , | | |
| Bond Sale Proceeds | 461100 - Anch Bowl Parks & Rec SA CIP Bond | 400 | 350 | - | - | - | - | 750 |
| Total (| (in thousands) | 400 | 350 | - | - | - | - | 750 |
| O & M Costs | | | | | | | | |
| Contr To Other Funds | S | 16 | 14 | - | - | - | - | 30 |
| Total | (in thousands) | 16 | 14 | - | - | - | - | 30 |

Town Square Park - Pathway and Parking Rehabilitation

Project ID PR2019031 Department Parks & Recreation

Project TypeRehabilitationStart DateJanuary 2022LocationEnd DateDecember 2022

Description

Funds will be used to rehab Town Square Park pathway and parking area.

| | | 2019 | 2020 | 2021 | 2022 | 2023 | 2024 | Total |
|-----------------------------------|---|------|------|------|------|------|------|-------|
| Revenue Sources | Fund | , | , | 1 | , | , | , | |
| Contributions from Other Funds | 462800 - ER/Chugiak Park & Rec SA CIP Contrib | - | - | - | 100 | - | - | 100 |
| Total | (in thousands) | - | - | - | 100 | - | - | 100 |

University Lake Park

Project ID PR2019014 Department Parks & Recreation

Project TypeImprovementStart DateJune 2019LocationEnd DateOctober 2021

Description

Expand the existing parking lot and provide new wayfinding for the popular dog park and soft surface trail system.

| ١ | ersion | 2019 | Approved |
|---|--------|------|----------|
| | | | |

| | | 2019 | 2020 | 2021 | 2022 | 2023 | 2024 | Total |
|----------------------|---|------|------|------|------|------|------|-------|
| Revenue Sources | Fund | , | , | 1 | | 1 | , | - |
| Bond Sale Proceeds | 461100 - Anch Bowl Parks & Rec SA CIP Bond | - | 250 | - | - | - | - | 250 |
| Total (| (in thousands) | - | 250 | - | - | - | - | 250 |
| O & M Costs | | | | | | | | |
| Contr To Other Funds | 3 | - | 10 | - | - | - | - | 10 |
| Total (| (in thousands) | - | 10 | - | - | - | - | 10 |

Ure Park Improvements

Project ID PR2019008 Department Parks & Recreation

Project TypeRehabilitationStart DateJune 2019LocationEnd DateOctober 2021

Description

Ure Park: Community Priorities as determined by the updated site plan.

| | | 2019 | 2020 | 2021 | 2022 | 2023 | 2024 | Total |
|---------------------|---|------|------|------|------|------|------|-------|
| Revenue Sources | Fund | | | | | | | |
| Bond Sale Proceeds | 461100 - Anch Bowl Parks & Rec SA CIP Bond | 100 | 200 | - | - | - | - | 300 |
| Total | (in thousands) | 100 | 200 | - | - | - | - | 300 |
| O & M Costs | | | | | | | | |
| Contr To Other Fund | s | 4 | 8 | - | - | - | - | 12 |
| Total | (in thousands) | 4 | 8 | - | - | - | - | 12 |

William B Lyons Park Playground Installation

Project ID PR2019010 Department Parks & Recreation

Project TypeNewStart DateJune 2019LocationEnd DateOctober 2021

Description

Construct a new inclusive playground and install lighting for this popular park in Mountain View.

| | | 2019 | 2020 | 2021 | 2022 | 2023 | 2024 | Total |
|--------------------|---|------|------|------|------|------|------|-------|
| Revenue Sources | Fund | | | | | | | |
| Bond Sale Proceeds | 461100 - Anch Bowl Parks & Rec SA CIP Bond | 300 | - | - | - | - | - | 300 |
| Total (| (in thousands) | 300 | - | - | - | - | - | 300 |

2019 Capital Improvement Budget Police Department (in thousands)

| Projects | | Bonds | State | Federal | Other | Total |
|---|-------|-------|-------|---------|-------|-------|
| APD Headquarters Evidence/Crime Lab Remodel | | 3,500 | - | - | - | 3,500 |
| | Total | 3,500 | - | - | _ | 3,500 |

2019 - 2024 Capital Improvement Program Police Department

| Projects | Year | Bonds | State | Federal | Other | Total |
|---|-------|--------|-------|---------|-------|--------|
| Police Department | | | | | | |
| APD Alternate Dispatch Relocation to APD Training Center | 2021 | 1,000 | - | - | - | 1,000 |
| APD Headquarters Evidence/Crime Lab Remodel | 2019 | 3,500 | - | - | - | 3,500 |
| APD Headquarters Expansion - Phase III - Facility Improvement Project | 2020 | 12,500 | - | - | - | 12,500 |
| Southcentral Law Enforcement Tactical Range Academic Facility | 2020 | 5,600 | - | - | - | 5,600 |
| | Total | 22,600 | - | - | - | 22,600 |

APD Alternate Dispatch Relocation to APD Training Center

Project ID PD2017002 Department Police

Project Type Renovation **Start Date** June 2019

Location Assembly: Areawide, HD 50: Anchorage **End Date** September 2020

Areawide, Community: Anc Metro Police Service Area

Description

Relocate the current Alternate E911 Dispatch Center from the Emergency Operations Center (EOC) to the Anchorage Police Department (APD) Training Center Facility located at Jewel Lake and Dimond Blvd. The current location at the EOC is no longer of adequate size to accommodate the alternate dispatch center due to the addition of increased technology in the 2017 CAD/RMS and E911 System Rehabilitation projects.

Comments

Planning Phase

Justification:

The APD Training Facility already has an existing environment capable of fully supporting the Alternate Dispatch Center. A back generator and building UPS Systems will provide the necessary emergency backup for the facility while the new rehabilitated Air Handling system will accommodate the increased number of employees and equipment. Remodel of the EOC to accommodate the requirements of the current E911 Alternate Dispatch Center is not feasible.

| | | 2019 | 2020 | 2021 | 2022 | 2023 | 2024 | Total |
|--------------------|---|------|------|-------|------|------|------|-------|
| Revenue Sources | Fund | | | | | | | |
| Bond Sale Proceeds | 451100 - Anch Metro Police SA CIP Bond | - | - | 1,000 | - | - | - | 1,000 |
| Total (| (in thousands) | - | - | 1,000 | - | - | _ | 1,000 |

APD Headquarters Evidence/Crime Lab Remodel

Project IDPD2018001DepartmentPoliceProject TypeRehabilitationStart DateJuly 2019

Location End Date September 2021

Description

The department will remodel the building to convert the 1st level to mainly warehouse space when Detectives and Patrol Administration relocate to the new Headquarters Building downtown. The Crime Lab will be expanded to double its current size and the Evidence area will be expanded from approximately 4500 sqft to 30,000 sqft allowing at least one of the outside evidence warehouses to be vacated.

Comments

Active. The department will remodel the building to convert the 1st level to mainly warehouse space when Detectives and Patrol Administration relocate to the new Headquarters Building downtown. The Crime Lab will be expanded to double its current size and the Evidence area will be expanded from approximately 4500 sqft to 30,000 sqft allowing at least one of the outside evidence warehouses to be vacated.

| | | 2019 | 2020 | 2021 | 2022 | 2023 | 2024 | Total |
|--------------------|---|-------|------|------|------|------|------|-------|
| Revenue Sources | Fund | | | | | | | |
| Bond Sale Proceeds | 451100 - Anch Metro Police SA CIP Bond | 3,500 | - | - | - | - | - | 3,500 |
| Total (| (in thousands) | 3,500 | - | - | - | - | - | 3,500 |

December 2022

APD Headquarters Expansion - Phase III - Facility Improvement Project

End Date

Project ID PD2009004 Department Police

Project Type Renovation Start Date June 2020

Assembly: Areawide, Community: Anc Metro Police Service Area

Description

Location

The department will renovate areas of the Headquarters building constructed in 1985 with the intention of updating design to allow for more efficient business operations and the expand the facility by approximately 20% to accommodate the increased operational and support personnel staffing. The project will include the addition of 15,000 sqft of office space to the west of the existing building, remodeled Public Access Lobby area, expanded shift briefing/instruction room and misc other renovations throughout the facility that provides for more daily communication among sworn elements.

Comments

Conceptual design completed

Justification:

The current facility was constructed in 1985 and does not support the growth of the department or delivery of the departments mission.

| | | 2019 | 2020 | 2021 | 2022 | 2023 | 2024 | Total |
|--------------------|---|------|--------|------|------|------|------|--------|
| Revenue Sources | Fund | | | | | | | |
| Bond Sale Proceeds | 451100 - Anch Metro Police SA CIP Bond | - | 12,500 | - | - | - | - | 12,500 |
| Total (| (in thousands) | - | 12,500 | - | - | - | - | 12,500 |

Southcentral Law Enforcement Tactical Range Academic Facility

Project IDPD2017001DepartmentPoliceProject TypeExtensionStart DateJune 2020LocationAssembly: Areawide, HD 50: Anchorage
Areawide, Community: Anc Metro PoliceEnd DateJune 2021

Service Area

Description

Design and construction of an Academic Training facility at the Southcentral Law Enforcement Tactical Range Complex. Approximately 10,000 sqft building to provide classroom space for range operation instruction, scenario pre and post training briefings, visitor instructor training, multiple agency training support and misc range operation coordination.

Comments

Current funding of \$8.2m provided funding to purchase the land at \$1.835m and construct 2 each 50 meter ranges 150 and 300 meter ranges and a minimal classroom (no utilities except electric) for a warming area, day storage of ammo, target storage and instructional space. An improved parking area will also be completed in the existing funding.

| | | 2019 | 2020 | 2021 | 2022 | 2023 | 2024 | Total |
|--------------------|---|------|-------|------|------|------|------|-------|
| Revenue Sources | Fund | | | ' | | | , | |
| Bond Sale Proceeds | 451100 - Anch Metro Police SA CIP Bond | - | 5,600 | - | - | - | - | 5,600 |
| Total (| (in thousands) | - | 5,600 | - | - | - | _ | 5,600 |

2019 Capital Improvement Budget Project Management & Engineering Department (in thousands)

| Projects | Bonds | State | Federal | Other | Total |
|--|--------|-------|---------|-------|--------|
| 120th Ave Upgrade - Johns Rd to Old Seward Hwy | 1,000 | - | _ | - | 1,000 |
| 15th Ave Surface Rehab - Minnesota Dr to Gambell St | 500 | - | - | - | 500 |
| 4th Ave Signals and Lighting Upgrade - A St to E St | 3,000 | - | _ | - | 3,000 |
| Academy Dr/Vanguard Dr Area Traffic Circulation | 3,000 | - | - | - | 3,000 |
| Improvements - Brayton Dr to Abbott Rd | | | | | |
| ADA Improvements | 500 | - | - | - | 500 |
| Alaska Railroad Crossing Rehabs | 500 | - | - | - | 500 |
| ARDSA Alley Paving | 300 | - | - | - | 300 |
| ARDSA Street Light Improvements | 250 | - | - | - | 250 |
| Campbell Woods Subd Area Road and Drainage Improvements | 4,000 | - | - | - | 4,000 |
| Chester Creek Flooding: Culvert Acquisition | 200 | - | - | - | 200 |
| Commercial Dr Surface Rehab - 3rd Ave to Mountain | 500 | - | - | - | 500 |
| View Dr E 68th Ave/Greenwood Dr Area Drainage Improvements | 300 | _ | _ | _ | 300 |
| Eagle River/Chugiak Road and Drainage Rehab | - | _ | _ | 600 | 600 |
| Flooding, Glaciation, and Drainage Annual Program | 1,400 | _ | _ | - | 1,400 |
| Four Seasons Mobile Home Park Area Storm Drain | 400 | - | - | - | 400 |
| Improvements | | | | | |
| Image Dr/Reflection Dr Area Road Reconstruction | 2,000 | - | - | - | 2,000 |
| Intersection Resurfacing | 100 | - | - | - | 100 |
| Kwik Log Subdivision Area Surface Rehab | 150 | - | - | - | 150 |
| Lois Drive Survey and Design | 500 | - | - | - | 500 |
| Low Impact Development Annual Program | 250 | - | - | - | 250 |
| Mesquite Cir and E 80th Ave Area Lighting Improvements | 500 | - | - | - | 500 |
| Old Seward Hwy Surface Rehab - Tudor Rd to International Airport Rd | 500 | - | - | - | 500 |
| Pedestrian Safety and Rehab Annual Program | 1,000 | - | _ | - | 1,000 |
| Recycled Asphalt Pavement (RAP) and Subbase Rehabilitation | 600 | - | - | - | 600 |
| Reka Dr Southside Separated Pedestrian Facility and Storm Drain Replacement - Bragaw St to Pine St | 5,200 | - | - | - | 5,200 |
| Road and Storm Drain Improvements Annual Program | 1,000 | _ | _ | _ | 1,000 |
| Sound Barrier/Retaining Wall Replacement | 250 | _ | _ | _ | 250 |
| Storm Drain Condition Assessment and Rehabilitation | 1,000 | - | - | - | 1,000 |
| Program | | | | | |
| Tall Spruce/Whitehall/Crawford/Terry Resurfacing | 300 | - | - | - | 300 |
| Tudor Centre Dr/Diplomacy Dr Area Resurfacing | 2,500 | - | - | - | 2,500 |
| Total | 31,700 | - | - | 600 | 32,300 |

| Projects | Year | Bonds | State | Federal | Other | Total |
|--|--------|--------|--------|---------|-------|--------|
| Maintenance & Operations - Fac Improv/Renov | | | | | | |
| Chester Creek Sports Complex | 2021 | - | 11,500 | - | - | 11,500 |
| PME - Public Works Misc | | | | | | |
| Alaska Railroad Crossing Rehabs | 2019 | 500 | - | - | - | 500 |
| Ţ | 2020 | 500 | - | - | - | 500 |
| | 2021 | 500 | - | - | - | 500 |
| | 2022 | 500 | - | - | - | 500 |
| | 2023 | 500 | - | - | - | 500 |
| | 2024 _ | 500 | - | - | - | 500 |
| | | 3,000 | - | - | - | 3,000 |
| Chester Creek Cleanup | 2021 | - | 500 | - | - | 500 |
| Chugach State Park Access Improvements | 2021 | - | 500 | - | - | 500 |
| p.o.comonic | 2022 | _ | 500 | - | _ | 500 |
| | 2023 | - | 500 | - | - | 500 |
| | 2024 | - | 500 | - | - | 500 |
| | _ | - | 2,000 | - | - | 2,000 |
| Railroad Overpass Rehabilitation at W Northern Lights Blvd and E 76th Ave | 2020 | 870 | - | - | - | 870 |
| PME - Roadway Improvements | | | | | | |
| 11th Ave/12th Ave Area Road Reconstruction - East of Valley St | 2022 | - | 3,900 | - | - | 3,900 |
| 120th Ave Upgrade - Johns Rd to Old Seward Hwy | 2019 | 1,000 | - | - | - | 1,000 |
| | 2021 | 8,000 | - | - | - | 8,000 |
| | _ | 9,000 | - | - | - | 9,000 |
| 15th Ave Surface Rehab - Minnesota Dr to Gambell St | 2019 | 500 | - | - | - | 500 |
| | 2021 | 3,200 | - | - | - | 3,200 |
| | _ | 3,700 | _ | - | - | 3,700 |
| 36th Ave Resurfacing - Old Seward Hwy to Lake Otis Pkwy | 2020 | 3,500 | - | - | - | 3,500 |
| | 2023 | 4,000 | - | - | - | 4,000 |
| | _ | 7,500 | - | - | - | 7,500 |
| 42nd Ave Upgrade - Lake Otis Pkwy to Florina St | 2020 | 2,000 | - | - | - | 2,000 |
| | 2022 | 9,500 | - | - | - | 9,500 |
| | _ | 11,500 | - | - | - | 11,500 |

| Projects | Year | Bonds | State | Federal | Other | Total |
|--|------|--------|--------|---------|-------|--------|
| 46th Ave Upgrade - Folker St to MOA Elmore Campus | 2023 | 2,000 | - | - | - | 2,000 |
| 48th Ave/Cordova St Reconstruction Old Seward Hwy to International Airport Rd | 2020 | 1,500 | - | - | - | 1,500 |
| · | 2023 | 8,000 | - | - | - | 8,000 |
| | _ | 9,500 | - | - | - | 9,500 |
| 64th Ave Upgrade - Brayton Dr to Quinhagak St | 2021 | - | 6,000 | - | - | 6,000 |
| 68th Ave Reconstruction - Brayton Dr to Lake Otis Pkwy | 2022 | - | 3,000 | - | - | 3,000 |
| | 2024 | - | 10,000 | - | - | 10,000 |
| | | - | 13,000 | - | - | 13,000 |
| 7th Ave Surface Rehabilitation - L St to A St (not including G St to E St) | 2023 | - | 1,000 | - | - | 1,000 |
| 88th Ave Surface Rehab - Abbott Rd to Lake Otis Pkwy | 2020 | 500 | - | - | - | 500 |
| | 2021 | 1,000 | - | - | - | 1,000 |
| | _ | 1,500 | - | - | - | 1,500 |
| 88th Ave Upgrade - Jewel Lake Park to Jewel Lake Rd | 2022 | - | 1,000 | - | - | 1,000 |
| | 2024 | - | 4,000 | - | - | 4,000 |
| | _ | - | 5,000 | - | - | 5,000 |
| Academy Dr/Vanguard Dr Area Traffic Circulation Improvements - Brayton Dr to Abbott Rd | 2019 | 3,000 | - | - | - | 3,000 |
| | 2020 | 3,000 | - | - | - | 3,000 |
| | 2021 | 6,550 | - | - | - | 6,550 |
| | | 12,550 | - | - | - | 12,550 |
| ARDSA Alley Paving | 2019 | 300 | - | - | - | 300 |
| | 2020 | 1,000 | - | - | - | 1,000 |
| | 2021 | 1,000 | - | - | - | 1,000 |
| | 2022 | 1,000 | - | - | - | 1,000 |
| | 2023 | 1,000 | - | - | - | 1,000 |
| | 2024 | 1,000 | - | - | - | 1,000 |
| | | 5,300 | - | - | - | 5,300 |
| Arlberg Ave Upgrade - Garmisch Rd to Aspen Mountain Rd | 2021 | - | 1,000 | - | - | 1,000 |
| | 2023 | | 2,000 | - | - | 2,000 |
| | _ | - | 3,000 | - | - | 3,000 |
| Birchtree/Elmore LRSA Road and Drainage | 2022 | - | 750 | - | - | 750 |

| Boundary Ave Surface Rehab - Oklahoma St to Muldoon Rd 2022 | Projects | Year | Bonds | State | Federal | Other | Total |
|--|---|--------|-------|--------|---------|-------|--------|
| Brooks Rd/Chugiak Rd/Cross Rd 2021 | | 2021 | 500 | - | - | - | 500 |
| Brooks Rd/Chugiak Rd/Cross Rd Upgrade 2021 | | 2022 | 1,500 | - | - | - | 1,500 |
| Upgrade | | _ | 2,000 | - | - | - | 2,000 |
| Canyon Rd Improvements - Upper DeArmoun Rd to Chugach State Park | | 2021 | - | 1,500 | - | - | 1,500 |
| Canyon Rd Improvements - Upper DeArmoun Rd to Chugach State Park 2021 - 2,000 - 2,000 2022 - 3,000 - 3,000 2023 - 7,500 - 7,500 - 12,500 - 12,500 - 12,500 Caravelle Dr Surface Rehab - Raspberry Rd to Jewel Lake Rd 2021 500 2 - 500 Raspberry Rd to Jewel Lake Rd 2023 2,000 2 - 2,000 CBERRRSA Residential Pavement Rehabilitation 2021 - 3,000 2,500 CBERRRSA Residential Pavement Rehabilitation 2022 - 3,000 3,000 2024 - 3,000 3,000 - 3,000 2024 - 3,000 3,000 - 3,000 Chester Creek Flooding: Culvert Acquisition 2019 200 200 - 200 Chugach Way Upgrade - Spenard Rd to Arctic Blvd 2023 750 750 - 750 Citation Rd Upgrade - Eagle River Lp Rd to Eagle River Lp Rd to Eagle River Lp 2021 - 2,000 2,250 Citation Rd Upgrade - Eagle Rehab - 3rd Ave to Mountain View Dr 2019 500 3,000 | · · | 2023 | - | 4,000 | - | - | 4,000 |
| DeArmoun Rd to Chugach State Park 2022 - 3,000 - 3,000 - 7,500 - | | _ | - | 5,500 | - | - | 5,500 |
| Caravelle Dr Surface Rehab - Raspberry Rd to Jewel Lake Rd 2021 500 50 | | 2021 | - | 2,000 | - | - | 2,000 |
| Caravelle Dr Surface Rehab - Raspberry Rd to Jewel Lake Rd | | 2022 | - | 3,000 | - | - | 3,000 |
| Caravelle Dr Surface Rehab - Raspberry Rd to Jewel Lake Rd 2021 500 - - 500 CBERRRSA Residential Pavement Rehabilitation 2021 - 3,000 - - 2,500 CBERRRSA Residential Pavement Rehabilitation 2021 - 3,000 - - 3,000 Rehabilitation 2022 - 3,000 - - 3,000 2023 - 3,000 - - 3,000 2024 - 3,000 - - 3,000 Chester Creek Flooding: Culvert Acquisition 2019 200 - - - 20 Chugach Way Upgrade - Spenard Rd to Arctic Blvd 2023 750 - - 750 Chartic Blvd 2024 1,500 - - - 750 Citation Rd Upgrade - Eagle River Lp Rd to Eagle River Lp Rd to Eagle River Ln 2021 - 2,000 - - 2,000 Commercial Dr Surface Rehab - 3rd Ave to Mountain View Dr 2019 500 - - | | 2023 | - | 7,500 | - | - | 7,500 |
| Raspberry Rd to Jewel Lake Rd 2023 2,000 - - - 2,000 | | | - | 12,500 | - | - | 12,500 |
| 2,500 | | 2021 | 500 | - | - | - | 500 |
| CBERRRSA Residential Pavement Rehabilitation 2021 - 3,000 - 3,000 2022 - 3,000 - 3,000 2023 - 3,000 - 3,000 2024 - 3,000 - 3,000 - 12,000 - 12,000 Chester Creek Flooding: Culvert Acquisition 2019 200 2 - 200 Chugach Way Upgrade - Spenard Rd to Arctic Blvd 2023 750 7 - 750 2024 1,500 1,500 2,250 Citation Rd Upgrade - Eagle River Lp Rd to Eagle River Ln 2021 - 2,000 2,000 Rd to Eagle River Ln 2023 - 6,000 6,000 - 8,000 - 8,000 500 Ave to Mountain View Dr 2019 500 3,000 Country Woods Subdivision Area Road Reconstruction 2021 750 3,500 | | 2023 | 2,000 | - | - | - | 2,000 |
| Rehabilitation | | | 2,500 | - | - | - | 2,500 |
| 2023 - 3,000 - 3,000 - 3,000 | | 2021 | - | 3,000 | - | - | 3,000 |
| Chester Creek Flooding: Culvert Acquisition | | 2022 | - | 3,000 | - | - | 3,000 |
| Chester Creek Flooding: Culvert Acquisition | | 2023 | - | 3,000 | - | - | 3,000 |
| Chester Creek Flooding: Culvert Acquisition 2019 200 - - - 200 Chugach Way Upgrade - Spenard Rd to Arctic Blvd 2024 750 - - - 750 2024 1,500 - - - 1,500 2,250 - - - 2,250 Citation Rd Upgrade - Eagle River Lp Rd to Eagle River Ln 2021 - 2,000 - - 2,000 Rd to Eagle River Ln 2023 - 6,000 - - 6,000 Commercial Dr Surface Rehab - 3rd Ave to Mountain View Dr 2019 500 - - - 500 Ave to Mountain View Dr 2020 3,000 - - - 3,500 Country Woods Subdivision Area Road Reconstruction 2021 750 - - - 750 | | 2024 _ | - | 3,000 | - | - | 3,000 |
| Acquisition Chugach Way Upgrade - Spenard Rd to Arctic Blvd 2024 | | | - | 12,000 | - | - | 12,000 |
| to Arctic Blvd 2024 | | 2019 | 200 | - | - | - | 200 |
| Citation Rd Upgrade - Eagle River Lp Rd to Eagle River Ln 2021 - 2,000 2,000 - 2,000 2,000 2 | Chugach Way Upgrade - Spenard Rd to Arctic Blvd | 2023 | 750 | - | - | - | 750 |
| Citation Rd Upgrade - Eagle River Lp Rd to Eagle River Ln 2021 - 2,000 - - 2,000 Commercial Dr Surface Rehab - 3rd Ave to Mountain View Dr 2019 500 - - - 500 2020 3,000 - - - - 3,000 Country Woods Subdivision Area Road Reconstruction 2021 750 - - - 750 2022 2,250 - - - - 2,250 | | 2024 | 1,500 | - | - | - | 1,500 |
| Rd to Eagle River Ln 2023 | | | 2,250 | - | - | - | 2,250 |
| - 8,000 8,000 Commercial Dr Surface Rehab - 3rd Ave to Mountain View Dr 2020 3,000 3,000 3,500 3,500 Country Woods Subdivision Area Road Reconstruction 2022 2,250 2,250 | | 2021 | - | 2,000 | - | - | 2,000 |
| Commercial Dr Surface Rehab - 3rd Ave to Mountain View Dr 2019 500 - - - - 500 2020 3,000 - - - - 3,500 Country Woods Subdivision Area Road Reconstruction 2021 750 - - - 750 Reconstruction 2022 2,250 - - - 2,250 | | 2023 | - | 6,000 | - | - | 6,000 |
| Ave to Mountain View Dr 2020 3,000 - - - 3,000 3,500 - - - 3,500 Country Woods Subdivision Area Road Reconstruction 2021 750 - - - 750 2022 2,250 - - - 2,250 | | | - | 8,000 | - | - | 8,000 |
| 3,500 3,500 Country Woods Subdivision Area Road Reconstruction 2021 750 750 2022 2,250 2,250 | | 2019 | 500 | - | - | - | 500 |
| Country Woods Subdivision Area Road Reconstruction 2021 750 - - - - 750 2022 2,250 - - - - 2,250 | | 2020 | 3,000 | - | - | - | 3,000 |
| Reconstruction 2022 2,250 2,250 | | | 3,500 | - | - | - | 3,500 |
| | | 2021 | 750 | - | - | - | 750 |
| 2023 6,000 6,000 | | 2022 | 2,250 | - | - | - | 2,250 |
| | | 2023 | 6,000 | - | - | - | 6,000 |

| Projects | Year | Bonds | State | Federal | Other | Total |
|---|--------|--------|--------|---------|-------|--------|
| Country Woods Subdivision Area Road Reconstruction | 2024 | 6,000 | - | - | - | 6,000 |
| | _ | 15,000 | - | - | - | 15,000 |
| Duben Ave Upgrade - Muldoon Rd to Bolin St | 2020 | 1,000 | - | - | - | 1,000 |
| | 2022 | 8,200 | - | - | - | 8,200 |
| | | 9,200 | - | - | - | 9,200 |
| E 20th Ave Pedestrian Improvements - Tikishla Park to Bragraw St | 2020 | 3,250 | - | - | - | 3,250 |
| Eagle River Ln Upgrade - Eagle River Rd to Ptarmigan Blvd | 2021 | - | 1,000 | - | - | 1,000 |
| | 2023 | - | 3,400 | - | - | 3,400 |
| | | - | 4,400 | - | - | 4,400 |
| Eagle River Traffic Mitigation Phase I - Business Blvd to Eagle River Rd | 2021 | - | 1,000 | - | - | 1,000 |
| | 2023 | - | 25,000 | - | - | 25,000 |
| | | - | 26,000 | - | - | 26,000 |
| Eagle River/Chugiak Road and Drainage Rehab | 2019 | - | - | - | 600 | 600 |
| | 2020 | - | - | - | 600 | 600 |
| | 2021 | - | 1,400 | - | 600 | 2,000 |
| | 2022 | - | 1,400 | - | 600 | 2,000 |
| | 2023 | - | 1,400 | - | 600 | 2,000 |
| | 2024 _ | - | 1,400 | - | 600 | 2,000 |
| | | - | 5,600 | - | 3,600 | 9,200 |
| Eagle St Surface Rehab - 3rd Ave to 6th Ave | 2023 | - | 1,000 | - | - | 1,000 |
| Fairview Area Alley Paving | 2021 | - | 2,000 | - | - | 2,000 |
| Gilmore and Prosperity Estates Subd Area Road Resurfacing | 2021 | - | 2,000 | - | - | 2,000 |
| Girdwood Airport Access Road Reconstruction | 2021 | - | 1,200 | - | - | 1,200 |
| | 2023 | - | 2,400 | - | - | 2,400 |
| | | - | 3,600 | - | - | 3,600 |
| Girdwood Comprehensive Road and Drainage Study | 2021 | - | 280 | - | - | 280 |
| Girdwood RSA Road and Drainage System Rehabilitation | 2021 | - | 2,500 | - | - | 2,500 |
| Golden View Dr Safety Upgrades - Rabbit Creek Rd to Romania Dr | 2021 | - | 16,000 | - | - | 16,000 |

| Projects | Year | Bonds | State | Federal | Other | Total |
|---|------|-------|--------|---------|-------|--------|
| Golden View Dr Safety Upgrades - Rabbit Creek Rd to Romania Dr | 2023 | - | 11,000 | - | - | 11,000 |
| | | - | 27,000 | - | - | 27,000 |
| House District 27 Residential Pavement Rehabilitation | 2021 | - | 1,500 | - | - | 1,500 |
| | 2022 | - | 1,500 | - | - | 1,500 |
| | 2023 | - | 1,500 | - | - | 1,500 |
| | 2024 | - | 1,500 | - | - | 1,500 |
| | | - | 6,000 | - | - | 6,000 |
| House District 28 Residential Pavement Rehabilitation | 2021 | - | 1,500 | - | - | 1,500 |
| | 2022 | - | 1,500 | - | - | 1,500 |
| | 2023 | - | 1,500 | - | - | 1,500 |
| | 2024 | - | 1,500 | - | - | 1,500 |
| | _ | - | 6,000 | - | - | 6,000 |
| Image Dr/Reflection Dr Area Road Reconstruction | 2019 | 2,000 | - | - | - | 2,000 |
| | 2020 | 7,500 | - | - | - | 7,500 |
| | | 9,500 | - | - | - | 9,500 |
| Intersection Resurfacing | 2019 | 100 | _ | - | _ | 100 |
| - | 2020 | 150 | - | - | - | 150 |
| | 2021 | 150 | - | - | - | 150 |
| | 2022 | 150 | - | - | - | 150 |
| | 2023 | 150 | - | - | - | 150 |
| | 2024 | 150 | - | - | - | 150 |
| | | 850 | - | - | - | 850 |
| Klatt Rd Surface Rehab Phase II - Puma St to Spyglass Cir | 2021 | 200 | - | - | - | 200 |
| | 2022 | 1,800 | - | - | - | 1,800 |
| | _ | 2,000 | - | - | - | 2,000 |
| Kwik Log Subdivision Area Surface Rehab | 2019 | 150 | - | - | - | 150 |
| Lake Otis Pkwy Surface Rehab - Abbott Rd to Huffman Rd | 2020 | 1,000 | - | - | - | 1,000 |
| | 2021 | 4,000 | - | - | - | 4,000 |
| | 2022 | 4,000 | | - | - | 4,000 |
| | _ | 9,000 | - | - | - | 9,000 |
| Laviento Dr Extension/Reconstruction - King St to 87th Ave | 2021 | - | 2,000 | - | - | 2,000 |

| Lois Dr Upgrade - Northern Lights Bivd to W 36th Ave 2021 | Projects | Year | Bonds | State | Federal | Other | Total |
|--|---------------------------------------|------|--------|--------|---------|-------|--------|
| Lois Drive Survey and Design 2019 500 - - 500 | | 2021 | - | 3,000 | - | - | 3,000 |
| Lois Drive Survey and Design 2019 500 - - 500 | | 2023 | - | 6,000 | - | - | 6,000 |
| M St Improvements - 4th Ave to 5th Ave Mode Ave Midtown Corridor Improvements, Denali St Area - Fireweed to Tudor Rd 2021 3,000 - - - 3,000 2022 2,000 - - - 2,000 2023 9,000 - - - 9,000 2024 9,000 - - - 9,000 23,000 - - - 23,000 2025 - 7,000 - - 2,000 2026 - 7,000 - - 7,000 2027 - 7,000 - - 7,000 2028 - 7,000 - - 1,000 2029 - 7,000 - - 1,000 2020 - 9,000 - - 1,000 2021 - 9,000 - - 1,000 2022 - 7,000 - - 1,000 2023 - 1,000 - - 1,000 2024 1,000 - - 1,000 2025 - 1,000 - - 1,000 2026 - 1,000 - - 1,000 2027 - 1,000 - - 1,000 2028 - 1,000 - - 1,000 2029 - 1,000 - - 1,000 2029 - 1,250 - - 1,250 2020 2,000 - - 5,000 2020 2,000 - - 5,000 2020 2,000 - - 2,000 2020 2,000 - 2,000 2020 2,000 - 2,000 2020 2,000 2,000 2020 2,000 2,0 | | _ | - | 9,000 | - | - | 9,000 |
| Midtown Corridor Improvements, Denali St Area - Fireweed to Tudor Rd 2022 2,000 - - 2,000 2,00 | Lois Drive Survey and Design | 2019 | 500 | - | - | - | 500 |
| Denali St Area - Fireweed to Tudor Rd | | 2020 | 2,000 | - | - | - | 2,000 |
| Mountain Air Dr/Hillside Dr Extension 2021 2,000 - - 9,000 | | 2021 | 3,000 | - | - | - | 3,000 |
| Mountain Air Dr/Hillside Dr Extension 2021 - 2,000 - - 23,000 | | 2022 | 2,000 | - | - | - | 2,000 |
| Mountain Air Dr/Hillside Dr Extension 2021 - 2,000 - 2,000 | | 2023 | 9,000 | - | - | - | 9,000 |
| Mountain Air Dr/Hillside Dr Extension 2021 2022 - 7,000 - 7,000 - 7,000 - 2,000 2022 2 - 7,000 - 9,000 - 9,000 - 9,000 Mountain View Dr/Bragaw St Surface Rehab - Taylor St to McCarrey St 2020 1,300 1,300 - 1,300 Northern Lights Blvd Eastbound Capacity Improvements - Lake Otis Pkwy to Bragaw St 2024 1,000 1,000 - 1,000 Northwood Dr Extension - Dimond Blvd to Strawberry Rd 2021 - 3,000 3,000 - 14,000 - 14,000 Ocean Dock Rd Upgrade - Port Entrance to Whitney Rd 2020 750 750 - 750 Entrance to Whitney Rd 2021 1,250 1,250 - 3,000 Old Seward Hwy Surface Rehab - Tudor Rd to International Airport Rd 2019 500 5,000 - 5,000 Old Seward Hwy/Huffman Rd Area Local Road Rehab 2021 - 1,000 2,500 - 2,500 Old Seward Hwy/Huffman Rd Area Local Road Rehab 2021 - 1,000 2,500 Opal Dr Road and Drainage Rehab 2022 - 1,000 3,000 Pleasant Valley Subdivision Area Road and Drainage Rehab 2020 3,000 5,000 2023 5,000 5,000 - 5,000 | | 2024 | 9,000 | - | - | - | 9,000 |
| 2022 - 7,000 - 7,000 - 9,000 | | | 23,000 | - | - | - | 23,000 |
| - 9,000 | Mountain Air Dr/Hillside Dr Extension | 2021 | - | 2,000 | - | _ | 2,000 |
| Mountain View Dr/Bragaw St Surface Rehab - Taylor St to McCarrey St 2020 1,300 - - 1,300 Northern Lights Blvd Eastbound Capacity Improvements - Lake Otis Pkwy to Bragaw St 2024 1,000 - - 1,000 Northwood Dr Extension - Dimond Blvd to Strawberry Rd 2021 - 3,000 - - 3,000 Ocean Dock Rd Upgrade - Port Entrance to Whitney Rd 2020 750 - - 750 Entrance to Whitney Rd 2021 1,250 - - - 3,000 Old Seward Hwy Surface Rehab - Tudor Rd to International Airport Rd 2019 500 - - 5,000 Old Seward Hwy/Huffman Rd Area Local Road Rehab 2021 - 1,000 - - 2,500 Opal Dr Road and Drainage Rehab 2022 - 1,000 - - 1,000 Pleasant Valley Subdivision Area Road and Drainage Rehab 2023 5,000 - - - 5,000 | | 2022 | - | 7,000 | - | - | 7,000 |
| Northern Lights Blvd Eastbound Capacity Improvements - Lake Otis Pkwy to Bragaw St 2024 1,000 - - - 1,000 - - 3,000 - - 3,000 1,000 - - 3,000 - - 3,000 - - 3,000 - - 14,000 - 17,000 - 17,000 - 17,000 - 17,000 - 17,000 - 17,000 - 17,000 - - 17,000 - - 17,000 - - 17,000 - - 17,000 - - 17,000 - - 17,000 - - 17,000 - - 1,000 - - - 1,000 - - - 1,000 - - - 1,000 - - - 1,000 - - - 1,000 - - - 1,000 - - - - 1,000 - - - - 1,000 - - - - 1,000 - - - - - - - - - | | _ | - | 9,000 | - | - | 9,000 |
| Northwood Dr Extension - Dimond Blvd to Strawberry Rd 2021 | | 2020 | 1,300 | - | - | - | 1,300 |
| to Strawberry Rd 2023 | Capacity Improvements - Lake Otis | 2024 | 1,000 | - | - | - | 1,000 |
| Company Comp | | 2021 | - | 3,000 | - | - | 3,000 |
| Ocean Dock Rd Upgrade - Port Entrance to Whitney Rd 2020 750 - - - 750 2021 1,250 - - - 1,250 2023 3,000 - - - 3,000 5,000 - - - 5,000 Old Seward Hwy Surface Rehab - Tudor Rd to International Airport Rd 2019 500 - - - 500 2020 2,000 - - - - 2,000 2020 2,500 - - - 2,500 Old Seward Hwy/Huffman Rd Area Local Road Rehab 2021 - 1,000 - - 1,000 Opal Dr Road and Drainage Rehab 2022 - 1,000 - - 1,000 Pleasant Valley Subdivision Area Road and Drainage Rehab 2020 3,000 - - - 3,000 2023 5,000 - - - - 5,000 | | 2023 | - | 14,000 | - | - | 14,000 |
| Entrance to Whitney Rd 2021 | | | - | 17,000 | - | - | 17,000 |
| 2023 3,000 - - - 3,000 | | 2020 | 750 | - | - | - | 750 |
| 5,000 - - 5,000 Old Seward Hwy Surface Rehab - Tudor Rd to International Airport Rd 2019 500 - - - 500 2020 2,000 - - - 2,000 2,500 - - - 2,500 Old Seward Hwy/Huffman Rd Area Local Road Rehab 2021 - 1,000 - - 1,000 Opal Dr Road and Drainage Rehab 2022 - 1,000 - - 1,000 Pleasant Valley Subdivision Area Road and Drainage Rehab 2020 3,000 - - - 3,000 2020 5,000 - - - 5,000 | | 2021 | 1,250 | - | - | - | 1,250 |
| Old Seward Hwy Surface Rehab - Tudor Rd to International Airport Rd 2019 500 - - - 500 2020 2,000 - - - 2,500 Old Seward Hwy/Huffman Rd Area Local Road Rehab 2021 - 1,000 - - 1,000 Opal Dr Road and Drainage Rehab 2022 - 1,000 - - 1,000 Pleasant Valley Subdivision Area Road and Drainage Rehab 2020 3,000 - - - 3,000 2023 5,000 - - - 5,000 | | 2023 | 3,000 | - | - | - | 3,000 |
| Tudor Rd to International Airport Rd 2020 2,000 - - - 2,000 2,500 - - - 2,500 Old Seward Hwy/Huffman Rd Area Local Road Rehab 2021 - 1,000 - - 1,000 Opal Dr Road and Drainage Rehab 2022 - 1,000 - - - 1,000 Pleasant Valley Subdivision Area Road and Drainage Rehab 2020 3,000 - - - 3,000 2023 5,000 - - - 5,000 | | | 5,000 | - | - | - | 5,000 |
| 2,500 - - 2,500 | | 2019 | 500 | - | - | - | 500 |
| Old Seward Hwy/Huffman Rd Area Local Road Rehab 2021 - 1,000 - - 1,000 Opal Dr Road and Drainage Rehab 2022 - 1,000 - - - 1,000 Pleasant Valley Subdivision Area Road and Drainage Rehab 2020 3,000 - - - 3,000 2023 5,000 - - - 5,000 | | 2020 | 2,000 | - | - | - | 2,000 |
| Local Road Rehab 2022 - 1,000 1,000 Opal Dr Road and Drainage Rehab 2022 - 1,000 3,000 Pleasant Valley Subdivision Area Road and Drainage Rehab 2020 3,000 3,000 2023 5,000 5,000 | | | 2,500 | - | - | - | 2,500 |
| Pleasant Valley Subdivision Area Road and Drainage Rehab 2020 3,000 - - - - 3,000 2023 5,000 - - - 5,000 | | 2021 | - | 1,000 | - | - | 1,000 |
| and Drainage Rehab 2023 | Opal Dr Road and Drainage Rehab | 2022 | - | 1,000 | - | - | 1,000 |
| 2023 5,000 5,000 | | 2020 | 3,000 | - | - | - | 3,000 |
| 8,000 8,000 | | 2023 | 5,000 | - | - | - | 5,000 |
| | | _ | 8,000 | - | - | - | 8,000 |

| Projects | Year | Bonds | State | Federal | Other | Total |
|---|--------|--------|--------|---------|-------|--------|
| Potter Valley Rd Surface Rehab - Old Seward Hwy to Greece Dr | 2021 | 300 | - | - | - | 300 |
| | 2023 | 3,000 | - | - | - | 3,000 |
| | _ | 3,300 | - | - | - | 3,300 |
| Providence Dr Surface Rehab - Lake Otis Pkwy to Elmore Rd | 2020 | 500 | - | - | - | 500 |
| • | 2021 | 2,100 | - | - | - | 2,100 |
| | _ | 2,600 | - | - | - | 2,600 |
| Queensgate Subdivision Area Road Reconstruction | 2022 | - | 9,000 | - | - | 9,000 |
| Quinhagak St Upgrade - E Dowling Rd to Askeland Dr | 2023 | 1,500 | - | - | - | 1,500 |
| | 2024 | 4,000 | - | - | - | 4,000 |
| | _ | 5,500 | - | - | - | 5,500 |
| Recycled Asphalt Pavement (RAP) and Subbase Rehabilitation | 2019 | 600 | - | - | - | 600 |
| | 2020 | 1,000 | - | - | - | 1,000 |
| | 2021 | 1,000 | - | - | - | 1,000 |
| | 2022 | 1,000 | - | - | - | 1,000 |
| | 2023 | 1,000 | - | - | - | 1,000 |
| | 2024 | 1,000 | - | - | - | 1,000 |
| | | 5,600 | - | - | - | 5,600 |
| Regal Mountain Dr Area Reconstruction | 2021 | - | 4,000 | - | - | 4,000 |
| Road and Storm Drain Improvements Annual Program | 2019 | 1,000 | - | - | - | 1,000 |
| | 2020 | 2,000 | - | - | - | 2,000 |
| | 2021 | 2,000 | - | - | - | 2,000 |
| | 2022 | 2,000 | - | - | - | 2,000 |
| | 2023 | 2,000 | - | - | - | 2,000 |
| | 2024 _ | 2,000 | - | - | - | 2,000 |
| | | 11,000 | - | - | - | 11,000 |
| Senate District H Residential Pavement Rehabilitation | 2021 | - | 3,000 | - | - | 3,000 |
| | 2022 | - | 3,000 | - | - | 3,000 |
| | 2023 | - | 3,000 | - | - | 3,000 |
| | 2024 _ | - | 3,000 | - | - | 3,000 |
| | | - | 12,000 | - | - | 12,000 |
| Senate District I Residential Pavement Rehabilitation | 2021 | - | 3,000 | - | - | 3,000 |
| | 2022 | - | 3,000 | - | - | 3,000 |

| Projects | Year | Bonds | State | Federal | Other | Total |
|---|------|-------|--------|---------|-------|--------|
| Senate District I Residential Pavement Rehabilitation | 2023 | - | 3,000 | - | - | 3,000 |
| | 2024 | - | 3,000 | - | - | 3,000 |
| | | - | 12,000 | - | - | 12,000 |
| Senate District J Residential Pavement Rehabilitation | 2021 | - | 3,000 | - | - | 3,000 |
| | 2022 | - | 3,000 | - | - | 3,000 |
| | 2023 | - | 3,000 | - | - | 3,000 |
| | 2024 | - | 3,000 | - | - | 3,000 |
| | | - | 12,000 | - | - | 12,000 |
| Senate District K Residential Pavement Rehabilitation | 2021 | - | 3,000 | - | - | 3,000 |
| | 2022 | - | 3,000 | - | - | 3,000 |
| | 2023 | - | 3,000 | - | - | 3,000 |
| | 2024 | - | 3,000 | - | - | 3,000 |
| | | - | 12,000 | - | - | 12,000 |
| Senate District L Residential Pavement Rehabilitation | 2021 | - | 3,000 | - | - | 3,000 |
| | 2022 | - | 3,000 | - | - | 3,000 |
| | 2023 | - | 3,000 | - | - | 3,000 |
| | 2024 | - | 3,000 | - | - | 3,000 |
| | | - | 12,000 | - | - | 12,000 |
| Senate District M Residential Pavement Rehabilitation | 2021 | - | 3,000 | - | - | 3,000 |
| | 2022 | - | 3,000 | - | - | 3,000 |
| | 2023 | - | 3,000 | - | - | 3,000 |
| | 2024 | - | 3,000 | - | - | 3,000 |
| | | - | 12,000 | - | - | 12,000 |
| Small Boat Harbor Access Rd Upgrade - Ship Creek to Small Boat Harbor | 2021 | - | 1,000 | - | - | 1,000 |
| Sperstad Subdivision Area Road Reconstruction | 2020 | 750 | - | - | - | 750 |
| | 2022 | 3,500 | - | - | - | 3,500 |
| | _ | 4,250 | - | - | - | 4,250 |
| Spruce St Upgrade/Extension - Dowling Rd to 68th Ave | 2021 | 5,000 | - | - | - | 5,000 |
| | 2022 | 4,900 | - | - | - | 4,900 |
| | _ | 9,900 | - | - | - | 9,900 |
| Tall Spruce/Whitehall/Crawford/Terry Resurfacing | 2019 | 300 | - | - | - | 300 |

| Projects | Year | Bonds | State | Federal | Other | Total |
|---|------|--------|-------|---------|-------|--------|
| Tudor Centre Dr/Diplomacy Dr Area Resurfacing | 2019 | 2,500 | - | - | - | 2,500 |
| Turnagain St Upgrade - Northern Lights Blvd to 35th Ave | 2024 | 2,000 | - | - | - | 2,000 |
| W 32nd and E 33rd Ave Upgrades - Arctic Blvd to Old Seward Hwy | 2020 | 2,000 | - | - | - | 2,000 |
| | 2021 | 4,000 | - | - | - | 4,000 |
| | 2022 | 4,000 | - | - | - | 4,000 |
| | 2023 | 4,000 | - | - | - | 4,000 |
| | _ | 14,000 | - | - | - | 14,000 |
| W Dimond Blvd Upgrade Phase II - Jodhpur Rd to Westpark Dr | 2021 | - | 1,500 | - | - | 1,500 |
| | 2023 | - | 7,000 | - | - | 7,000 |
| | | - | 8,500 | - | - | 8,500 |
| Waldron/Alpenhorn Surface Rehab - Brayton Dr to Lake Otis Pkwy | 2020 | 400 | - | - | - | 400 |
| | 2021 | 1,600 | - | - | - | 1,600 |
| | _ | 2,000 | - | - | - | 2,000 |
| Wentworth St Surface Rehab - Northwestern Ave to South End | 2022 | - | 250 | - | - | 250 |
| Whitney Dr Upgrade - North C St to Post Rd | 2022 | 750 | - | - | - | 750 |
| | 2023 | 2,250 | - | - | - | 2,250 |
| | 2024 | 9,000 | - | - | - | 9,000 |
| | _ | 12,000 | - | - | - | 12,000 |
| Zodiac Manor Subd Area Surface Rehab Phase 1 | 2020 | 300 | - | - | - | 300 |
| PME - Safety | | | | | | |
| 15th Ave at Sitka St Pedestrian Crossing Improvements | 2021 | - | 250 | - | - | 250 |
| 4th Ave Signals and Lighting Upgrade - A St to E St | 2019 | 3,000 | - | - | - | 3,000 |
| | 2020 | 2,000 | - | - | - | 2,000 |
| | _ | 5,000 | - | - | - | 5,000 |
| 8th Ave at A St and C St Pedestrian Safety | 2021 | - | 250 | - | - | 250 |
| ADA Improvements | 2019 | 500 | - | - | - | 500 |
| • | 2020 | 500 | - | - | - | 500 |
| | 2021 | 500 | - | - | - | 500 |
| | 2022 | 500 | - | - | - | 500 |
| | 2023 | 500 | - | - | - | 500 |

| cts | Year | Bonds | State | Federal | Other | Total |
|--|------|-------|-------|---------|-------|-------|
| ADA Improvements | 2024 | 500 | - | - | - | 500 |
| | _ | 3,000 | - | - | - | 3,000 |
| Airport Heights Elementary School Walkway Connector - Condos to 16th Ave | 2021 | - | 100 | - | - | 100 |
| Anchorage Safe Routes to Schools | 2021 | - | 2,000 | - | - | 2,000 |
| | 2022 | - | 2,000 | - | - | 2,000 |
| | 2023 | - | 2,000 | - | - | 2,000 |
| | 2024 | - | 2,000 | - | - | 2,000 |
| | | - | 8,000 | - | - | 8,000 |
| ARDSA Street Light Improvements | 2019 | 250 | - | - | - | 250 |
| | 2020 | 500 | - | - | - | 500 |
| | 2021 | 500 | - | - | - | 500 |
| | 2022 | 500 | - | - | - | 500 |
| | 2023 | 500 | - | - | - | 500 |
| | 2024 | 500 | - | - | - | 500 |
| | _ | 2,750 | - | - | - | 2,750 |
| Boniface Pkwy Pedestrian Improvements - 22nd Ave to Debarr Rd | 2021 | - | 700 | - | - | 700 |
| | 2023 | - | 2,700 | - | - | 2,700 |
| | _ | - | 3,400 | - | - | 3,400 |
| Cordova St ADA Improvements - 3rd Ave to 16th Ave | 2021 | - | 1,000 | - | - | 1,000 |
| Cordova St Lighting Improvements - 3rd Ave to 16th Ave | 2023 | - | 1,000 | - | - | 1,000 |
| Cordova St Trail Connections to Ship Creek and Chester Creek | 2022 | - | 500 | - | - | 500 |
| | 2024 | - | 1,000 | - | - | 1,000 |
| | | - | 1,500 | - | - | 1,500 |
| Dale St Pedestrian Improvements - 40th Ave to Tudor Rd | 2021 | - | 900 | - | - | 900 |
| Dowling and Sunchase Bus Turnout/Stop | 2020 | 200 | - | - | - | 200 |
| Downtown Lighting and Signals Upgrades | 2021 | 2,000 | - | - | - | 2,000 |
| | 2022 | 2,000 | - | - | - | 2,000 |
| | 2023 | 2,000 | - | - | - | 2,000 |
| | 2024 | 2,000 | - | - | - | 2,000 |
| | _ | 8,000 | - | - | - | 8,000 |

| Projects | Year | Bonds | State | Federal | Other | Total |
|--|--------|-------|--------|---------|-------|--------|
| East Northern Lights Blvd Pedestrian Overpass ADA Improvements at Rogers Park Elementary | 2024 | - | 5,100 | - | - | 5,100 |
| Fairview Area Lighting Upgrades | 2021 | - | 1,000 | - | - | 1,000 |
| Fireweed Ln at Arctic Blvd Pedestrian Safety | 2021 | - | 200 | - | - | 200 |
| • | 2023 | - | 500 | - | - | 500 |
| | _ | - | 700 | - | - | 700 |
| Lake Otis Pkwy Pedestrian Overpass ADA Improvements at Lake Otis Elementary | 2022 | - | 4,900 | - | - | 4,900 |
| Lower Ship Creek Trail Connections | 2021 | 1,000 | - | - | - | 1,000 |
| | 2023 | - | 13,000 | - | - | 13,000 |
| | _ | 1,000 | 13,000 | - | - | 14,000 |
| Maplewood St Trail Connection - Sitka St to Bannister Dr | 2021 | - | 500 | - | - | 500 |
| | 2023 | - | 1,000 | - | - | 1,000 |
| | | - | 1,500 | - | - | 1,500 |
| Mesquite Cir and E 80th Ave Area Lighting Improvements | 2019 | 500 | - | - | - | 500 |
| Mountain View Area Traffic and Pedestrian Safety | 2021 | - | 500 | - | - | 500 |
| Mountain View Dr Pedestrian Lighting Improvements Phase II - Lane St to Boniface Pkwy | 2021 | - | 500 | - | - | 500 |
| | 2023 | - | 2,000 | - | - | 2,000 |
| | _ | - | 2,500 | - | - | 2,500 |
| North Fairview Bike and Pedestrian Safety Improvements | 2021 | - | 500 | - | - | 500 |
| | 2023 | - | 3,500 | - | - | 3,500 |
| | | - | 4,000 | - | - | 4,000 |
| Nunaka Valley Area Lighting Improvements | 2021 | - | 800 | - | - | 800 |
| | 2022 | - | 800 | - | - | 800 |
| | 2023 | - | 800 | - | - | 800 |
| | 2024 _ | - | 800 | - | - | 800 |
| | | - | 3,200 | - | - | 3,200 |
| Oberg Rd Safety Trail - Deer Park Dr to Homestead Rd | 2021 | - | 500 | - | - | 500 |
| Pedestrian Safety and Rehab Annual Program | 2019 | 1,000 | - | - | - | 1,000 |
| | 2020 | 1,000 | - | - | - | 1,000 |

| Projects | Year | Bonds | State | Federal | Other | Total |
|--|--------|-------|-------|---------|-------|--------|
| Pedestrian Safety and Rehab Annual Program | 2021 | 1,000 | 1,000 | - | - | 2,000 |
| | 2022 | 1,000 | 1,000 | - | - | 2,000 |
| | 2023 | 1,000 | 1,000 | - | - | 2,000 |
| | 2024 _ | 1,000 | 1,000 | - | - | 2,000 |
| | | 6,000 | 4,000 | - | - | 10,000 |
| Peters Creek Starner Bridge Replacement | 2021 | - | 4,000 | - | - | 4,000 |
| Reka Dr Southside Separated Pedestrian Facility and Storm Drain Replacement - Bragaw St to Pine St | 2019 | 5,200 | - | - | - | 5,200 |
| Rogers Park Elementary School Overpass Replacement | 2022 | - | 5,100 | - | - | 5,100 |
| Sound Barrier/Retaining Wall Replacement | 2019 | 250 | - | - | - | 250 |
| | 2020 | 250 | - | - | - | 250 |
| | 2021 | 250 | - | - | - | 250 |
| | 2022 | 250 | - | - | - | 250 |
| | 2023 | 250 | - | - | - | 250 |
| | 2024 _ | 250 | - | - | - | 250 |
| | | 1,500 | - | - | - | 1,500 |
| South Addition Sidewalk Rehab | 2021 | - | 500 | - | - | 500 |
| Spenard Area Railroad Crossing Pedestrian Safety Improvements | 2021 | - | 100 | - | - | 100 |
| Stairway Replacement - Saturday Market to ARR Depot | 2021 | - | 350 | - | - | 350 |
| Voyles Blvd Safety Trail - South Peters Creek Exit to Homestead Rd | 2021 | - | 500 | - | - | 500 |
| W 13th Ave Retaining Wall Replacement at R St | 2021 | - | 50 | - | - | 50 |
| | 2022 | - | 250 | - | - | 250 |
| | | - | 300 | - | - | 300 |
| Wright St at E Tudor Rd Pedestrian Safety | 2021 | - | 200 | - | - | 200 |
| | 2023 | - | 400 | - | - | 400 |
| | | - | 600 | - | - | 600 |
| PME - Storm Drainage | | | | | | |
| 2nd Ave/Nelchina St Area Storm Drain Improvements Phase II | 2020 | 2,600 | - | - | - | 2,600 |
| 4th Ave and Reeve Blvd Area Drainage Improvements | 2020 | 400 | - | - | - | 400 |

| Projects | Year | Bonds | State | Federal | Other | Total |
|--|--------|--------|-------|---------|-------|--------|
| 64th Ave and Meadow St Area Drainage Improvements | 2020 | 3,000 | - | - | - | 3,000 |
| Barnan Subd Area Drainage Improvements | 2020 | 500 | - | - | - | 500 |
| | 2021 | 1,500 | - | - | - | 1,500 |
| | _ | 2,000 | - | - | - | 2,000 |
| Campbell Woods Subd Area Road and Drainage Improvements | 2019 | 4,000 | - | - | - | 4,000 |
| | 2020 | 4,800 | - | - | - | 4,800 |
| | 2022 | 5,700 | - | - | - | 5,700 |
| | | 14,500 | - | - | - | 14,500 |
| Chester Creek Flooding - Lagoon to A St | 2020 | 2,100 | - | - | - | 2,100 |
| Chugiak - Eagle River Areawide Aquifer Study | 2021 | - | 500 | - | - | 500 |
| Chugiak - Eagle River Areawide Drainage Plan | 2021 | - | 500 | - | - | 500 |
| Columbine St Area Drainage Improvements | 2022 | 1,000 | - | - | - | 1,000 |
| | 2024 | 5,000 | - | - | - | 5,000 |
| | | 6,000 | - | - | - | 6,000 |
| E 68th Ave/Greenwood Dr Area Drainage Improvements | 2019 | 300 | - | - | - | 300 |
| Elmrich Subdivision Area Drainage | 2021 | - | 100 | - | - | 100 |
| Fish Creek Improvements Phase V - Cook Inlet to Lake Otis Pkwy | 2020 | 500 | - | - | - | 500 |
| Flooding, Glaciation, and Drainage Annual Program | 2019 | 1,400 | - | - | - | 1,400 |
| | 2020 | 2,000 | - | - | - | 2,000 |
| | 2021 | 2,000 | - | - | - | 2,000 |
| | 2022 | 2,000 | - | - | - | 2,000 |
| | 2023 | 2,000 | - | - | - | 2,000 |
| | 2024 _ | 2,000 | - | - | - | 2,000 |
| | | 11,400 | - | - | - | 11,400 |
| Four Seasons Mobile Home Park Area Storm Drain Improvements | 2019 | 400 | - | - | - | 400 |
| | 2020 _ | 1,600 | - | - | - | 1,600 |
| | | 2,000 | - | - | - | 2,000 |
| Juneau St/Karluk St Area Storm Drain Improvements - 16th Ave to 20th Ave | 2020 | 1,300 | - | - | - | 1,300 |

| Projects | Year | Bonds | State | Federal | Other | Total |
|--|------|-------|-------|---------|-------|-------|
| Lakehurst Dr Area Drainage Improvements Phase IV | 2020 | 200 | - | - | - | 200 |
| Lakeridge Subd Area Drainage Improvements | 2020 | 400 | - | - | - | 400 |
| | 2021 | 1,600 | - | - | - | 1,600 |
| | _ | 2,000 | - | - | - | 2,000 |
| Little Campbell Creek Basin Improvements | 2021 | - | 1,000 | - | - | 1,000 |
| | 2022 | - | 1,000 | - | - | 1,000 |
| | 2023 | - | 1,000 | - | - | 1,000 |
| | 2024 | - | 1,000 | - | - | 1,000 |
| | | - | 4,000 | - | - | 4,000 |
| Low Impact Development Annual Program | 2019 | 250 | - | - | - | 250 |
| | 2020 | 250 | - | - | - | 250 |
| | 2021 | 250 | - | - | - | 250 |
| | 2022 | 250 | - | - | - | 250 |
| | 2023 | 250 | - | - | - | 250 |
| | 2024 | 250 | - | - | - | 250 |
| | | 1,500 | - | - | - | 1,500 |
| Mary and Ellen Ave Area Storm Drainage | 2021 | - | 1,000 | - | - | 1,000 |
| | 2023 | - | 2,000 | - | - | 2,000 |
| | | - | 3,000 | - | - | 3,000 |
| Nichols St Area Drainage | 2020 | 100 | - | - | - | 100 |
| Old Seward Hwy/Int'l Airport Rd Area Storm Reconstruction | 2021 | - | 500 | - | - | 500 |
| | 2023 | - | 3,000 | - | - | 3,000 |
| | _ | - | 3,500 | - | - | 3,500 |
| Porcupine Trail Rd at Rabbit Creek Bridge Replacement | 2021 | - | 300 | - | - | 300 |
| Silver Spruce Dr Area Drainage | 2020 | 50 | - | - | _ | 50 |
| Spinnaker Dr Area Storm Drain Improvements | 2022 | 1,100 | - | - | - | 1,100 |
| Storm Drain Condition Assessment and Rehabilitation Program | 2019 | 1,000 | - | - | - | 1,000 |
| | 2020 | 1,000 | - | - | - | 1,000 |
| | 2021 | 1,000 | - | - | - | 1,000 |
| | 2022 | 1,000 | - | - | - | 1,000 |
| | 2023 | 1,000 | - | - | - | 1,000 |
| | | | | | | |

| Projects | Year | Bonds | State | Federal | Other | Total |
|---|-------|---------|---------|---------|-------|---------|
| Storm Drain Condition Assessment and Rehabilitation Program | 2024 | 1,000 | - | - | - | 1,000 |
| | _ | 6,000 | - | - | - | 6,000 |
| PME Public Works Misc | | | | | | |
| Geneva Woods South Subd Area Drainage Improvements | 2020 | 400 | - | - | - | 400 |
| | 2021 | 1,600 | - | - | - | 1,600 |
| | _ | 2,000 | - | - | - | 2,000 |
| | Total | 336,570 | 385,430 | - | 3,600 | 725,600 |

11th Ave/12th Ave Area Road Reconstruction - East of Valley St

Project ID PW2014080 Department Project Management & Engineering

Project TypeReconstructionStart DateNovember 2014LocationAssembly: Section 5, Seats H & I,End DateOctober 2025

Community: Northeast, 15-H: Elmendorf

Description

Reconstruct 11th Avenue, 12th Avenue, and LaLande Place. Improvements are expected to include a new road base, storm drain installation, and upgraded lighting.

Comments

Design is underway and was funded with a 2014 state grant. State grant funding is being pursued for construction. The project area is in a future priority Reinvest Focus Area (RDA) as identified in the Anchorage 2040 Land Use Plan.

| | | 2019 | 2020 | 2021 | 2022 | 2023 | 2024 | Total |
|-----------------------------|--------------------------------|------|------|------|-------|------|------|-------|
| Revenue Sources | Fund | | | | | | | |
| SOA Grant Revenue-Direct | 441900 - ARDSA CIP Grant | - | - | - | 3,900 | - | - | 3,900 |
| Total | (in thousands) | - | - | - | 3,900 | - | - | 3,900 |

120th Ave Upgrade - Johns Rd to Old Seward Hwy

Project ID PME08029 Department Project Management & Engineering

Project Type Upgrade Start Date July 2009

Location Assembly: Section 6, Seats J & K, 24-L: End Date October 2022

Oceanview, Community: Old

Seward/Oceanview

Description

This project will upgrade a local road that serves Oceanview Elementary. Improvements are expected to include a new road base, pavement, curbs, drainage, pedestrian facilities, and street lights.

Comments

Design study is underway. Construction is anticipated in 2021 depending on the availability of funding. High density residential development along 120th Avenue has increased pedestrian and vehicular traffic. The existing strip-paved road, drainage, street lighting, and pedestrian facilities are inadequate.

The grant funding may be used for planning, design, utility work, obtaining rights of way and easements, and any activity associated with upgrading the roadway and its amenities.

Ranked as priority #1 by the Old Seward/Oceanview Community Council for 2019.

| | | 2019 | 2020 | 2021 | 2022 | 2023 | 2024 | Total |
|--------------------|-------------------------------|-------|------|-------|------|------|------|-------|
| Revenue Sources | Fund | | | | | | | |
| Bond Sale Proceeds | 441100 - ARDSA CIP Bond | 1,000 | - | 8,000 | - | - | - | 9,000 |
| Total (| (in thousands) | 1,000 | - | 8,000 | - | - | - | 9,000 |

15th Ave at Sitka St Pedestrian Crossing Improvements

Project ID PW2014081 Department Project Management & Engineering

Project TypeImprovementStart DateOctober 2021LocationAssembly: Section 1, Seat B, 20-J:End DateOctober 2025

Downtown Anchorage, Community:

Airport Heights

Description

Construct a pedestrian crossing at the intersection. Study the feasibility of adding a traffic signal.

Comments

The project has not started. State grant funding is proposed. There are no pedestrian crossings on 15th Avenue between Medfra Street and Lake Otis Parkway. This project is included in the Anchorage Pedestrian Plan. The project is a high priority for the Airport Heights Community Council.

This project was ranked as priority #18 for the Fairview Community Council for 2019.

| | | 2019 | 2020 | 2021 | 2022 | 2023 | 2024 | Total |
|-----------------------------|--------------------------------|------|------|------|------|------|------|-------|
| Revenue Sources | Fund | | | | | | | |
| SOA Grant Revenue-Direct | 441900 - ARDSA CIP Grant | - | - | 250 | - | - | - | 250 |
| Total | (in thousands) | - | - | 250 | - | - | - | 250 |

15th Ave Surface Rehab - Minnesota Dr to Gambell St

Project ID PW2013016 Department Project Management & Engineering

Project TypeRehabilitationStart DateOctober 2019LocationAssembly: Section 1, Seat B, 20-J:End DateOctober 2023

Downtown Anchorage, Community: South Addition

South Addition

Description

Rehabilitate the surface of 15th Avenue and construct Americans with Disabilities Act (ADA) improvements as needed.

Comments

The project has not started. Project funding is programmed with local road bonds.

This collector street is suffering from rutting and general pavement failure. This project is a priority for the Street Maintenance Department. The eastern half of the project is an Reinvest Focus Area (RFA) as identified in the Anchorage 2040 Land Use Plan.

| | | 2019 | 2020 | 2021 | 2022 | 2023 | 2024 | Total |
|--------------------|-------------------------------|------|------|-------|------|------|------|-------|
| Revenue Sources | Fund | | | | | | | |
| Bond Sale Proceeds | 441100 - ARDSA CIP Bond | 500 | - | 3,200 | - | - | - | 3,700 |
| Total (| (in thousands) | 500 | - | 3,200 | - | - | - | 3,700 |

2nd Ave/Nelchina St Area Storm Drain Improvements Phase II

Project ID PW2014003 Project Management & Engineering Department

Project Type Replacement **Start Date** May 2015

Location Assembly: Section 1, Seat B, 20-J: **End Date** October 2022

Downtown Anchorage, Community: Downtown

Description

Replace or slip-line existing storm drain pipe.

Comments

Phase I project completed in coordination with an Anchorage Water & Wastewater Utility (AWWU) project in 2016/2017. 2020 bond funding is for Phase II construction. The existing pipe is in a state of disrepair and this project is a high priority for Street Maintenance.

| | | 2019 | 2020 | 2021 | 2022 | 2023 | 2024 | Total |
|--------------------|-------------------------------|------|-------|------|------|------|------|-------|
| Revenue Sources | Fund | | | | | | | |
| Bond Sale Proceeds | 441100 - ARDSA CIP Bond | - | 2,600 | - | - | - | - | 2,600 |
| Total (| (in thousands) | - | 2,600 | - | - | - | - | 2,600 |

36th Ave Resurfacing - Old Seward Hwy to Lake Otis Pkwy

Project ID PME2016010 Department Project Management & Engineering

Project TypeRehabilitationStart DateJune 2018LocationAssembly: Section 4, Seats F & G, 17-I:End DateOctober 2021

University, 18-I: Spenard, Community: Rogers Park, Community: Tudor Area

Description

Resurface 36th Avenue and bring all pedestrian facilities into Americans with Disabilities Act (ADA) compliance.

Comments

Design study is underway. Construction is anticipated in phases.

The first lift of pavement is nearly worn through in places as evidenced by deep rutting. Some segments were rated Condition F in the 2017 Governmental Accounting Standards Board (GASB) road survey.

| | | 2019 | 2020 | 2021 | 2022 | 2023 | 2024 | Total |
|----------------------|-------------------------------|------|-------|------|------|-------|------|-------|
| Revenue Sources | Fund | | | ' | | | | |
| Bond Sale Proceeds | 441100 - ARDSA CIP Bond | - | 3,500 | - | - | 4,000 | - | 7,500 |
| Total (in thousands) | | _ | 3,500 | - | - | 4,000 | - | 7,500 |

42nd Ave Upgrade - Lake Otis Pkwy to Florina St

Project ID PW2014013 Department Project Management & Engineering

Project TypeUpgradeStart DateJune 2018LocationAssembly: Section 4, Seats F & G, 17-I:End DateOctober 2024

University, Community: University Area

Description

This project will upgrade 42nd Avenue to current urban standards. Typical improvements include a new road base, storm drain installation, curb and gutters, pedestrian facilities, street lighting, and landscaping.

Comments

Design study is underway. The 2020 bond funding is to complete design. Construction is anticipated to begin in 2022 depending on the availability of funding. The Traffic Department conducted traffic volume studies in 2016 that determined this street is still heavily used. The project area is in a future priority Reinvest Focus Area (RFA) as identified in the Anchorage 2040 Land Use Plan.

42nd Avenue is a strip-paved local road with a high volume of vehicle and pedestrian traffic. Due to the flat terrain and the existence of little underground drainage, localized flooding and icing are constant hazards. The lighting levels are below current standards. There are no pedestrian facilities on the street although there is a heavy amount of non-motorized traffic along this corridor.

Ranked as the #1 priority of the University Area Community Council for 2019.

| | | 2019 | 2020 | 2021 | 2022 | 2023 | 2024 | Total |
|----------------------|-------------------------------|------|-------|------|-------|------|------|--------|
| Revenue Sources | Fund | | | | | | | |
| Bond Sale Proceeds | 441100 - ARDSA CIP Bond | - | 2,000 | - | 9,500 | - | - | 11,500 |
| Total (in thousands) | | - | 2,000 | - | 9,500 | - | - | 11,500 |

46th Ave Upgrade - Folker St to MOA Elmore Campus

Project ID PME2017003 Department Project Management & Engineering

Project TypeExtensionStart DateJune 2023LocationAssembly: Section 4, Seats F & G, 17-I:End DateOctober 2030

University, Community: Campbell Park

Description

The project will upgrade and extend 46th Avenue to provide the infrastructure for the development of municipal lands on the Elmore Road Campus. Improvements are expected to include a new road base, storm drain installation, curb and gutter, street lighting, pedestrian/bike facilities, landscaping, and would include improvements to the intersection of Piper Street and Tudor Road.

Comments

The project has not started. Bond funding is planned for design. Construction funding is anticipated to follow in future years and the plans for development become more certain. The project area is in a future priority Reinvest Focus Area (RFA) as identified in the Anchorage 2040 Land Use Plan.

| | | 2019 | 2020 | 2021 | 2022 | 2023 | 2024 | Total |
|--------------------|-------------------------------|------|------|------|------|-------|------|-------|
| Revenue Sources | Fund | | | | | | | |
| Bond Sale Proceeds | 441100 - ARDSA CIP Bond | - | - | - | - | 2,000 | - | 2,000 |
| Total (| (in thousands) | - | - | - | - | 2,000 | - | 2,000 |

48th Ave/Cordova St Reconstruction Old Seward Hwy to International Airport Rd

Project ID PME06026 Department Project Management & Engineering

Project TypeReconstructionStart DateJune 2018LocationAssembly: Section 4, Seats F & G, 23-L:End DateOctober 2025

Taku, Community: Midtown

Description

This project will reconstruct and upgrade deteriorated collector routes in Midtown. Improvements are expected to include a new road base, pavement, curbs, storm drainage, street lighting, and the possible addition of sidewalks.

Comments

Design study is underway. The proposed 2020 bond funding is to complete design. Construction is anticipated to begin in 2023 depending on the availability of funding. This project is a high priority of the Midtown Community Council. 48th Avenue and Cordova Street are collector routes that have experienced substantial road base, curb, and pavement failure. Pedestrian and drainage facilities do not meet current standards.

Project funding is proposed with local road bonds. This project has not started. 2018 funding is intended for a design start.

| | | 2019 | 2020 | 2021 | 2022 | 2023 | 2024 | Total |
|--------------------|-------------------------------|------|-------|------|------|-------|------|-------|
| Revenue Sources | Fund | | | | | | | |
| Bond Sale Proceeds | 441100 - ARDSA CIP Bond | - | 1,500 | - | - | 8,000 | - | 9,500 |
| Total (| (in thousands) | - | 1,500 | - | - | 8,000 | - | 9,500 |

4th Ave and Reeve Blvd Area Drainage Improvements

Project ID PME2018009 Department Project Management & Engineering

Project Type Improvement Start Date July 2020

Assembly: Section 1, Seat B, 19-J: **End Date** October 2022 Mountainview, 20-J: Downtown

Anchorage, Community: Mountain View

Description

Location

Construct drainage improvements in the area around 4th Avenue and Reeve Boulevard.

Comments

The project has not started. Construction is anticipated in 2020 depending on the availability of bond funds.

| | | 2019 | 2020 | 2021 | 2022 | 2023 | 2024 | Total |
|--------------------|-------------------------------|------|------|------|------|------|------|-------|
| Revenue Sources | Fund | | | | | | | |
| Bond Sale Proceeds | 441100 - ARDSA CIP Bond | - | 400 | - | - | - | - | 400 |
| Total (| (in thousands) | - | 400 | - | - | - | - | 400 |

4th Ave Signals and Lighting Upgrade - A St to E St

Project ID MO2015002 Department Project Management & Engineering

Project TypeUpgradeStart DateDecember 2015LocationAssembly: Section 1, Seat B, 20-J:End DateDecember 2035

Downtown Anchorage, Community: Downtown, Community: Fairview

Description

The project will replace, repair, or rehabilitate the existing electrical and lighting infrastructure in the Downtown Business District including traffic signals. Design for this project is underway.

Comments

Inventory and condition assessment of existing downtown lighting and signal systems was completed. This segment of the 4th Avenue corridor is the highest priority. Some of the project area is in a Reinvest Focus Area (RFA) as identified in the Anchorage 2040 Land Use Plan. Funding is programmed annually as the need is too great to be programmed within a single six-year capital program.

A thorough analysis is needed of all downtown electrical including street lights, pedestrian lights, and traffic signals. The electrical infrastructure in the downtown area has exceeded its life expectancy. Safety concerns have been expressed due to a lack of lighting in the district. The signals and related wiring need to be upgraded.

| | | 2019 | 2020 | 2021 | 2022 | 2023 | 2024 | Total |
|--------------------|-------------------------------|-------|-------|------|------|------|------|-------|
| Revenue Sources | Fund | | | | | | | |
| Bond Sale Proceeds | 441100 - ARDSA CIP Bond | 3,000 | 2,000 | - | - | - | - | 5,000 |
| Total (| (in thousands) | 3,000 | 2,000 | - | - | - | - | 5,000 |

64th Ave and Meadow St Area Drainage Improvements

Project ID PME2018013 Department Project Management & Engineering

Project TypeReplacementStart DateJune 2018LocationAssembly: Section 4, Seats F & G, 25-End DateOctober 2022

M: Abbott, Community: Abbott Loop

Description

The scope is currently under development.

Comments

Design is underway. The storm drain pipe in these streets has collapsed in places from the top. The pipe needs to be replaced as slip lining is not an option.

| | | 2019 | 2020 | 2021 | 2022 | 2023 | 2024 | Total |
|--------------------|-------------------------------|------|-------|------|------|------|------|-------|
| Revenue Sources | Fund | | | | , | | 1 | |
| Bond Sale Proceeds | 441100 - ARDSA CIP Bond | - | 3,000 | - | - | - | - | 3,000 |
| Total (| (in thousands) | - | 3,000 | - | - | - | - | 3,000 |

64th Ave Upgrade - Brayton Dr to Quinhagak St

Project ID PW2012063 Department Project Management & Engineering

Project TypeRehabilitationStart DateOctober 2021LocationAssembly: Section 4, Seats F & G, 25-End DateOctober 2025

M: Abbott, Community: Abbott Loop

Description

This project will upgrade and reconstruct a local road serving Totem Charter School. Improvements are expected to include reconstruction where required because of road condition and construction of curb and sidewalk facilities where missing.

Comments

The project has not started. State grant funding is proposed.

This local road is deteriorating and segments of curb and sidewalk are not constructed. This project is a high priority for the Abbott Loop Community Council.

This project will upgrade and reconstruct a local road serving Polaris K-12 Alternative School. Improvements are expected to include reconstruction where required because of road condition and construction of curb and sidewalk facilities where missing.

This funding may be used for planning, design, obtaining right-of-way and easements, utility relocations, and any other amenities or activities associated with rehabilitating/reconstructing the roadway to current standards.

Ranked as the #3 priority for the Abbott Loop Community Council for 2019.

| | | 2019 | 2020 | 2021 | 2022 | 2023 | 2024 | Total |
|-----------------------------|--------------------------------|------|------|-------|------|------|------|-------|
| Revenue Sources | Fund | | | | | | | |
| SOA Grant Revenue-Direct | 441900 - ARDSA CIP Grant | - | - | 6,000 | - | - | - | 6,000 |
| Total | (in thousands) | - | - | 6,000 | - | _ | - | 6,000 |

68th Ave Reconstruction - Brayton Dr to Lake Otis Pkwy

Project ID PW2012040 Department Project Management & Engineering

Project TypeReconstructionStart DateOctober 2022LocationAssembly: Section 4, Seats F & G, 25-End DateOctober 2027

M: Abbott, Community: Abbott Loop

Description

This project will reconstruct this collector street to current standards. Improvements are expected to include a new road base, replacement of the storm drain system, installation of curb and gutters, sidewalk and/or trail, street lighting, and landscaping.

Comments

The project has not started. Project funding is proposed as a partnership of state grants and local road bonds.

The surface of the road is wearing thin and the storm drains under the road need to be replaced. Half of the roadway rated a condition F in the 2014 Governmental Accounting Standards Board (GASB) road survey.

The grant funding may be used for planning, design, utility work, obtaining rights of way and easements, and any activity associated with upgrading the roadway and its amenities.

Ranked as the #7 priority by the Abbott Loop Community Council for 2019.

| | | 2019 | 2020 | 2021 | 2022 | 2023 | 2024 | Total |
|-----------------------------|--------------------------------|------|------|------|-------|------|--------|--------|
| Revenue Sources | Fund | | | | | | | |
| SOA Grant Revenue-Direct | 441900 - ARDSA CIP Grant | - | - | - | 3,000 | - | 10,000 | 13,000 |
| Total | (in thousands) | - | - | - | 3,000 | - | 10,000 | 13,000 |

7th Ave Surface Rehabilitation - L St to A St (not including G St to E St)

Project ID PME77085 Department Project Management & Engineering

Project TypeRehabilitationStart DateOctober 2023LocationAssembly: Section 1, Seat B, 20-J:End DateOctober 2025

Downtown Anchorage

Description

This project will provide pavement rehabilitation on a collector route. Improvements are expected to include pavement overlay or replacement and Americans with Disabilities Act (ADA) upgrades.

Comments

This project has not started. Project funding is proposed through a partnership of state grants and local road bonds.

Pavement and curbs are deteriorating.

The grant funding may be used for planning, design, utility work, obtaining rights of way and easements, and any activity associated with rehabilitating the roadway and its amenities.

Ranked as the #4 priority for the Downtown Community Council for 2019.

| | | 2019 | 2020 | 2021 | 2022 | 2023 | 2024 | Total |
|-----------------------------|--------------------------------|------|------|------|------|-------|------|-------|
| Revenue Sources | Fund | | | , | | | | |
| SOA Grant Revenue-Direct | 441900 - ARDSA CIP Grant | - | - | - | - | 1,000 | - | 1,000 |
| Total | (in thousands) | - | - | - | - | 1,000 | - | 1,000 |

88th Ave Surface Rehab - Abbott Rd to Lake Otis Pkwy

Project ID PME2017004 Department Project Management & Engineering

Project TypeRehabilitationStart DateJune 2020LocationAssembly: Section 4, Seats F & G, 25-End DateOctober 2023

M: Abbott, Community: Abbott Loop

Description

The project will resurface 88th Avenue and make all pedestrian facilities Americans with Disabilities Act (ADA) compliant.

Comments

The project has not started. Bond funding is programmed for design and construction.

The project need was identified by Street Maintenance.

| | | 2019 | 2020 | 2021 | 2022 | 2023 | 2024 | Total |
|--------------------|-------------------------------|------|------|-------|------|------|------|-------|
| Revenue Sources | Fund | | | | | | | |
| Bond Sale Proceeds | 441100 - ARDSA CIP Bond | - | 500 | 1,000 | - | - | - | 1,500 |
| Total (| (in thousands) | - | 500 | 1,000 | - | - | - | 1,500 |

88th Ave Upgrade - Jewel Lake Park to Jewel Lake Rd

Project ID PW2014055 Department Project Management & Engineering

Project TypeUpgradeStart DateOctober 2022LocationAssembly: Section 3, Seats D & E, 22-K:End DateOctober 2026

Sand Lake, Community: Sand Lake

Description

Upgrade this collector street to current urban collector standards.

Comments

The project has not started. State grant funding is proposed.

This collector route serves Jewel Lake Park. The road is strip paved with no pedestrian facilities and inadequate lighting.

The grant funding may be used for planning, design, utility relocation, easement acquisition, construction, and any other activity associated with upgrading the roadway including improvements to the parking lot area of Jewel Lake Park.

| | | 2019 | 2020 | 2021 | 2022 | 2023 | 2024 | Total |
|-----------------------------|--------------------------------|------|------|------|-------|------|-------|-------|
| Revenue Sources | Fund | | | | | | | |
| SOA Grant Revenue-Direct | 441900 - ARDSA CIP Grant | - | - | - | 1,000 | - | 4,000 | 5,000 |
| Total | (in thousands) | - | - | - | 1,000 | - | 4,000 | 5,000 |

8th Ave at A St and C St Pedestrian Safety

Project ID PME09776 Department Project Management & Engineering

Project TypeImprovementStart DateOctober 2021LocationAssembly: Section 1, Seat B, 20-J:End DateOctober 2024

Downtown Anchorage, Community:

Downtown

Description

This project will construct pedestrian safety improvements at these intersections. The exact improvements will be determined in the design phase.

Comments

This project has not started. State grant funding is proposed since the improvements would primarily be in a state-owned right of way. This project is the number 16 out of 319 priority in the Anchorage Pedestrian Plan.

The grant funding may be used for planning, design, utility work, obtaining rights of way, and easements, construction, and any work associated with the improvements described above or associated amenities.

Ranked as the #7 priority for the Downtown Community Council for 2019.

| | | 2019 | 2020 | 2021 | 2022 | 2023 | 2024 | Total |
|-----------------------------|--------------------------------|------|------|------|------|------|------|-------|
| Revenue Sources | Fund | | | | | | | |
| SOA Grant Revenue-Direct | 441900 - ARDSA CIP Grant | - | - | 250 | - | - | - | 250 |
| Total | (in thousands) | - | - | 250 | - | - | - | 250 |

Academy Dr/Vanguard Dr Area Traffic Circulation Improvements - Brayton Dr to Abbott Rd

Project ID PME77111 Department Project Management & Engineering

Project Type Upgrade Start Date May 2009

Location Assembly: Section 4, Seats F & G, End Date October 2022

Assembly: Section 6, Seats J & K, 25-M: Abbott, 26-M: Huffman, Community:

Abbott Loop

Description

This project will upgrade Academy Drive/Vanguard Road to urban collector standards. The improvements will be coordinated with the state project that will construct a 92nd Avenue underpass at the Seward Highway. Improvements are expected to include new pavement and drainage, pedestrian facilities on both sides, street lighting to current standards, and landscaping. A traffic light or roundabout at the intersection with Abbott Road may be included with the project. The 2019 and 2020 bond amounts are for right-of-way acquisition and are necessary to keep the project on schedule ahead of the State of Alaska (SOA) Department of Transportation's planned underpass in the 92nd Avenue alignment.

Comments

The Academy Dr/Vanguard Dr project will handle increased traffic due to a SOA project to direct traffic away from the Dimond/Old Seward Highway intersection.

Final design is underway. Construction funding is programmed for 2021. This project is the top priority for the Abbott Loop Community Council. The Design Study Report has been completed. It was funded with earlier bond funds.

The creation of the overpass at 92nd Avenue/Academy Drive and the upgrade of 92nd Avenue from Old Seward Highway to the New Seward Highway by the State will enhance ease/west traffic circulation in the Dimond area. The connection with Abbott Road on the east side will complete this new east/west connection. The intersections of Academy Drive and Vanguard Drive and Abbott Road and Vanguard Drive will be tremendously impacted by the new underpass and connection between the Dimond Center commercial district and the residential area on the Anchorage Hillside.

Ranked as the #1 priority for the Abbott Loop Community Council for 2019.

| | | 2019 | 2020 | 2021 | 2022 | 2023 | 2024 | Total |
|--------------------|-------------------------------|-------|-------|-------|------|------|------|--------|
| Revenue Sources | Fund | | | | | | | |
| Bond Sale Proceeds | 441100 - ARDSA CIP Bond | 3,000 | 3,000 | 6,550 | - | - | - | 12,550 |
| Total (| (in thousands) | 3,000 | 3,000 | 6,550 | - | - | - | 12,550 |

ADA Improvements

Project ID PME55101 Department Project Management & Engineering

Project Type Improvement Start Date April 2007

Location Assembly: Areawide, HD 50: Anchorage End Date December 9999

Areawide, Community: ARDSA Councils

Description

This program will construct Americans with Disabilities Act (ADA) upgrades to pedestrian facilities throughout the Anchorage Roads & Drainage Service Area (ARDSA).

Comments

Funding is proposed annually. Not all existing pedestrian facilities along Anchorage roads have been constructed to ADA standards.

| | | 2019 | 2020 | 2021 | 2022 | 2023 | 2024 | Total |
|--------------------|-------------------------------|------|------|------|------|------|------|-------|
| Revenue Sources | Fund | | | | | | | |
| Bond Sale Proceeds | 441100 - ARDSA CIP Bond | 500 | 500 | 500 | 500 | 500 | 500 | 3,000 |
| Total (| (in thousands) | 500 | 500 | 500 | 500 | 500 | 500 | 3,000 |
| O & M Costs | | | | | | | | |
| Cntrtual Svcs Othr | | 2 | 2 | 2 | 2 | 2 | - | 10 |
| Total (| (in thousands) | 2 | 2 | 2 | 2 | 2 | - | 10 |

Airport Heights Elementary School Walkway Connector - Condos to 16th Ave

Project ID PW2014029 Department Project Management & Engineering

Project TypeImprovementStart DateOctober 2021LocationAssembly: Section 4, Seats F & G, 19-J:End DateOctober 2025

Mountainview, 20-J: Downtown

Anchorage, Community: Airport Heights

Description

Construct stairs that may be covered connecting the Town Square neighborhood off Debarr with Airport Heights Elementary School.

Comments

The project has not started. State grant funding is proposed. The project is a high priority for the Airport Heights Community Council. There is currently a dirt path up a steep slope that is frequently impassable in winter.

The grant funding may be used for planning, design, utility relocation, easement acquisition, construction, and any activity associated with the improvements described above.

| | | 2019 | 2020 | 2021 | 2022 | 2023 | 2024 | Total |
|-----------------------------|--------------------------------|------|------|------|------|------|------|-------|
| Revenue Sources | Fund | | | ' | | , | ' | |
| SOA Grant Revenue-Direct | 441900 - ARDSA CIP Grant | - | - | 100 | - | - | - | 100 |
| Total | (in thousands) | - | - | 100 | - | - | - | 100 |

Alaska Railroad Crossing Rehabs

Project ID PME55102 Department Project Management & Engineering

Project Type Rehabilitation Start Date May 2007

Location Assembly: Areawide, HD-SD: **End Date** October 9999

Community-wide, Community: ARDSA Councils

Description

This funding will reimburse the Alaska Railroad (ARR) Corporation for road and track rehabilitation work at railroad crossings on municipal routes. Reimbursement is a requirement of road crossing permits in ARR right-of-way. Reimbursement funding is proposed annually. The priority crossings identified by the ARR include North C Street and in the Dowling Road area; some sight triangle work may also be done.

Comments

Version 2019 Approved

Total (in thousands)

Municipal road crossings at several ARR locations are deteriorating and the Municipality is obligated by permit to pay for road crossing upgrades. The 2019 bond funding will be used to rehabilitate the crossing at North C Street at Whitney Road.

| Version 2019 Applo | weu | | | | | | | |
|--------------------|-------------------------------|------|------|------|------|------|------|-------|
| | | 2019 | 2020 | 2021 | 2022 | 2023 | 2024 | Total |
| Revenue Sources | Fund | , | , | | | , | | |
| Bond Sale Proceeds | 441100 - ARDSA CIP Bond | 500 | 500 | 500 | 500 | 500 | 500 | 3,000 |
| Total | (in thousands) | 500 | 500 | 500 | 500 | 500 | 500 | 3,000 |
| O & M Costs | | | | | | | | |
| Cntrtual Svcs Othr | | 20 | 20 | 20 | 20 | 20 | - | 100 |

20

20

20

20

100

20

Anchorage Safe Routes to Schools

Project ID PW2014083 Department Project Management & Engineering

Project TypeImprovementStart DateOctober 2013LocationAssembly: Areawide, HD 50: AnchorageEnd DateDecember 9999

Areawide, Community: Areawide

Description

This project will design and construct the walking routes to schools where safety is a concern as identified through the Safe Routes to Schools Plan.

Comments

Project is on hold waiting on available funding. Data collection has been done and we are now meeting with other agencies to coordinate.

The grants funds may be used for planning, design, utility relocation, right-of-way acquisition, construction, and any other activity associated with the identified safety improvements.

| | | 2019 | 2020 | 2021 | 2022 | 2023 | 2024 | Total |
|-----------------------------|--------------------------------|------|------|-------|-------|-------|-------|-------|
| Revenue Sources | Fund | | | , | | | | |
| SOA Grant Revenue-Direct | 441900 - ARDSA CIP Grant | - | - | 2,000 | 2,000 | 2,000 | 2,000 | 8,000 |
| Total | (in thousands) | - | - | 2,000 | 2,000 | 2,000 | 2,000 | 8,000 |

ARDSA Alley Paving

Project ID PME2014001 Department Project Management & Engineering

Project Type Improvement Start Date June 2017

Location Assembly: Areawide, Community: End Date December 9999

ARDSA Councils

Description

This program will systematically pave all remaining unpaved alleys in the Anchorage Roads & Drainage Service Area (ARDSA). This is an annual program to pave 10-12 alleys each summer in the ARDSA.

Comments

There are over 380 unpaved blocks in ARDSA. Unpaved alleys are a nuisance for residents and businesses. Dusty alleys negatively impact the air quality over the municipality.

Community councils offered the following rankings of this project for 2019:

Abbott Loop: #22 Bayshore/Klatt: #10 Downtown: #9 Fairview: #24 Government Hill: #6 Mountain View: #1

Old Seward/Oceanview: #12

Rogers Park: #16 South Addition: #11 Spenard: #12 Turnagain: #18 University Area: #16

| | | 2019 | 2020 | 2021 | 2022 | 2023 | 2024 | Total |
|--------------------|-------------------------------|------|-------|-------|-------|-------|-------|-------|
| Revenue Sources | Fund | | | | | | | |
| Bond Sale Proceeds | 441100 - ARDSA CIP Bond | 300 | 1,000 | 1,000 | 1,000 | 1,000 | 1,000 | 5,300 |
| Total (| (in thousands) | 300 | 1,000 | 1,000 | 1,000 | 1,000 | 1,000 | 5,300 |

ARDSA Street Light Improvements

Project ID PME2005001 Department **Project Management & Engineering**

Project Type Start Date June 2005 Improvement

End Date December 9999 Location Assembly: Section 1, Seat B, Assembly:

Section 2, Seats A & C, Assembly: Section 3, Seats D & E, Assembly: Section 4, Seats F & G, Assembly: Section 5, Seats H & I, Assembly: Section 6, Seats J & K, 16-H: College Gate, 17-I: University, 18-I: Spenard, 19 -J: Mountainview, 20-J: Downtown Anchorage, 21-K: West Anchorage, 22-K: Sand Lake, 23-L: Taku, 24-L: Oceanview, 25-M: Abbott, 26-M: Huffman, Community: ARDSA Councils,

15-H: Elmendorf

Description

The Street Light Improvement program systematically upgrades the municipally-owned lights to LED. In addition, new lights are added at locations identified by Street Maintenance and the public. This funding also assists in the effort to repair or replace existing infrastructure that is either a safety hazard or has degraded to the point of threatening functionality.

Comments

Many of the lights in the city have been converted to LEDs saving the municipality thousands of dollars annually. This annual funding allows Maintenance and Operations to update infrastructure as needed.

| | | 2019 | 2020 | 2021 | 2022 | 2023 | 2024 | Total |
|--------------------|-------------------------------|------|------|------|------|------|------|-------|
| Revenue Sources | Fund | | | , | | | | |
| Bond Sale Proceeds | 441100 - ARDSA CIP Bond | 250 | 500 | 500 | 500 | 500 | 500 | 2,750 |
| Total (| (in thousands) | 250 | 500 | 500 | 500 | 500 | 500 | 2,750 |

Arlberg Ave Upgrade - Garmisch Rd to Aspen Mountain Rd

Project ID PME77060 Department Project Management & Engineering

Project TypeImprovementStart DateNovember 2021LocationAssembly: Section 6, Seats J & K,End DateOctober 2025

Community: Girdwood Valley, 28-N:

South

Description

This project will upgrade a deteriorating collector street. Improvements are expected to include new pavement, curbs, pedestrian facilities, street lighting, and storm drains.

Comments

Funding is proposed as a state grant. This collector street is not constructed to collector street standards. This road serves the Girdwood residential area, the Alyeska ski area, and is the gateway to the Alyeska Prince Hotel. The existing road is too narrow with a deteriorating surface. Safety is a concern, especially in the wintertime, with a mix of traffic and pedestrians in icy conditions. This project is a high priority for the Girdwood Community Council.

The grant funding may be used for planning, design, utility work, obtaining rights of way and easements, construction, and any activity associated with upgrading the roadway and its amenities.

| | | 2019 | 2020 | 2021 | 2022 | 2023 | 2024 | Total |
|-----------------------------|--|------|------|-------|------|-------|------|-------|
| Revenue Sources | Fund | | | | | | | |
| SOA Grant Revenue-Direct | 406900 - Girdwood Valley SA CIP Grant | - | - | 1,000 | - | 2,000 | - | 3,000 |
| Total | (in thousands) | - | - | 1,000 | - | 2,000 | - | 3,000 |

Barnan Subd Area Drainage Improvements

Project ID PME2018014 Department Project Management & Engineering

Project TypeRehabilitationStart DateJune 2020LocationAssembly: Section 3, Seats D & E, 23-L:End DateOctober 2023

Taku, Community: Taku/Campbell

Description

The exact scope will be determined in the design phase. Bond funding is programmed for design.

Comments

Private contractor JTA performed and completed the storm drain sinkhole repair work in late 2017. The storm drain pipe slip lining work still needs to be performed as part of this project. The first step is to view the line with our closed circuit television (CCTV) term contract to determine if the line can be slip lined.

| | | 2019 | 2020 | 2021 | 2022 | 2023 | 2024 | Total |
|--------------------|-------------------------------|------|------|-------|------|------|------|-------|
| Revenue Sources | Fund | | | | | | | |
| Bond Sale Proceeds | 441100 - ARDSA CIP Bond | - | 500 | 1,500 | - | - | - | 2,000 |
| Total (| (in thousands) | - | 500 | 1,500 | - | - | - | 2,000 |

Birchtree/Elmore LRSA Road and Drainage

Project ID PME77046 Department Project Management & Engineering

Project Type Improvement Start Date September 2022

Location Assembly: Section 6, Seats J & K, End Date October 2026 Community: Rabbit Creek, 28-N: South

Description

This project will construct road and drainage improvements in the Birchtree/Elmore Limited Road Service Area (LRSA). Specific projects will be identified by the local road board. This grant will fund design, utility relocation, easement acquisition, and construction.

Comments

State grant funding is proposed. Local roads are primarily gravel and frequently have pot holes.

Flooding and glaciation are concerns as well as speeding through this residential area. Some of the roads have steep grades that negatively impact safety. Buffalo Street is used as a cut through for area traffic, especially for students and parents to access South High School and Goldenview Middle School. Emergency vehicle access and emergency egress are concerns for residents, particularly on the eastern segment of 142nd Avenue where no other exit exists.

The grant funding may be used for planning, design, utility work, obtaining rights of way and easements, and any work associated with upgrading the roadway and its amenities.

| | | 2019 | 2020 | 2021 | 2022 | 2023 | 2024 | Total |
|-----------------------------|--|------|------|------|------|------|------|-------|
| Revenue Sources | Fund | | | | | | | |
| SOA Grant Revenue-Direct | 401900 - Areawide General CIP Grant | - | - | - | 750 | - | - | 750 |
| Total | (in thousands) | - | - | - | 750 | - | - | 750 |

Boniface Pkwy Pedestrian Improvements - 22nd Ave to Debarr Rd

Project ID PW100986 Department Project Management & Engineering

Project TypeImprovementStart DateDecember 2010LocationAssembly: Section 5, Seats H & I, 16-H:End DateOctober 2026

College Gate, Community: Russian Jack

Park

Description

This project will construct safety walkways along Boniface Parkway between Debarr Road and 22nd Avenue related to vehicles, pedestrians, and bicyclists.

Comments

A 2010 state grant funded a design study report, which has been completed. State grant funding is proposed to complete design since Boniface is a state-owned route. Year of construction is dependent on the availability of funding. Pedestrian facilities are missing on the west side of Boniface Parkway between DeBarr Road and Northern Lights Boulevard. This project is identified in the Anchorage Pedestrian Plan.

The grant funding may be used for design, utility work, obtaining rights of way and easements, construction, and any work associated with the improvements described above or associated amenities.

| | | 2019 | 2020 | 2021 | 2022 | 2023 | 2024 | Total |
|-----------------------------|--|------|------|------|------|-------|------|-------|
| Revenue Sources | Fund | | | | | | | |
| SOA Grant Revenue-Direct | 409900 - Misc Capital Pass Thru Grant | - | - | 700 | - | 2,700 | - | 3,400 |
| Total | (in thousands) | - | - | 700 | - | 2,700 | _ | 3,400 |

Boundary Ave Surface Rehab - Oklahoma St to Muldoon Rd

Project ID PME2018007 Department Project Management & Engineering

Project TypeReconstructionStart DateJune 2021LocationAssembly: Section 2, Seats A & C,End DateOctober 2025

Community: Northeast, 15-H: Elmendorf

Description

Reconstruct Boundary Avenue. The scope will be determined in the design phase and is likely to address the pedestrian facilities, lighting, and drainage.

Comments

The project has not started. The surface of the roadway has deteriorated to the point that maintenance is no longer cost effective.

| | | 2019 | 2020 | 2021 | 2022 | 2023 | 2024 | Total |
|--------------------|-------------------------------|------|------|------|-------|------|------|-------|
| Revenue Sources | Fund | | | | | | | |
| Bond Sale Proceeds | 441100 - ARDSA CIP Bond | - | - | 500 | 1,500 | - | - | 2,000 |
| Total (| (in thousands) | - | - | 500 | 1,500 | - | - | 2,000 |

Brooks Rd/Chugiak Rd/Cross Rd Upgrade

Project ID PME2012002 Department Project Management & Engineering

Project Type Upgrade Start Date July 2021

Location Assembly: Section 2, Seats A & C, 14- End Date October 2025

G: Eagle River/Chugach State Park, Community: Eagle River

Community: Eagle Rive

Description

This project will upgrade these local roads to current standards. Improvements are expected to include a new road base, pavement, drainage, possibly pedestrian facilities, and street lighting.

Comments

The project has not started. State grant funding is proposed for design and construction.

This project is a priority for the Chugiak, Birchwood, Eagle River Rural Road Service Area (CBERRRSA) Board. These roads are not constructed to current design standards. They are currently strip paved with no shoulders and no pedestrian facilities and inadequate lighting and drainage. There are safety concerns at the intersection of Cross Drive and Artillery Road.

The grant funding may be used for utility work, obtaining rights of way and easements, and any work associated with upgrading the roadway and its amenities.

| | | 2019 | 2020 | 2021 | 2022 | 2023 | 2024 | Total |
|-----------------------------|-----------------------------------|------|------|-------|------|-------|------|-------|
| Revenue Sources | Fund | | | | | | | |
| SOA Grant Revenue-Direct | 419900 - CBERRRSA CIP Grant | - | - | 1,500 | - | 4,000 | - | 5,500 |
| Total | (in thousands) | - | - | 1,500 | - | 4,000 | - | 5,500 |

Campbell Woods Subd Area Road and Drainage Improvements

Project ID PME09962 Department Project Management & Engineering

Project TypeReconstructionStart DateOctober 2013LocationAssembly: Section 3, Seats D & E, 22-K:End DateOctober 2024

Sand Lake, Community: Sand Lake

Description

This project will construct drainage improvements in the Campbell Woods subdivision area. The storm drain in Edinburgh Drive is expected to be replaced, in addition, a new connection running south from Lennox Circle will also be constructed. Reconstructing most of the roads in the subdivision is also expected. The construction is anticipated to be completed in four phases and funding will be pursued accordingly.

Comments

2018 bonds funded Phase I construction. This phase will replace two of the outfalls into the Campbell Creek drainage. Previous bond funds have funded design efforts.

The existing storm drain in Edinburgh Drive is undersized. High ground water in the area has led to flooding in residential crawl spaces and cracking/frost heaving of the road surface. This project is the top priority for the Sand Lake Community Council and a high priority for the Street Maintenance Department and area residents.

The grant funding may be used for planning, design, utility work, obtaining rights of way and easements, construction, and any work associated with the improvements described above or associated amenities.

| | | 2019 | 2020 | 2021 | 2022 | 2023 | 2024 | Total |
|--------------------|-------------------------------|-------|-------|------|-------|------|------|--------|
| Revenue Sources | Fund | | | | | , | | |
| Bond Sale Proceeds | 441100 - ARDSA CIP Bond | 4,000 | 4,800 | - | 5,700 | - | - | 14,500 |
| Total (| (in thousands) | 4,000 | 4,800 | _ | 5,700 | - | _ | 14,500 |

Canyon Rd Improvements - Upper DeArmoun Rd to Chugach State Park

Project ID PME07059 Department Project Management & Engineering

Project TypeImprovementStart DateMay 2008LocationAssembly: Section 6, Seats J & K,End DateOctober 2026

Community: Glen Alps, 28-N: South

Description

This is the second phase of a larger project whose purpose is to improve public access to Chugach State Park. Phase 1 improvements on Canyon Road were completed in 2017. Significant public involvement is included in the design phase as the specifics on the project scopes are developed.

Comments

Design is underway, funded with a state grant. The existing grant also funded Phase I construction on Canyon Road.

The road has sight-distance concerns and gravel surfaces that are prone to pot holing and dust. Unresolved right-of-way issues also exist. The roads are heavily used by the public for access to Chugach State Park.

The grant funding may be used for planning, design, utility work, obtaining rights of way and easements, construction, and any activity associated with upgrading the roadway and its amenities.

| | | 2019 | 2020 | 2021 | 2022 | 2023 | 2024 | Total |
|-----------------------------|--|------|------|-------|-------|-------|------|--------|
| Revenue Sources | Fund | | | | | | | |
| SOA Grant Revenue-Direct | 409900 - Misc Capital Pass Thru Grant | - | - | 2,000 | 3,000 | 7,500 | - | 12,500 |
| Total | (in thousands) | - | - | 2,000 | 3,000 | 7,500 | - | 12,500 |

Caravelle Dr Surface Rehab - Raspberry Rd to Jewel Lake Rd

Project ID PME77061 Department Project Management & Engineering

Project TypeRehabilitationStart DateJune 2021

Location Assembly: Section 3, Seats D & E, 21-K: **End Date** October 2025

West Anchorage, 22-K: Sand Lake,

Community: Sand Lake

Description

Resurface the roadway, repair curb as needed, and bring pedestrian facilities into Americans with Disabilities Act (ADA) compliance.

Comments

This project has not started. Bond funding is proposed for design and construction. This collector street is currently a combination of strip paving and curb and gutter improvements.

| | | 2019 | 2020 | 2021 | 2022 | 2023 | 2024 | Total |
|--------------------|-------------------------------|------|------|------|------|-------|------|-------|
| Revenue Sources | Fund | | | | | | | |
| Bond Sale Proceeds | 441100 - ARDSA CIP Bond | - | - | 500 | - | 2,000 | - | 2,500 |
| Total (| (in thousands) | - | - | 500 | - | 2,000 | - | 2,500 |

October 9999

CBERRRSA Residential Pavement Rehabilitation

Project ID PW110980 Department Project Management & Engineering

Project TypeRehabilitationStart DateDecember 2012

Assembly: Section 2, Seats A & C, 12-F: **End Date** Chugiak/Gateway, 13-G: Fort

Richardson/North Eagle River, 14-G: Eagle River/Chugach State Park, Community: Birchwood, Community: CBERRRSA Road Board, Community: Chugiak, Community: Eklutna Valley,

Community: Eagle River

Description

Location

This project will fund pavement overlay, rehabilitation, and replacement projects throughout the Chugiak, Birchwood, Eagle River Rural Road Service Area (CBERRSA). Some funding may also be used for drainage work as needed for the preservation of the roadway. Project priorities will be established by the CBERRSA Board, Traffic, and Project Management & Engineering, with input from elected officials and the public. Projects to be funded are primarily local roads, but some trail rehab is also anticipated.

Comments

This is a continuing program that began in 2012 with many roads already done. State grant funding is proposed. Deteriorating pavement on CBERRRSA roads is increasing safety concerns and maintenance costs. Many of the local roads are showing their age and in many cases how poorly they were initially constructed. This program allows the Municipality to preserve the useful life of the road base and avoid much more expensive full reconstruction projects as well as improving the quality of life for residents.

The grant funding may be used for planning, design, utility work, obtaining rights of way and easements, construction, and any work associated with rehabilitating the streets in the CBERRRSA and their amenities.

| Version | 2019 4 | annroved |
|------------|----------|----------|
| V CI SIUII | 20 I 3 F | vooiovea |

| | | 2019 | 2020 | 2021 | 2022 | 2023 | 2024 | Total |
|-----------------------------|-----------------------------------|------|------|-------|-------|-------|-------|--------|
| Revenue Sources | Fund | | | | | | | _ |
| SOA Grant Revenue-Direct | 419900 - CBERRRSA CIP Grant | - | - | 3,000 | 3,000 | 3,000 | 3,000 | 12,000 |
| Tota | (in thousands) | - | - | 3,000 | 3,000 | 3,000 | 3,000 | 12,000 |

Chester Creek Cleanup

Project ID PW2014044 Department Project Management & Engineering

Project TypeRehabilitationStart DateOctober 2021LocationAssembly: Section 1, Seat B, Assembly:End DateOctober 2023

Section 3, Seats D & E, Assembly: Section 4, Seats F & G, Assembly: Section 5, Seats H & I, 16-H: College Gate, 17-I: University, 18-I: Spenard, 19-J: Mountainview, 20-J: Downtown Anchorage, Community: Airport Heights, Community: Fairview, Community: North Star, Community: Russian Jack Park, Community: Rogers Park, Community: South Addition, Community: University

Area

Description

Remove downed trees and other impediments while maintaining a healthy fish habitat.

Comments

The project has not started. State grant funding is proposed. The storm and precipitation events that have occurred the last few years in the Anchorage bowl have resulted in many downed trees and related flooding issues in the Chester Creek basin.

The grant funding may be used for planning, design, utility relocation, easement acquisition, construction, and any activity related to the improvements mentioned above.

| | | 2019 | 2020 | 2021 | 2022 | 2023 | 2024 | Total |
|-----------------------------|--|------|------|------|------|------|------|-------|
| Revenue Sources | Fund | | | | | | | |
| SOA Grant Revenue-Direct | 401900 - Areawide General CIP Grant | - | - | 500 | - | - | - | 500 |
| Total | (in thousands) | - | - | 500 | - | - | - | 500 |

Chester Creek Flooding - Lagoon to A St

Project ID PME09779 Department Project Management & Engineering

Project Type Improvement Start Date December 2014

Location Assembly: Section 1, Seat B, Assembly: **End Date** October 2022

Section 3, Seats D & E, 18-I: Spenard, 20-J: Downtown Anchorage,

Community: North Star, Community: South Addition, Community: Turnagain

Description

A box culvert will be installed under Arctic Boulevard to increase the channel capacity at this bottleneck.

Comments

Design is on schedule to be completed in 2019. The 2020 bond amount is for construction funding in 2020.

A concept level flood evaluation study is underway. Flooding has occurred impacting homes adjacent to the creek. This project is a priority for residents along the creek and Street Maintenance. Construction funding is programmed with 2022 bonds.

Ranked as the #7 priority of the South Addition Community Council for 2019. Ranked as the #16 priority of the Turnagain Community Council for 2019.

| | | 2019 | 2020 | 2021 | 2022 | 2023 | 2024 | Total |
|--------------------|-------------------------------|------|-------|------|------|------|------|-------|
| Revenue Sources | Fund | | | | | | | |
| Bond Sale Proceeds | 441100 - ARDSA CIP Bond | - | 2,100 | - | - | - | - | 2,100 |
| Total (| (in thousands) | - | 2,100 | - | - | - | - | 2,100 |

Chester Creek Flooding: Culvert Acquisition

Project ID PME2019002 Department Project Management & Engineering

Project TypeImprovementStart DateJanuary 2019LocationEnd DateDecember 2019

Description

Chester Creek flooding project - procuring a culvert for the project.

Amendment No. 19 - submitted by Assembly Members Croft and Quinn-Davidson

| | | 2019 | 2020 | 2021 | 2022 | 2023 | 2024 | Total |
|--------------------|-------------------------------|------|------|------|------|------|------|-------|
| Revenue Sources | Fund | | | | | | | |
| Bond Sale Proceeds | 441100 - ARDSA CIP Bond | 200 | - | - | - | - | - | 200 |
| Total (| (in thousands) | 200 | - | - | - | - | - | 200 |

Chester Creek Sports Complex

Project ID PW2012067 Department Project Management & Engineering

Project TypeImprovementStart DateJuly 2017LocationAssembly: Areawide, HD-SD:End DateOctober 2026

Assembly: Areawide, HD-SD: End Date Community-wide, Community: Areawide

Description

Project will expand the arena parking lot by removing and replacing the North Kosinski baseball fields with an expanded parking lot that includes paving, a walkway to the arena, lighting, and relocation of Mulcahy Baseball Stadium. Parking lot is undersized due to location of several high public use facilities in close proximity. Kosinski baseball fields see limited use due to the development of the South Anchorage Sports Complex.

Comments

65% design complete for the stadium and parking lot. Project on hold until additional funding is obtained.

Ranked as the #4 priority for the Fairview Community Council for Parks & Rec projects for 2019.

| | | 2019 | 2020 | 2021 | 2022 | 2023 | 2024 | Total |
|-----------------------------|--|------|------|--------|------|------|------|--------|
| Revenue Sources | Fund | | | | | | | |
| SOA Grant Revenue-Direct | 461900 - Anch Bowl Parks & Rec SA CIP Grant | - | - | 11,500 | - | - | - | 11,500 |
| Total | (in thousands) | - | - | 11,500 | - | - | - | 11,500 |

December 2027

Chugach State Park Access Improvements

End Date

Project ID PW2012037 Department **Project Management & Engineering**

Project Type Start Date October 2021 Improvement

Location Assembly: Section 5, Seats H & I, Assembly: Section 6, Seats J & K, 27-N:

Basher, Community: Basher, Community: Bear Valley, Community: Glen Alps, Community: Hillside East,

Community: Rabbit Creek, 28-N: South

Description

Design and construct access improvements as identified in the Chugach State Park Alternate Access study.

Comments

State grant funding is proposed to continue development of secured access points as defined in the Chugach Park Access Plan.

The population growth of Anchorage and the increased popularity of Chugach State Park have created safety concerns. The high volume of vehicles driving to and parking near existing park access points has overwhelmed the existing facilities. Users typically park in the roadway or on private property near the access points.

The grant funding may be used for planning, study, design, utility work, obtaining rights of way and easements, construction, and any activity associated with enhancing access to Chugach State Park per recommendations and priority as established in the Chugach Park Access Plan.

Ranked as the #1 priority for the Rabbit Creek Community Council for 2019.

| | | 2019 | 2020 | 2021 | 2022 | 2023 | 2024 | Total |
|-----------------------------|--|------|------|------|------|------|------|-------|
| Revenue Sources | Fund | | | , | | | , | |
| SOA Grant Revenue-Direct | 401900 - Areawide General CIP Grant | - | - | 500 | 500 | 500 | 500 | 2,000 |
| Total | (in thousands) | - | - | 500 | 500 | 500 | 500 | 2,000 |

Chugach Way Upgrade - Spenard Rd to Arctic Blvd

Project ID PME2018012 Department Project Management & Engineering

Project TypeUpgradeStart DateJune 2023LocationAssembly: Section 3, Seats D & E, 18-I:End DateOctober 2027

Spenard, Community: Spenard

Description

Upgrade to urban collector standards. Improvements are expected to include a new road base, curb and gutters, pedestrian facilities, bike lanes, lighting, and traffic calming appropriate to the road usage.

Comments

The project has not started. Bond funding is programmed for design and construction.

The Chugach Way neighborhood is an identified reinvestment area. It is a high-density residential area that connects to commercial corridors.

Ranked as the #2 priority for the Spenard Community Council for 2019.

| | | 2019 | 2020 | 2021 | 2022 | 2023 | 2024 | Total |
|--------------------|-------------------------------|------|------|------|------|------|-------|-------|
| Revenue Sources | Fund | | | | | | | |
| Bond Sale Proceeds | 441100 - ARDSA CIP Bond | - | - | - | - | 750 | 1,500 | 2,250 |
| Total (| (in thousands) | - | - | - | - | 750 | 1,500 | 2,250 |

Chugiak - Eagle River Areawide Aquifer Study

Project ID PME09781 Department Project Management & Engineering

Project TypeNewStart DateOctober 2021LocationAssembly: Section 2, Seats A & C, 12-F:End DateOctober 2025

Chugiak/Gateway, 13-G: Fort Richardson/North Eagle River, 14-G: Eagle River/Chugach State Park, Community: Birchwood, Community: Chugiak, Community: Eagle River, Community: Eagle River Valley, Community: South Fork (E.R.)

Description

This project will study the aquifer in the Chugiak-Eagle River area and make drainage plan recommendations.

Comments

This project has not started. State grant funding is proposed. Development in this region has produced a need for an areawide plan to handle future drainage needs. This project is a high priority for the area Community Councils.

Ranked as the #4 priority of the Birchwood Community Council for 2019. Ranked as the #1 priority of the Chugiak Community Council for 2019.

| | | 2019 | 2020 | 2021 | 2022 | 2023 | 2024 | Total |
|-----------------------------|-----------------------------------|------|------|------|------|------|------|-------|
| Revenue Sources | Fund | | | | | | | |
| SOA Grant Revenue-Direct | 419900 - CBERRRSA CIP Grant | - | - | 500 | - | - | - | 500 |
| Total | (in thousands) | - | - | 500 | - | - | - | 500 |

October 2025

Chugiak - Eagle River Areawide Drainage Plan

End Date

Project ID PME09963 Department Project Management & Engineering

Project Type New Start Date December 2021

Assembly: Section 2, Seats A & C, 12-F: Chugiak/Gateway, 13-G: Fort Richardson/North Eagle River, 14-G: Eagle River/Chugach State Park, Community: Birchwood, Community: Chugiak, Community: Eagle River,

Community: Eagle River Valley, Community: South Fork (E.R.)

Description

Location

This project will develop a drainage plan for the Chugiak-Eagle River area.

Comments

This project has not started. State grant funding is proposed. Development in this region has produced a need for an areawide plan to handle future drainage needs. This project is a high priority for the area Community Councils.

Ranked as the #3 priority for the Birchwood Community Council for 2019. Ranked as the #7 priority for the Chugiak Community Council for 2019.

| | | 2019 | 2020 | 2021 | 2022 | 2023 | 2024 | Total |
|-----------------------------|-----------------------------------|------|------|------|------|------|------|-------|
| Revenue Sources | Fund | | | | | | | |
| SOA Grant Revenue-Direct | 419900 - CBERRRSA CIP Grant | - | - | 500 | - | - | - | 500 |
| Total (in thousands) | | - | - | 500 | - | - | - | 500 |

Citation Rd Upgrade - Eagle River Lp Rd to Eagle River Ln

Project ID PME08020 Department Project Management & Engineering

Project TypeUpgradeStart DateNovember 2021LocationAssembly: Section 2, Seats A & C, 14-End DateOctober 2026

G: Eagle River/Chugach State Park, Community: Eagle River Valley

Description

This project will upgrade this local road to urban standards including a new road base, curbs, pavement, drainage, street lighting, and pedestrian facilities.

Comments

This project has not started. State grant funding is proposed. This project is a priority for the Chugiak, Birchwood, Eagle River Rural Road Service Area (CBERRRSA) Board. This local road has never been constructed to urban standards.

The grant funding may be used for planning, design, utility work, obtaining rights of way and easements, construction, and any work associated with upgrading the roadway and its amenities.

| | | 2019 | 2020 | 2021 | 2022 | 2023 | 2024 | Total |
|-----------------------------|-----------------------------------|------|------|-------|------|-------|------|-------|
| Revenue Sources | Fund | | | | | | | |
| SOA Grant Revenue-Direct | 419900 - CBERRRSA CIP Grant | - | - | 2,000 | - | 6,000 | - | 8,000 |
| Total | (in thousands) | - | - | 2,000 | - | 6,000 | - | 8,000 |

Columbine St Area Drainage Improvements

Project ID PW2014010 Department Project Management & Engineering

Project TypeReplacementStart DateOctober 2022LocationAssembly: Section 4, Seats F & G, 19-J:End DateOctober 2026

Mountainview, Community: Airport

Heights

Description

Replace the existing storm drain pipe in the Columbine Street area. Resurface pavement and restore curbs as needed.

Comments

The project has not started. Project funding is programmed as a combination of state grants and local road bonds. The storm drain in Columbine Street was identified as failing during the Alexander Avenue project. This project will assess the condition of the pipe north of Alexander Avenue and replace or slip line.

The grant may be used for planning, design, utility relocation, easement acquisition, construction, and any other activity associated with the drainage improvements in the Columbine Street area.

| | | 2019 | 2020 | 2021 | 2022 | 2023 | 2024 | Total |
|--------------------|-------------------------------|------|------|------|-------|------|-------|-------|
| Revenue Sources | Fund | | | | | | | |
| Bond Sale Proceeds | 441100 - ARDSA CIP Bond | - | - | - | 1,000 | - | 5,000 | 6,000 |
| Total (| (in thousands) | - | - | - | 1,000 | - | 5,000 | 6,000 |

Commercial Dr Surface Rehab - 3rd Ave to Mountain View Dr

Project ID PW2012042 Department Project Management & Engineering

Project TypeRehabilitationStart DateOctober 2019LocationAssembly: Section 1, Seat B, 19-J:End DateOctober 2022

Mountainview, Community: Mountain

View

Description

This project will rehabilitate the surface of the roadway, repair any worn or damaged curbs, and bring pedestrian facilities into Americans with Disabilities Act (ADA) compliance.

Comments

This project has not started. Bond funding is proposed for design, utility work, obtaining rights of way and easements, construction, and any activity associated with rehabilitating the roadway and its amenities.

The condition of the road surface is deteriorating as evidenced by rutting and pot holing.

Ranked as the #7 priority of the Mountain View Community Council for 2019.

| | | 2019 | 2020 | 2021 | 2022 | 2023 | 2024 | Total |
|--------------------|-------------------------------|------|-------|------|------|------|------|-------|
| Revenue Sources | Fund | | | | | | | |
| Bond Sale Proceeds | 441100 - ARDSA CIP Bond | 500 | 3,000 | - | - | - | - | 3,500 |
| Total (| (in thousands) | 500 | 3,000 | - | - | - | - | 3,500 |

Cordova St ADA Improvements - 3rd Ave to 16th Ave

Project ID PW2013012 Department Project Management & Engineering

Project TypeImprovementStart DateOctober 2021LocationAssembly: Section 1, Seat B, 20-J:End DateOctober 2026

Downtown Anchorage, Community: Downtown, Community: Fairview

Description

Construct safety improvements in the Cordova Street corridor that will bring the pedestrian facilities into compliance with the Americans with Disabilities Act (ADA).

Comments

The project has not started. State grant funding is proposed.

The project is a high priority for the Fairview Community Council. Many of the pedestrian facilities along Cordova do not meet ADA standards.

The grant funding may be used for planning, design, utility relocation, easement acquisition, construction, and any other activity associated with the ADA improvements.

| | | 2019 | 2020 | 2021 | 2022 | 2023 | 2024 | Total |
|-----------------------------|--------------------------------|------|------|-------|------|------|------|-------|
| Revenue Sources | Fund | | | | | | | |
| SOA Grant Revenue-Direct | 441900 - ARDSA CIP Grant | - | - | 1,000 | - | - | - | 1,000 |
| Total | (in thousands) | - | - | 1,000 | - | - | - | 1,000 |

Cordova St Lighting Improvements - 3rd Ave to 16th Ave

Project ID PW2013021 Department Project Management & Engineering

Project TypeImprovementStart DateOctober 2023LocationAssembly: Section 1, Seat B, 20-J:End DateOctober 2027

Downtown Anchorage, Community:

Downtown

Description

Install lighting improvements that will enhance safety for both vehicular and non-motorized users of the corridor.

Comments

The project has not started. State grant funding is proposed. This project was a recommendation of the earlier study of the Cordova Street corridor.

The grant funding may be used for planning, design, utility relocations, easement acquisition, construction, and any other activity associated with lighting improvements in the Cordova Street corridor.

| | | 2019 | 2020 | 2021 | 2022 | 2023 | 2024 | Total |
|-----------------------------|--------------------------------|------|------|------|------|-------|------|-------|
| Revenue Sources | Fund | | | | | | | |
| SOA Grant Revenue-Direct | 441900 - ARDSA CIP Grant | - | - | - | - | 1,000 | - | 1,000 |
| Total | (in thousands) | - | - | - | - | 1,000 | - | 1,000 |

Cordova St Trail Connections to Ship Creek and Chester Creek

Project ID PW2013020 Department Project Management & Engineering

Project TypeExtensionStart DateOctober 2022LocationAssembly: Section 1, Seat B, 20-J:End DateOctober 2026

Downtown Anchorage, Community:

Downtown

Description

This project will construct a pedestrian/bicycle connection between Cordova Street and the Ship Creek Trail. In addition, a crossing on 16th Avenue will be installed and signage placed to direct users to the Chester Creek Trail.

Comments

This project has not started. State grant funding is proposed. Cordova Street is a heavily used pedestrian and bicycle corridor without a good connection to either Ship Creek Trail or Chester Creek Trail.

The grant funding may be used for planning, design, utility relocations, easement acquisition, construction, and any other activity associated with establishing the connections between Cordova Street and the existing trail systems.

Ranked as the #8 priority for the Fairview Community Council for 2019.

| | | 2019 | 2020 | 2021 | 2022 | 2023 | 2024 | Total |
|-----------------------------|--------------------------------|------|------|------|------|------|-------|-------|
| Revenue Sources | Fund | | | | | | | |
| SOA Grant Revenue-Direct | 441900 - ARDSA CIP Grant | - | - | - | 500 | - | 1,000 | 1,500 |
| Total | (in thousands) | - | - | _ | 500 | _ | 1,000 | 1,500 |

Country Woods Subdivision Area Road Reconstruction

Project ID PW2013005 Department Project Management & Engineering

Project TypeReconstructionStart DateJune 2021LocationAssembly: Section 3, Seats D & E, 22-K:End DateOctober 2026

Sand Lake, Community: Sand Lake

Description

This project will reconstruct the local roads in the Country Woods Subdivision area. The improvements are expected to include a new road base, storm drain installation and/or replacement, pedestrian facilities if warranted, street lights, and landscaping.

Comments

The project has not started. The 2021 request is intended for design. Future requests will fund utility relocations, easement acquisition, and construction.

The funding may be used for planning, design, utility relocation, right of way acquisition, construction, and any other amenities associated with the improvements to the roadways.

| | | 2019 | 2020 | 2021 | 2022 | 2023 | 2024 | Total |
|--------------------|-------------------------------|------|------|------|-------|-------|-------|--------|
| Revenue Sources | Fund | | | | | | | |
| Bond Sale Proceeds | 441100 - ARDSA CIP Bond | - | - | 750 | 2,250 | 6,000 | 6,000 | 15,000 |
| Total (| (in thousands) | - | - | 750 | 2,250 | 6,000 | 6,000 | 15,000 |

Dale St Pedestrian Improvements - 40th Ave to Tudor Rd

Project ID PW2014034 Department Project Management & Engineering

Project TypeImprovementStart DateOctober 2021LocationAssembly: Section 4, Seats F & G, 17-I:End DateOctober 2025

University, Community: University Area

Description

Construct pedestrian facilities on Dale Street from 40th Avenue to Tudor Road.

Comments

The project has not started. State grant funding is proposed. This local street connects a large high density residential area with a commercial district, hospitals, and universities. Safety dictates the need for a pedestrian facility that is separated by space or a curb from the traffic lanes.

The grant funding may be used for planning, design, utility relocation, easement acquisition, construction, and any activity associated with the improvements described above.

Ranked as the #5 priority for the University Area Community Council for 2019.

| | | 2019 | 2020 | 2021 | 2022 | 2023 | 2024 | Total |
|-----------------------------|--------------------------------|------|------|------|------|------|------|-------|
| Revenue Sources | Fund | , | | | | 1 | ' | |
| SOA Grant Revenue-Direct | 441900 - ARDSA CIP Grant | - | - | 900 | - | - | - | 900 |
| Total | (in thousands) | - | - | 900 | - | - | - | 900 |

Dowling and Sunchase Bus Turnout/Stop

Project ID PW2012060 Department Project Management & Engineering

Project TypeNewStart DateOctober 2018LocationAssembly: Section 4, Seats F & G,End DateOctober 2021

Community: Campbell Park, 15-H:

Elmendorf

Description

This project will construct a bus stop, including a place for a school bus to turn around, that is off Dowling Road.

Comments

Project is in the design study phase. Construction funding is programmed in 2020 with bonds. The bus stop for the schoolchildren that live in the vicinity of Sunchase Circle is along the four-lane East Dowling Road.

| | | 2019 | 2020 | 2021 | 2022 | 2023 | 2024 | Total |
|--------------------|-------------------------------|------|------|------|------|------|------|-------|
| Revenue Sources | Fund | | | | | | | |
| Bond Sale Proceeds | 441100 - ARDSA CIP Bond | - | 200 | - | - | - | - | 200 |
| Total (| (in thousands) | - | 200 | - | - | - | - | 200 |

Downtown Lighting and Signals Upgrades

Project ID PW2014084 Department Project Management & Engineering

Project Type Upgrade Start Date July 2015

Location Assembly: Section 1, Seat B, 20-J: End Date October 2035

Downtown Anchorage, Community: Downtown

Description

Identify the electrical needs in the district and develop a plan for a systematic overhaul of the lighting and signals. Design and construct the recommended upgrades.

Comments

Design study is complete. Priorities have been identified. The proposed funding is a placeholder for major renovations or replacements that will be needed for construction in the coming years. More precise scopes will be developed and more accurate costs identified as design and public involvement progresses. A thorough analysis is needed of all downtown electrical including street lights, pedestrian lights, and traffic signals. Some of the project area is in an Reinvest Focus Area (RFA) as identified in the Anchorage 2040 Land Use Plan. This project is a priority for Traffic Engineering, Street Maintenance, and Project Management & Engineering.

Ranked as the #1 priority for the Downtown Community Council for 2019.

| | | 2019 | 2020 | 2021 | 2022 | 2023 | 2024 | Total |
|--------------------|-------------------------------|------|------|-------|-------|-------|-------|-------|
| Revenue Sources | Fund | | | | | | ' | |
| Bond Sale Proceeds | 441100 - ARDSA CIP Bond | - | - | 2,000 | 2,000 | 2,000 | 2,000 | 8,000 |
| Total (| (in thousands) | - | - | 2,000 | 2,000 | 2,000 | 2,000 | 8,000 |

Duben Ave Upgrade - Muldoon Rd to Bolin St

Project ID PME77091 Department Project Management & Engineering

Project Type Start Date September 2012 Upgrade Location Assembly: Section 2, Seats A & C, **End Date** October 2025

Assembly: Section 5, Seats H & I,

Community: Northeast, 15-H: Elmendorf

Description

This project will upgrade a major local road to urban standards. Improvements are expected to include a new road base, curbs, pavement, storm drainage, pedestrian facilities, and landscaping.

Comments

Construction funding is programmed with local road bonds. Design was funded with a prior state grant and is underway. Right of way acquisition has also begun. This is a strip paved road with inadequate drainage, pedestrian, and lighting facilities. This project is a priority for the Northeast Community Council.

| | | 2019 | 2020 | 2021 | 2022 | 2023 | 2024 | Total |
|--------------------|-------------------------------|------|-------|------|-------|------|------|-------|
| Revenue Sources | Fund | | | | | | | |
| Bond Sale Proceeds | 441100 - ARDSA CIP Bond | - | 1,000 | - | 8,200 | - | - | 9,200 |
| Total (| (in thousands) | - | 1,000 | - | 8,200 | - | - | 9,200 |

E 20th Ave Pedestrian Improvements - Tikishla Park to Bragraw St

Project ID PW2014027 Department Project Management & Engineering

Project TypeImprovementStart DateOctober 2014LocationAssembly: Section 4, Seats F & G, 19-J:End DateOctober 2022

Mountainview, Community: Airport

Heights

Description

Construct a pedestrian facility on East 20th Avenue. The project scope also include sidewalks and/or trails are also planned for Norene Street north to 16th Avenue and Nichols Street south to East Northern Lights Boulevard. Lighting improvements are also under consideration.

Comments

Design was funded with a 2014 state grant and is underway. Construction funding is proposed with local road bonds. The project is a priority for the Airport Heights Community Council and in the Anchorage Pedestrian Plan. The project area is in a future priority Reinvest Focus Area (RFA) as identified in the Anchorage 2040 Land Use Plan.

| | | 2019 | 2020 | 2021 | 2022 | 2023 | 2024 | Total |
|--------------------|-------------------------------|------|-------|------|------|------|------|-------|
| Revenue Sources | Fund | | | | | | ' | |
| Bond Sale Proceeds | 441100 - ARDSA CIP Bond | - | 3,250 | - | - | - | - | 3,250 |
| Total (| (in thousands) | - | 3,250 | - | - | - | - | 3,250 |

E 68th Ave/Greenwood Dr Area Drainage Improvements

Project ID PME2017008 Department Project Management & Engineering

Project TypeImprovementStart DateJune 2019LocationAssembly: Section 4, Seats F & G, 23-L:End DateOctober 2021

Taku, Community: Taku/Campbell

Description

The project will construct drainage improvements along Greenwood Drive going south from the intersection of 68th Avenue. The project is a continuation of work completed in 2016. Improvements may include installing new storm drain pipe and culverts and reshaping the road surface before resurfacing it.

Comments

This is Phase II of improvements along Greenwood Drive. Construction is anticipated in 2019 with local road bonds. The project area is in a future priority Reinvest Focus Area (RFA) as identified in the Anchorage 2040 Land Use Plan.

| | | 2019 | 2020 | 2021 | 2022 | 2023 | 2024 | Total |
|--------------------|-------------------------------|------|------|------|------|------|------|-------|
| Revenue Sources | Fund | | | | | | | |
| Bond Sale Proceeds | 441100 - ARDSA CIP Bond | 300 | - | - | - | - | - | 300 |
| Total (| (in thousands) | 300 | - | - | - | - | - | 300 |

Eagle River Ln Upgrade - Eagle River Rd to Ptarmigan Blvd

Project ID PME08074 Department Project Management & Engineering

Project TypeUpgradeStart DateOctober 2021LocationAssembly: Section 2, Seats A & C, 14-End DateOctober 2026

G: Eagle River/Chugach State Park, Community: Eagle River Valley

Description

This project will construct a two-lane facility that meets collector street design standards. Improvements are expected two include two driving lanes, pedestrian facilities, drainage, street lighting, and landscaping.

Comments

The project has not started. State grant funding is proposed.

This road has never been constructed to collector street standards. It serves Ravenwood Elementary School and a rapidly developing residential area. The existing street lacks pedestrian facilities and adequate street lighting. The slope of the road especially at the Ptarmigan Blvd pedestrian crossing is also a concern.

The grant funding may be used for planning, design, utility work, obtaining rights of way and easements, construction, and any work associated with upgrading the roadway and its amenities.

| | | 2019 | 2020 | 2021 | 2022 | 2023 | 2024 | Total |
|-----------------------------|-----------------------------------|------|------|-------|------|-------|------|-------|
| Revenue Sources | Fund | | | ' | | | | |
| SOA Grant Revenue-Direct | 419900 - CBERRRSA CIP Grant | - | - | 1,000 | - | 3,400 | - | 4,400 |
| Total | (in thousands) | - | - | 1,000 | - | 3,400 | - | 4,400 |

Eagle River Traffic Mitigation Phase I - Business Blvd to Eagle River Rd

Project ID PW2011001 Department Project Management & Engineering

Project Type Improvement Start Date September 2011

Location Assembly: Section 2, Seats A & C, 26- End Date October 2026

Assembly: Section 2, Seats A & C, 26- End Date October 2026 M: Huffman, 14-G: Eagle River/Chugach

State Park, Community: Eagle River

Description

This request will complete construction funding for Phase I improvements that will provide better access for Business Boulevard Eagle River Road and Artillery Road through the downtown Eagle River business district. Improvements to the intersection will be undertaken first and then the connection of Business Boulevard will be constructed.

Comments

This project will study specific ways to provide better access to Business Boulevard from Eagle River Road and then construct the selected alternative. The exact scope will be determined during the design process, which will include public involvement. Significant right of way acquisition is anticipated.

This project was recommended in the Eagle River Central Business District (CBD) study (2011) to enhance traffic circulation in the Eagle River CBD area. The growth of the Eagle River area has strained the existing road network beyond its functioning capacity. New connections were identified in the Eagle River CBD study to promote enhanced traffic circulation. This is the first alternative to receive funding and has strong support from the Eagle River Chamber of Commerce. The primary purpose of this new connection is relieve pressure from the overly crowded Old Glenn Highway.

The grant funding may be used for study and design work, including public involvement, utility work, obtaining rights of way and easements, and any work associated with the improvements described above or associated amenities.

| | | 2019 | 2020 | 2021 | 2022 | 2023 | 2024 | Total |
|-----------------------------|-----------------------------------|------|------|-------|------|--------|------|--------|
| Revenue Sources | Fund | | | | | | | |
| SOA Grant Revenue-Direct | 419900 - CBERRRSA CIP Grant | - | - | 1,000 | - | 25,000 | - | 26,000 |
| Total | (in thousands) | - | - | 1,000 | - | 25,000 | _ | 26,000 |

Eagle River/Chugiak Road and Drainage Rehab

Project ID PME77064 Department Project Management & Engineering

Project Type Upgrade Start Date April 2008

Location Assembly: Section 2, Seats A & C, 26- End Date December 9999

M: Huffman, 12-F: Chugiak/Gateway, 13-G: Fort Richardson/North Eagle River, 14-G: Eagle River/Chugach State Park, Community: Birchwood, Community: Chugiak, Community: Eklutna Valley, Community: Eagle River, Community: Eagle River Valley, Community: South

Fork (E.R.)

Description

This project will resurface, reconstruct, and upgrade local roads and construct drainage improvements within the Chugiak Birchwood Eagle River Rural Road Service Area (CBERRRSA). Specific projects will be identified by the local road board in coordination with local assembly representatives. State grant funds will be combined with a \$600,000 annual mill levy contribution from CBERRRSA.

Comments

Annual funding is proposed as a partnership of local CBERRRSA capital mill levy and state grants. The CBERRRSA Board manages funding collected through property taxes for road and drainage improvements in their area. The local road board evaluates and prioritizes projects for funding. This project is a high priority for the Birchwood and Chugiak Community Councils. Road and drainage needs exist throughout the service area.

The grant funding may be used for planning, design, utility work, obtaining rights of way and easements, and any work associated with resurfacing or upgrading the CBERRRSA roadways and their amenities.

Ranked as the #2 priority of the Birchwood Community Council for 2019. Ranked as the #8 priority of the Chugiak Community Council for 2019.

| | | 2019 | 2020 | 2021 | 2022 | 2023 | 2024 | Total |
|-----------------------------|--|------|------|-------|-------|-------|-------|-------|
| Revenue Sources | Fund | | | | | | | |
| Restricted Contributions | 419800 - CBERRRSA CIP Contributions | 600 | 600 | 600 | 600 | 600 | 600 | 3,600 |
| SOA Grant Revenue-Direct | 419900 - CBERRRSA CIP Grant | - | - | 1,400 | 1,400 | 1,400 | 1,400 | 5,600 |
| Total | (in thousands) | 600 | 600 | 2,000 | 2,000 | 2,000 | 2,000 | 9,200 |

Eagle St Surface Rehab - 3rd Ave to 6th Ave

Project ID PW2014017 Department Project Management & Engineering

Project TypeRehabilitationStart DateOctober 2023LocationAssembly: Section 1, Seat B, 20-J:End DateOctober 2028

Downtown Anchorage, Community:

Downtown

Description

Resurface the roadway, repair/replace curbs as needed, and bring pedestrian facilities into Americans with Disabilities Act (ADA) compliance.

Comments

The project has not started. This busy downtown street rated a Condition C in the 2014 Governmental Accounting Standards Board road survey. The project is a priority for the Downtown Community Council. Project funding is proposed through a combination of state grants and local road bonds.

The grant funding may be used for planning, design, utility relocation, easement acquisition, construction.

Ranked as the #6 priority for the Downtown Community Council for 2019.

| | | 2019 | 2020 | 2021 | 2022 | 2023 | 2024 | Total |
|-----------------------------|--------------------------------|------|------|------|------|-------|------|-------|
| Revenue Sources | Fund | | | | | | | |
| SOA Grant Revenue-Direct | 441900 - ARDSA CIP Grant | - | - | - | - | 1,000 | - | 1,000 |
| Total | (in thousands) | - | - | - | - | 1,000 | - | 1,000 |

East Northern Lights Blvd Pedestrian Overpass ADA Improvements at Rogers Park Elementary

Project ID PW2011006 Department Project Management & Engineering

Project TypeImprovementStart DateOctober 2020LocationAssembly: Section 4, Seats F & G, 17-I:End DateOctober 2024

University, 18-I: Spenard, Community:

Rogers Park

Description

Replace the existing overpass with an Americans with Disabilities Act (ADA) compliant structure.

Comments

A study determined that the existing structure needs to be replaced.

The grant funding may be used for planning, design, utility work, obtaining rights of way and easements, construction, and any activity associated with constructing the improvements from the study.

Ranked as the #5 priority of the Rogers Park Community Council for 2019.

| | | 2019 | 2020 | 2021 | 2022 | 2023 | 2024 | Total |
|-----------------------------|--------------------------------|------|------|------|------|------|-------|-------|
| Revenue Sources | Fund | | | | | | | |
| SOA Grant Revenue-Direct | 441900 - ARDSA CIP Grant | - | - | - | - | - | 5,100 | 5,100 |
| Total | (in thousands) | - | - | - | - | - | 5,100 | 5,100 |

Elmrich Subdivision Area Drainage

Project ID PW2014047 Department Project Management & Engineering

Project Type Start Date October 2021 Improvement Location Assembly: Section 2, Seats A & C, **End Date** October 2024

Assembly: Section 5, Seats H & I,

Community: Northeast, 15-H: Elmendorf

Description

Construct drainage improvements in the Elmrich subdivision area.

Comments

The project has not started. State grant funding is proposed. Glaciation and flooding impact safety in this subdivision. This project is a priority for the Northeast Community Council.

The grant funding may be used for planning, design, utility relocation, easement acquisition, construction, and any activity related to the improvements mentioned above.

| | | 2019 | 2020 | 2021 | 2022 | 2023 | 2024 | Total |
|-----------------------------|--------------------------------|------|------|------|------|------|------|-------|
| Revenue Sources | Fund | | | | | | | |
| SOA Grant Revenue-Direct | 441900 - ARDSA CIP Grant | - | - | 100 | - | - | - | 100 |
| Total | (in thousands) | - | - | 100 | - | - | - | 100 |

Fairview Area Alley Paving

Project ID PW2014019 Department Project Management & Engineering

Project TypeImprovementStart DateOctober 2020LocationAssembly: Section 1, Seat B, 20-J:End DateOctober 2024

Downtown Anchorage, Community:

Fairview

Description

Identify unpaved alleys in Fairview and then pave.

Comments

The project has not started. State grant funding is proposed. The project is a priority for the Fairview Community Council.

Ranked as the #12 priority for the Fairview Community Council for 2019.

| | | 2019 | 2020 | 2021 | 2022 | 2023 | 2024 | Total |
|-----------------------------|--------------------------------|------|------|-------|------|------|------|-------|
| Revenue Sources | Fund | | | | | | | |
| SOA Grant Revenue-Direct | 441900 - ARDSA CIP Grant | - | - | 2,000 | - | - | - | 2,000 |
| Total | (in thousands) | - | - | 2,000 | - | - | - | 2,000 |

Fairview Area Lighting Upgrades

Project ID PW2014035 Department Project Management & Engineering

Project TypeImprovementStart DateOctober 2021LocationAssembly: Section 1, Seat B, 20-J:End DateOctober 2025

Downtown Anchorage, Community:

Fairview

Description

Identify key locations by working with the community and the Anchorage Police Department (APD). Install LED lighting.

Comments

The project has not started. State grant funding is proposed.

The lack of ideal lighting has led to excess criminal activity in some parts of Fairview. A recent study by APD revealed reduced crime incident in an area lighted by LED versus the high pressure sodium style street lights.

The grant funding may be used for planning, design, utility relocation, easement acquisition, construction, and any activity associated with the improvements described above.

Ranked as the #21 priority for the Fairview Community Council for 2019.

| | | 2019 | 2020 | 2021 | 2022 | 2023 | 2024 | Total |
|-----------------------------|--------------------------------|------|------|-------|------|------|------|-------|
| Revenue Sources | Fund | | | | | | | |
| SOA Grant Revenue-Direct | 441900 - ARDSA CIP Grant | - | - | 1,000 | - | - | - | 1,000 |
| Total | (in thousands) | - | - | 1,000 | - | - | - | 1,000 |

Fireweed Ln at Arctic Blvd Pedestrian Safety

Project ID PME09774 Department Project Management & Engineering

Project TypeImprovementStart DateDecember 2021LocationAssembly: Section 3, Seats D & E, 18-I:End DateOctober 2026

Spenard, Community: North Star,

Community: Spenard

Description

This project will construct pedestrian safety improvements to this intersection.

Comments

The project has not started. State grant funding is proposed.

This project is ranked number 11 out of 319 in the Anchorage Pedestrian Plan. This project is a high priority for the North Star Community Council. This is a high volume pedestrian area located between a residential area and the midtown commercial district.

The grant funding may be used for planning, design, utility work, obtaining rights of way and easements, construction, and any work associated with the improvements described above or associated amenities.

| | | 2019 | 2020 | 2021 | 2022 | 2023 | 2024 | Total |
|-----------------------------|--------------------------------|------|------|------|------|------|------|-------|
| Revenue Sources | Fund | , | | | , | | | |
| SOA Grant Revenue-Direct | 441900 - ARDSA CIP Grant | - | - | 200 | - | 500 | - | 700 |
| Total | (in thousands) | - | - | 200 | - | 500 | - | 700 |

Fish Creek Improvements Phase V - Cook Inlet to Lake Otis Pkwy

Project ID PME2000001 Department Project Management & Engineering

Project TypeImprovementStart DateJune 2017LocationAssembly: Section 4, Seats F & G, 17-I:End DateOctober 2022

University, Community: Campbell Park,

Community: Tudor Area

Description

This project will construct water quality and drainage capacity improvements on Fish Creek. The possible scope for Phase V improvements may include slip lining the pipe the creek flows through under the Seward Highway.

Comments

Several phases have previously been funded and constructed. Development has affected the natural flow of the creek and creek capacity is inadequate for current flow. The goal of the improvements will be to maintain the municipal water quality Best Management Practices (BMP) program. This project is the top priority for the Tudor Area Community Council.

Ranked as the #7 priority of the Spenard Community Council for 2019. Ranked as the #11 priority of the Turnagain Community Council for 2019.

| | | 2019 | 2020 | 2021 | 2022 | 2023 | 2024 | Total |
|--------------------|-------------------------------|------|------|------|------|------|------|-------|
| Revenue Sources | Fund | | | | | | | |
| Bond Sale Proceeds | 441100 - ARDSA CIP Bond | - | 500 | - | - | - | - | 500 |
| Total (| (in thousands) | - | 500 | - | - | - | - | 500 |

Flooding, Glaciation, and Drainage Annual Program

Project ID PME55107 Department Project Management & Engineering

Project Type Improvement Start Date May 2005

Location Assembly: Areawide, HD 50: Anchorage End Date December 9999

Areawide, Community: Areawide

Description

This project will design and construct drainage projects throughout Anchorage Roads & Draining Service Area (ARDSA). The goal of improvements is to improve safety, water quality, and reduce operation and maintenance costs and flooding. Improvements typically include curb installation and repair, catch basin and storm drain installation and repair, ditching, culverts, and rehabilitation or upgrades to water quality facilities such as sedimentation basins. Some of the areas that may receive funding through this program include but are not limited to:

Fish Creek Chester Creek Columbine St Old Seward Hwy/International Airport Rd Spinnaker Silver Spruce Dr

Comments

Design and construction funding is proposed annually. Funding may also be used to match Department of Environmental Conservation (DEC) grants. Many small drainage problems, typically related to flooding and glaciation, have been identified throughout the municipality by maintenance staff, community councils, and the public. Water quality at storm drain outfalls is also a concern. This funding focuses on fixing the most severe problems.

| Version 2019 Appro | oved | | | | | | | |
|--------------------|-------------------------------|-------|-------|-------|-------|-------|-------|--------|
| | | 2019 | 2020 | 2021 | 2022 | 2023 | 2024 | Total |
| Revenue Sources | Fund | | | | | | | |
| Bond Sale Proceeds | 441100 - ARDSA CIP Bond | 1,400 | 2,000 | 2,000 | 2,000 | 2,000 | 2,000 | 11,400 |
| Total | (in thousands) | 1,400 | 2,000 | 2,000 | 2,000 | 2,000 | 2,000 | 11,400 |
| O & M Costs | | | | | | | | |
| Cntrtual Svcs Othr | | 15 | 15 | 15 | 15 | 15 | - | 75 |
| Total | (in thousands) | 15 | 15 | 15 | 15 | 15 | - | 75 |

Four Seasons Mobile Home Park Area Storm Drain Improvements

Project ID PW2015005 Department Project Management & Engineering

Project TypeReplacementStart DateJune 2018LocationAssembly: Section 5, Seats H & I, 16-H:End DateOctober 2022

College Gate, Community: Northeast

Description

Replace or slip line the storm drain from East 4th Avenue on Newell Street to Boniface Parkway.

Comments

An engineering analysis and design has been done. Construction funding is programmed for construction. According to an investigation by Street Maintenance, the bottom of this 48" pipe is rotting out and the top is pulling down in many spots. The pipe is a major conveyor of drainage from the northeast corner of Muldoon.

| | | 2019 | 2020 | 2021 | 2022 | 2023 | 2024 | Total |
|--------------------|-------------------------------|------|-------|------|------|------|------|-------|
| Revenue Sources | Fund | | | | | | | |
| Bond Sale Proceeds | 441100 - ARDSA CIP Bond | 400 | 1,600 | - | - | - | - | 2,000 |
| Total (| (in thousands) | 400 | 1,600 | - | - | - | - | 2,000 |

Geneva Woods South Subd Area Drainage Improvements

Project ID PME2018015 Department Project Management & Engineering

Project TypeRehabilitationStart DateJune 2020LocationAssembly: Section 4, Seats F & G, 18-I:End DateOctober 2023

Spenard, Community: Tudor Area

Description

Slip line or replace the existing pipe.

Comments

A sinkhole was repaired in March 2018 indicating the need for a remedy. The pipe will be viewed via closed circuit television (CCTV) to determine if it can be slip lined. Otherwise, it will need to be replaced. The project is a high priority for Street Maintenance.

| | | 2019 | 2020 | 2021 | 2022 | 2023 | 2024 | Total |
|--------------------|-------------------------------|------|------|-------|------|------|------|-------|
| Revenue Sources | Fund | | | | | | | |
| Bond Sale Proceeds | 441100 - ARDSA CIP Bond | - | 400 | 1,600 | - | - | - | 2,000 |
| Total (| (in thousands) | - | 400 | 1,600 | - | - | - | 2,000 |

Gilmore and Prosperity Estates Subd Area Road Resurfacing

Project ID PW2014079 Department Project Management & Engineering

Project TypeRehabilitationStart DateOctober 2014LocationAssembly: Section 5, Seats H & I, 16-H:End DateOctober 2024

College Gate, Community: Northeast

Description

Resurface the roadways with digouts where needed to reestablish a solid road base. Replace curb as needed. Remove vegetation and resurface trail from More Lane to Prosperity Drive.

Comments

Design study was funded with a 2014 state grant. State grant funding is proposed for construction.

The roads in these subdivisions to the west of Beaver Place are experiencing frost heaves, cracking, pot holes, and curb jacking. The trail from More Lane to Prosperity Drive has been overgrown with vegetation.

| | | 2019 | 2020 | 2021 | 2022 | 2023 | 2024 | Total |
|-----------------------------|--------------------------------|------|------|-------|------|------|------|-------|
| Revenue Sources | Fund | | | | | | | |
| SOA Grant Revenue-Direct | 441900 - ARDSA CIP Grant | - | - | 2,000 | - | - | - | 2,000 |
| Total | (in thousands) | - | - | 2,000 | - | - | - | 2,000 |

Girdwood Airport Access Road Reconstruction

Project ID PME07060 Department Project Management & Engineering

Project TypeReconstructionStart DateOctober 2021LocationAssembly: Section 6, Seats J & K,End DateOctober 2026

Community: Girdwood Valley, 28-N:

South

Description

This project will reconstruct the access road to the Girdwood Airport. Road and drainage work is expected on Mount Hood Drive, Davos Road, and Donner Drive. Improvements are expected to include road base reconstruction, drainage, and paving.

Comments

This project has not started, but it is a high transportation priority for Girdwood. State grant funding is proposed.

This is the only access road to the Girdwood Airport. Flooding, glaciation, and poor road conditions make access difficult at times.

The grant funding may be used for planning, design, utility work, obtaining rights of way and easements, construction, and any work associated with upgrading the roadway and its amenities.

| | | 2019 | 2020 | 2021 | 2022 | 2023 | 2024 | Total |
|-----------------------------|--|------|------|-------|------|-------|------|-------|
| Revenue Sources | Fund | | | | | | | |
| SOA Grant Revenue-Direct | 406900 - Girdwood Valley SA CIP Grant | - | - | 1,200 | - | 2,400 | - | 3,600 |
| Total | (in thousands) | - | - | 1,200 | - | 2,400 | - | 3,600 |

Girdwood Comprehensive Road and Drainage Study

Project ID PW2013032 Department Project Management & Engineering

Project TypeRehabilitationStart DateOctober 2021LocationAssembly: Section 6, Seats J & K,End DateOctober 2024

Community: Girdwood Valley

Description

This study will complete a draft 2006 drainage study that was not finished, and it will also identify road issues for the Girdwood Service area. The main purpose of this study is to create a comprehensive and prioritized plan for future road and drainage improvements. The study would give the community an estimated cost with each improvement.

Comments

Drainage in Girdwood's four-season, rainforest micro-climate has never been fully addressed in the planning and development of the community. The result has been chronic issues that are unsafe for users, problematic for fire and rescue equipment, and detrimental to the development of housing and businesses. Case-by-case mitigation of drainage issues is expensive and inefficient.

Road and drainage improvements will benefit to all who use Girdwood roads, including pedestrians, bicyclists, private vehicle and motor coaches, improving year round to access city, state and federal recreational lands, businesses and homes. Road and drainage infrastructure in Girdwood's rainforest micro-climate is fundamental in the success of all elements of business, recreation, and public safety. The project is the top-ranked transportation priority for the Girdwood Valley Board of Supervisors.

State grant funding may be used for study, planning, design, utility relocation, easement acquisition, construction, and any other activity related to road and drainage improvements in Girdwood.

| | | 2019 | 2020 | 2021 | 2022 | 2023 | 2024 | Total |
|-----------------------------|--|------|------|------|------|------|------|-------|
| Revenue Sources | Fund | | | | | | | |
| SOA Grant Revenue-Direct | 406900 - Girdwood Valley SA CIP Grant | - | - | 280 | - | - | - | 280 |
| Total | (in thousands) | - | - | 280 | - | - | - | 280 |

Girdwood RSA Road and Drainage System Rehabilitation

Project ID PME77066 Department **Project Management & Engineering**

Project Type Rehabilitation **Start Date** December 2021 Location Assembly: Section 6, Seats J & K, **End Date** October 2026

Community: Girdwood Valley, Community: Turnagain Arm, 28-N: South

Description

This program rehabilitates road and drainage facilities within the Girdwood Road Service Area (RSA). Specific projects will be identified by the local road service board.

Comments

Design and construction funding is proposed for 2020. This project is a transportation priority for the Girdwood Community Council. Local road and drainage problems have been identified by the Girdwood Road Board.

The grant funding may be used for utility work, obtaining rights of way and easements, and any work associated with rehabilitating road and drainage facilities or their amenities.

| | | 2019 | 2020 | 2021 | 2022 | 2023 | 2024 | Total |
|-----------------------------|--|------|------|-------|------|------|------|-------|
| Revenue Sources | Fund | | | | | | , | |
| SOA Grant Revenue-Direct | 406900 - Girdwood Valley SA CIP Grant | - | - | 2,500 | - | - | - | 2,500 |
| Total | (in thousands) | - | - | 2,500 | - | - | - | 2,500 |

Golden View Dr Safety Upgrades - Rabbit Creek Rd to Romania Dr

Project ID PME77077 Department Project Management & Engineering

Project TypeUpgradeStart DateDecember 2010LocationAssembly: Section 6, Seats J & K,End DateOctober 2026

Community: Rabbit Creek, 28-N: South

Description

This project will upgrade a collector street to current standards. Improvements are expected to include a new road base, new pavement, pedestrian facilities, turn lanes, and street lighting. Substantial improvements to the Rabbit Creek Road intersection are also anticipated. Design with public involvement is underway. Construction is scheduled to occur in three phases and is dependent on available funding.

Comments

Funding is proposed with state grants. Initial design efforts have been funded with a 2010 state grant. Year of construction start is dependent on availability of funding. This project is the top transportation priority for the Rabbit Creek Community Council, the Rabbit Creek Limited Road Service Area (LRSA), and property owners.

This existing collector roadway is a strip-paved roadway with inadequate pedestrian facilities, drainage, and lighting. Additionally, traffic volumes at the Rabbit Creek Road intersection are increasing to the point that capacity and safety concerns are being raised. Intersection improvements are the primary concern of area residents and the community council. This road provides access to Goldenview Middle School.

The grant funding may be used for planning, design, utility work, obtaining rights of way and easements, construction, and any work associated with upgrading the roadway and its amenities.

Ranked as the #3 priority of the Rabbit Creek Community Council for 2019.

| | | 2019 | 2020 | 2021 | 2022 | 2023 | 2024 | Total |
|-----------------------------|--------------------------------|------|------|--------|------|--------|------|--------|
| Revenue Sources | Fund | | | | | | | |
| SOA Grant Revenue-Direct | 441900 - ARDSA CIP Grant | - | - | 16,000 | - | 11,000 | - | 27,000 |
| Total | (in thousands) | - | - | 16,000 | - | 11,000 | - | 27,000 |

House District 27 Residential Pavement Rehabilitation

Project ID PW2010003 Department Project Management & Engineering

Project TypeRehabilitationStart DateOctober 2021

Location Assembly: Section 5, Seats H & I, 27-N: End Date December 9999

Basher, Community: Basher, Community: Northeast, Community:

Scenic Foothills

Description

Senate District N is comprised of both House District 27 and 28, but have no connecting roads, therefore are submitted as separate projects. This project will fund pavement overlay, rehabilitation, and replacement projects throughout House District 27 within the Municipality of Anchorage. Some funding may also be used for drainage work as needed for the preservation of the roadway. Project priorities will be established by the Street Maintenance, Traffic Section, and Project Management & Engineering, with input from elected officials and the public. Projects to be funded are primarily local roads, but some trail rehab is also anticipated.

Comments

State grant funding is proposed annually. Deteriorating pavement on Anchorage roads is increasing safety concerns and maintenance costs. Many of the local roads in Anchorage are showing their age and in many cases how poorly they were initially constructed. This program allows the Municipality to preserve the useful life of the road base and avoid much more expensive full reconstruction projects as well as improving the quality of life for residents. The grant funding may be used for planning, design, utility work, obtaining rights of way and easements, construction, and any work associated with rehabilitating the streets in the House District and their amenities.

| | | 2019 | 2020 | 2021 | 2022 | 2023 | 2024 | Total |
|-----------------------------|--------------------------------|------|------|-------|-------|-------|-------|-------|
| Revenue Sources | Fund | | | | | | ' | |
| SOA Grant Revenue-Direct | 441900 - ARDSA CIP Grant | - | - | 1,500 | 1,500 | 1,500 | 1,500 | 6,000 |
| Total | (in thousands) | - | - | 1,500 | 1,500 | 1,500 | 1,500 | 6,000 |

House District 28 Residential Pavement Rehabilitation

Project ID PW2011007 Department Project Management & Engineering

Project TypeRehabilitationStart DateOctober 2021LocationAssembly: Section 6, Seats J & K,End DateOctober 9999

Community: Bear Valley, Community: Glen Alps, Community: Hillside East, Community: Huffman/O'Malley, Community: Mid-Hillside, Community:

Rabbit Creek

Description

Senate District N is comprised of both House District 27 and 28, but have no connecting roads, therefore are submitted as separate projects. This project will fund pavement overlay, rehabilitation, and replacement projects throughout House District 28 within the Municipality of Anchorage. Some funding may also be used for drainage work as needed for the preservation of the roadway. Project priorities will be established by the Street Maintenance, Traffic Section, and Project Management & Engineering, with input from elected officials and the public. Projects to be funded are primarily local roads, but some trail rehab is also anticipated.

Comments

State grant funding is proposed annually. Deteriorating pavement on Anchorage roads is increasing safety concerns and maintenance costs. Many of the local roads in Anchorage are showing their age and in many cases how poorly they were initially constructed. This program allows the Municipality to preserve the useful life of the road base and avoid much more expensive full reconstruction projects as well as improving the quality of life for residents.

The grant funding may be used for planning, design, utility work, obtaining rights of way and easements, construction, and any work associated with rehabilitating the streets in the House District and their amenities.

| | | 2019 | 2020 | 2021 | 2022 | 2023 | 2024 | Total |
|-----------------------------|--|------|------|-------|-------|-------|-------|-------|
| Revenue Sources | Fund | | | | | | | |
| SOA Grant Revenue-Direct | 409900 - Misc Capital Pass Thru Grant | - | - | 1,500 | 1,500 | 1,500 | 1,500 | 6,000 |
| Total | (in thousands) | - | - | 1,500 | 1,500 | 1,500 | 1,500 | 6,000 |

Image Dr/Reflection Dr Area Road Reconstruction

Project ID PW2013007 Department Project Management & Engineering

Project TypeReconstructionStart DateOctober 2014LocationAssembly: Section 5, Seats H & I, 16-H:End DateOctober 2021

College Gate, Community: University

Area

Description

Reconstruct the roads in the Image Drive and Reflection Drive area including storm drain replacement and street light upgrades.

Comments

Design was funded with a combination of state grants and local road bonds. While doing the adjacent Riviera Terrace storm drain project, the Municipality discovered that the storm drain pipes under Image and Reflection Drives were at or near the point of failure. In addition, the creek running through the subdivision is higher than some of the storm drain system that should be flowing into it. The resulting reverse flow creates flooding in the road base and for nearby property owners. The purpose of the 2019 bond funding is for phase 1 construction. Construction funding is proposed in 2020 for phase 2.

Ranked as the #10 priority of the University Area Community Council for 2019.

| | | 2019 | 2020 | 2021 | 2022 | 2023 | 2024 | Total |
|--------------------|-------------------------------|-------|-------|------|------|------|------|-------|
| Revenue Sources | Fund | | | | | | | |
| Bond Sale Proceeds | 441100 - ARDSA CIP Bond | 2,000 | 7,500 | - | - | - | - | 9,500 |
| Total (| in thousands) | 2,000 | 7,500 | - | - | - | - | 9,500 |

Intersection Resurfacing

Project ID PME2015006 Department Project Management & Engineering

Project Type Rehabilitation Start Date June 2015

Location Assembly: Areawide, HD-SD: **End Date** December 9999

Community-wide, Community: ARDSA

Councils

Description

This annual program resurfaces 4-8 high priority intersections each summer.

Comments

This project is a priority for Street Maintenance. Construction is expected each summer once street sweeping has been completed. The pavement at intersections wears more quickly than the between block roadway.

| | | 2019 | 2020 | 2021 | 2022 | 2023 | 2024 | Total |
|--------------------|-------------------------------|------|------|------|------|------|------|-------|
| Revenue Sources | Fund | | | | | | | |
| Bond Sale Proceeds | 441100 - ARDSA CIP Bond | 100 | 150 | 150 | 150 | 150 | 150 | 850 |
| Total (| (in thousands) | 100 | 150 | 150 | 150 | 150 | 150 | 850 |

October 2022

Juneau St/Karluk St Area Storm Drain Improvements - 16th Ave to 20th Ave

Project ID PW2015006 Department Project Management & Engineering

Project Type Replacement Start Date July 2018

Assembly: Section 1, Seat B, 20-J: End Date Downtown Anchorage, Community:

Fairview

Description

Location

Replace or slip line the storm drain pipes in the Juneau and Karluk Street area.

Comments

Design was bond funded and is underway. Construction funding is anticipated in 2020 depending on the availability of funding.

This need was identified by Street Maintenance. There have been several pipe failures in this area. The project is a high priority for the Street Maintenance Department.

| | | 2019 | 2020 | 2021 | 2022 | 2023 | 2024 | Total |
|--------------------|-------------------------------|------|-------|------|------|------|------|-------|
| Revenue Sources | Fund | | | | | | | |
| Bond Sale Proceeds | 441100 - ARDSA CIP Bond | - | 1,300 | - | - | - | - | 1,300 |
| Total (| (in thousands) | - | 1,300 | - | - | - | - | 1,300 |

Klatt Rd Surface Rehab Phase II - Puma St to Spyglass Cir

Project ID PME2014003 Department Project Management & Engineering

Project Type Rehabilitation Start Date June 2021

Location Assembly: Section 6, Seats J & K, 24-L: **End Date** October 2023 Oceanview, Community: Bayshore/Klatt

Description

Resurface the roadway and construct the missing trail link.

Comments

Phase I of the Klatt Road Surface Rehab was done in 2016 from Timberlane to Puma. Bond funding is proposed for design and construction of Phase II.

| | | 2019 | 2020 | 2021 | 2022 | 2023 | 2024 | Total |
|--------------------|-------------------------------|------|------|------|-------|------|------|-------|
| Revenue Sources | Fund | | | , | , | | | |
| Bond Sale Proceeds | 441100 - ARDSA CIP Bond | - | - | 200 | 1,800 | - | - | 2,000 |
| Total (| (in thousands) | - | - | 200 | 1,800 | - | - | 2,000 |

Kwik Log Subdivision Area Surface Rehab

Project ID PME2017005 Department Project Management & Engineering

Project TypeRehabilitationStart DateJune 2019LocationAssembly: Section 4, Seats F & G, 23-L:End DateOctober 2021

Taku, Community: Taku/Campbell

Description

The project will rehabilitate the roadways in the area of Kwik Log Subdivision in the Taku area. It is anticipated the road will be reshaped and drainage flows re-established.

Comments

The project has not started. Bond funding is proposed for construction in 2019. The strip paved roads in this area are crumbling at the edges, experiencing frost heaves and cracking throughout. The constant pothole filling makes this project a high priority for Street Maintenance.

| | | 2019 | 2020 | 2021 | 2022 | 2023 | 2024 | Total |
|--------------------|-------------------------------|------|------|------|------|------|------|-------|
| Revenue Sources | Fund | | | | | | | |
| Bond Sale Proceeds | 441100 - ARDSA CIP Bond | 150 | - | - | - | - | - | 150 |
| Total (| (in thousands) | 150 | - | - | - | - | - | 150 |

Lake Otis Pkwy Pedestrian Overpass ADA Improvements at Lake Otis Elementary

Project ID PW2011005 Department Project Management & Engineering

Project TypeImprovementStart DateOctober 2012LocationAssembly: Section 4, Seats F & G, 17-I:End DateOctober 2026

University, Community: Tudor Area,

Community: University Area

Description

Replace the existing overpass with an Americans with Disabilities Act (ADA) compliant structure.

Comments

A study has recommended the existing structure be entirely replaced. State grant funding is proposed.

The grant funding may be used for planning, design, utility work, obtaining rights of way and easements, construction, and any activity associated with constructing the improvements recommended by the study.

Ranked as the #9 priority of the Rogers Park Community Council for 2019.

| | | 2019 | 2020 | 2021 | 2022 | 2023 | 2024 | Total |
|-----------------------------|--------------------------------|------|------|------|-------|------|------|-------|
| Revenue Sources | Fund | | | | | | | |
| SOA Grant Revenue-Direct | 441900 - ARDSA CIP Grant | - | - | - | 4,900 | - | - | 4,900 |
| Total | (in thousands) | - | - | - | 4,900 | - | - | 4,900 |

Lake Otis Pkwy Surface Rehab - Abbott Rd to Huffman Rd

Project ID MO2016009 Department Project Management & Engineering

Project Type Rehabilitation **Start Date** June 2020 Location **End Date** October 2024 Assembly: Section 6, Seats J & K, 26-M:

Huffman, Community: Abbott Loop, Community: Huffman/O'Malley

Description

Resurface the roadway, repair curb as needed, and bring pedestrian facilities into Americans with Disabilities Act (ADA) compliance.

Comments

The project has not started. Bond funding is proposed for design and construction.

The road surface is experiencing rutting and frequent pot holing. These issues impact safety and increase maintenance expense. The project need was identified by Street Maintenance.

| | | 2019 | 2020 | 2021 | 2022 | 2023 | 2024 | Total |
|--------------------|-------------------------------|------|-------|-------|-------|------|------|-------|
| Revenue Sources | Fund | | | | | | | |
| Bond Sale Proceeds | 441100 - ARDSA CIP Bond | - | 1,000 | 4,000 | 4,000 | - | - | 9,000 |
| Total (| (in thousands) | - | 1,000 | 4,000 | 4,000 | - | _ | 9,000 |

Lakehurst Dr Area Drainage Improvements Phase IV

Project ID PME2015007 Department Project Management & Engineering

Project TypeImprovementStart DateJune 2016LocationAssembly: Section 3, Seats D & E, 22-K:End DateOctober 2022

Sand Lake, Community: Sand Lake

Description

Install a sub drain system in the Lakehurst Subdivision area.

Comments

This project is a high priority for Street Maintenance. The first phase was constructed in 2016 and 2017. Construction of the second and third phases began in 2018 and is anticipated to be completed in 2019. High ground water contributes to flooding and glaciation each winter. Every significant precipitation event brings localized flooding to this neighborhood. Existing ditches and culverts are not adequate to handle the demand. Property owners have experienced flooding issues in their basements.

| | | 2019 | 2020 | 2021 | 2022 | 2023 | 2024 | Total |
|--------------------|-------------------------------|------|------|------|------|------|------|-------|
| Revenue Sources | Fund | | | | | | | |
| Bond Sale Proceeds | 441100 - ARDSA CIP Bond | - | 200 | - | - | - | - | 200 |
| Total | (in thousands) | _ | 200 | - | - | - | - | 200 |
| O & M Costs | | | | | | | | |
| Cntrtual Svcs Othr | | 2 | 2 | 2 | 2 | 2 | - | 10 |
| Total | (in thousands) | 2 | 2 | 2 | 2 | 2 | - | 10 |

Lakeridge Subd Area Drainage Improvements

Project ID PME2018016 Department Project Management & Engineering

Project TypeRehabilitationStart DateJune 2020LocationAssembly: Section 3, Seats D & E, 22-K:End DateOctober 2023

Sand Lake, Community: Sand Lake

Description

Clear out the material in the pipe and then slip line it.

Comments

A sink hole was repaired indicating the need for a remedy. The pipe will be cleaned as it is filled with material and closed circuit television (CCTV) will be used to determine if it can be slip lined. Otherwise, it will need to be replaced. The project is a high priority for Street Maintenance.

| | | 2019 | 2020 | 2021 | 2022 | 2023 | 2024 | Total |
|--------------------|-------------------------------|------|------|-------|------|------|------|-------|
| Revenue Sources | Fund | | | | | | | |
| Bond Sale Proceeds | 441100 - ARDSA CIP Bond | - | 400 | 1,600 | - | - | - | 2,000 |
| Total (| (in thousands) | - | 400 | 1,600 | - | - | - | 2,000 |

Laviento Dr Extension/Reconstruction - King St to 87th Ave

Project ID PW2012028 Department Project Management & Engineering

Project TypeExtensionStart DateOctober 2021LocationAssembly: Section 6, Seats J & K, 23-L:End DateDecember 2026

Taku, Community: Taku/Campbell

Description

This project will reconstruct the existing portion of Laviento Drive and extend it south to 87th Avenue. Laviento will be constructed to current local street standards. These standards typically include a 33' street section with two 11' travel lanes, 3.5' shoulders, sidewalks on both sides, street lighting, and a storm drain system adequate to handle the drainage.

Comments

This project has not started. State grant funding is proposed.

Laviento intersects King Street between Dimond Boulevard and the entrance to Costco and Toys-R-Us. This is a heavily used intersection so traffic is usually backed up making turning movements out of Laviento Drive very difficult. The solution is to extend Laviento to 87th Avenue to allow area traffic the option of another access.

The grant funding may be used for planning, design, utility work, obtaining rights of way and easements, and any activity associated with upgrading the roadway and its amenities.

| | | 2019 | 2020 | 2021 | 2022 | 2023 | 2024 | Total |
|-----------------------------|--------------------------------|------|------|-------|------|------|------|-------|
| Revenue Sources | Fund | | | | | | | |
| SOA Grant Revenue-Direct | 441900 - ARDSA CIP Grant | - | - | 2,000 | - | - | - | 2,000 |
| Total | (in thousands) | - | - | 2,000 | - | - | - | 2,000 |

Little Campbell Creek Basin Improvements

Project ID PW2013014 Department Project Management & Engineering

Project TypeImprovementStart DateOctober 2021LocationAssembly: Section 4, Seats F & G,End DateJanuary 2050

Assembly: Section 6, Seats J & K, 23-L: Taku, 25-M: Abbott, 26-M: Huffman, Community: Abbott Loop, Community:

Hillside East, Community:

Huffman/O'Malley, Community: Mid-

Hillside

Description

Construct improvements recommended by the Little Campbell Creek Drainage Study completed in 2013. Improvements will be constructed in priority order as funding becomes available.

Comments

The project has not started. Annual state grant funding is proposed. Over \$40 million in improvements were identified by the drainage study. The benefits of the improvements include reduced risk of flooding and related property damage, enhanced fish passage, and flow attenuation.

The grant funding may be used for design, utilities, easement acquisition, construction, and any other activity associated with the identified improvements in the Little Campbell Creek basin.

| | | 2019 | 2020 | 2021 | 2022 | 2023 | 2024 | Total |
|-----------------------------|--|------|------|-------|-------|-------|-------|-------|
| Revenue Sources | Fund | | , | , | | | | |
| SOA Grant Revenue-Direct | 401900 - Areawide General CIP Grant | - | - | 1,000 | 1,000 | 1,000 | 1,000 | 4,000 |
| Total | (in thousands) | - | - | 1,000 | 1,000 | 1,000 | 1,000 | 4,000 |

Lois Dr Upgrade - Northern Lights Blvd to W 36th Ave

Project ID PME77071 Department Project Management & Engineering

Project TypeUpgradeStart DateOctober 2021LocationAssembly: Section 3, Seats D & E, 18-I:End DateOctober 2026

Spenard, Community: Spenard

Description

This project will upgrade collector streets to urban standards. Improvements are expected to include a new road base, pavement, curbs, pedestrian facilities, storm drainage, street lighting, and landscaping. Substantial easement acquisition and utility relocation is anticipated. The project scope will be developed in the design process with substantial public involvement.

Comments

The project has not started. State grant funding is proposed. This project is a transportation priority for the Spenard Community Council.

This collector street has never been constructed to urban standards regarding width, curbs, drainage, street lighting, and pedestrian facilities. The existing street is narrow with inadequate pedestrian facilities and lighting. Safety issues are a concern with vehicles sharing the roadway with pedestrians and non-motorized users.

The grant funding may be used for planning, design, utility work, obtaining rights of way and easements, construction, and any activity associated with upgrading the roadway and its amenities.

Ranked as the #1 priority of the Spenard Community Council for 2019.

| | | 2019 | 2020 | 2021 | 2022 | 2023 | 2024 | Total |
|-----------------------------|--------------------------------|------|------|-------|------|-------|------|-------|
| Revenue Sources | Fund | | | | | | | |
| SOA Grant Revenue-Direct | 441900 - ARDSA CIP Grant | - | - | 3,000 | - | 6,000 | - | 9,000 |
| Total | (in thousands) | - | - | 3,000 | - | 6,000 | - | 9,000 |

Lois Drive Survey and Design

Project ID PME2019001 Department Project Management & Engineering

Project Type Rehabilitation Start Date April 2019

Location End Date December 2019

Description

This project funding will be used for design and to accomplish a project with three preliminary goals:

- 1. Align the intersection at 32nd and Lois so pedestrian crossings and vehicle turning movements are safe, more clearly marked and better lit. Perhaps a dedicated right turn lane from 32nd onto Lois for traffic headed west from the Aquarian drop off makes sense. Perhaps a supplementary Aquarian drop off or pullout here is possible.
- 2. Connecting 32nd and Benson with a sidewalk/multi-use trail on the East side of the ROW. Currently there is a trail on either the Aquarian lot or the city ROW from 32nd North (depends on survey) to the neighboring condo project.
- 3. Calming traffic on Lois for North-South movements and working to create impediments to peak hour evening cut through traffic bailing off of southbound Minnesota onto westbound 33rd.

The project funding will be used for survey and design.

| | | 2019 | 2020 | 2021 | 2022 | 2023 | 2024 | Total |
|--------------------|-------------------------------|------|------|------|------|------|------|-------|
| Revenue Sources | Fund | | | | | | | |
| Bond Sale Proceeds | 441100 - ARDSA CIP Bond | 500 | - | - | - | - | - | 500 |
| Total (| (in thousands) | 500 | - | - | - | - | - | 500 |

Low Impact Development Annual Program

Project ID PME2016014 Department Project Management & Engineering

Project Type New Start Date June 2017

Location HD-SD: Community-wide, Community: End Date December 9999

ARDSA Councils

Description

This project will be used to build storm sewer disconnects and drainage infrastructure using low impact development methods from which we will create design guidance for the community.

Comments

Annual bond funding is proposed.

Low Impact Development is a program of the Alaska Pollutant Discharge Elimination System (APDES) permit requiring the Municipality to perform demonstration projects which reduce the peaks and timings of storm flows into water bodies through the storm sewer system.

| | | 2019 | 2020 | 2021 | 2022 | 2023 | 2024 | Total |
|--------------------|-------------------------------|------|------|------|------|------|------|-------|
| Revenue Sources | Fund | | | | | , | | |
| Bond Sale Proceeds | 441100 - ARDSA CIP Bond | 250 | 250 | 250 | 250 | 250 | 250 | 1,500 |
| Total (| (in thousands) | 250 | 250 | 250 | 250 | 250 | 250 | 1,500 |

Lower Ship Creek Trail Connections

Project ID PME2014002 Department Project Management & Engineering

Project TypeNewStart DateFebruary 2016LocationAssembly: Section 1, Seat B, 20-J:End DateOctober 2025

Downtown Anchorage, Community:

Downtown

Description

This project will provide a connection from the Tony Knowles Coastal Trail to the Ship Creek Trail in the north-east area of downtown Anchorage. It will also address access to property owned by the Alaska Railroad Corporation (ARRC).

Comments

Design is underway and several alternatives are under consideration for further development.

This project will complete the most high-profile missing link in the Anchorage Areawide Trails Plan. A continuous greenbelt trail route will provide safer alternatives to use of roadway network. The project area is in a future priority Reinvest Focus Area (RFA) as identified in the Anchorage 2040 Land Use Plan.

Ranked as the #2 priority of the Downtown Community Council for 2019.

| | | 2019 | 2020 | 2021 | 2022 | 2023 | 2024 | Total |
|-----------------------------|--------------------------------|------|------|-------|------|--------|------|--------|
| Revenue Sources | Fund | | | | | | | |
| SOA Grant Revenue-Direct | 441900 - ARDSA CIP Grant | - | - | - | - | 13,000 | - | 13,000 |
| Bond Sale Proceeds | 441100 - ARDSA CIP Bond | - | - | 1,000 | - | - | - | 1,000 |
| Total (| (in thousands) | - | - | 1,000 | - | 13,000 | - | 14,000 |

M St Improvements - 4th Ave to 5th Ave

Project ID PME2018006 Department Project Management & Engineering

Project TypeImprovementStart DateJune 2018LocationAssembly: Section 1, Seat B, 20-J:End DateOctober 2025

Downtown Anchorage, Community:

Downtown

Description

Reconstruct M Street in conjunction with improvements to Elderberry Park by the Parks Department. Changes in parking patterns are anticipated but the final scope is still being decided.

Comments

The project is in the design study phase.

| | | 2019 | 2020 | 2021 | 2022 | 2023 | 2024 | Total |
|--------------------|-------------------------------|------|-------|------|------|------|------|-------|
| Revenue Sources | Fund | | | | | | | |
| Bond Sale Proceeds | 441100 - ARDSA CIP Bond | - | 2,000 | - | - | - | - | 2,000 |
| Total (| (in thousands) | - | 2,000 | - | - | - | - | 2,000 |

Maplewood St Trail Connection - Sitka St to Bannister Dr

Project ID PME08014 Department Project Management & Engineering

Project TypeExtensionStart DateOctober 2021LocationAssembly: Section 4, Seats F & G, 18-I:End DateOctober 2026

Spenard, 20-J: Downtown Anchorage,

Community: Rogers Park

Description

This project will connect the pedestrian facilities along the Maplewood Street alignment to the Sitka Street area to the north intersecting the trail system along Chester Creek.

Comments

This project has not started. State grant funding is proposed for design and construction. This trail connection is a priority for the Rogers Park Community Council. There is a well worn foot path on this route but there are safety concerns especially with the lack of lighting. Additionally, constructing a trail along Maplewood Drive will require some road reconstruction to keep vehicle and pedestrian traffic separate.

The grant funding may be used for planning, design, utility work, obtaining rights of way and easements, construction, and any work associated with the improvements described above or associated amenities.

Ranked as the #7 priority of the Rogers Park Community Council for 2019.

| | | 2019 | 2020 | 2021 | 2022 | 2023 | 2024 | Total |
|-----------------------------|--------------------------------|------|------|------|------|-------|------|-------|
| Revenue Sources | Fund | | | | | | | |
| SOA Grant Revenue-Direct | 441900 - ARDSA CIP Grant | - | - | 500 | - | 1,000 | - | 1,500 |
| Total | (in thousands) | - | - | 500 | - | 1,000 | - | 1,500 |

Mary and Ellen Ave Area Storm Drainage

Project ID PW2014049 Department Project Management & Engineering

Project TypeUpgradeStart DateOctober 2021LocationAssembly: Section 6, Seats J & K, 24-L:End DateOctober 2026

Oceanview, Community: Old

Seward/Oceanview

Description

This project will assessment the existing drainage system in this area, make recommendation for upgrading the system, and construct identified improvements.

Comments

This project has not started. State grant funding is proposed. This project is a priority for the Old Seward/Oceanview Community Council. Drainage problems plague these areas in the spring and fall.

The grant funding may be used for planning, design, utility relocation, easement acquisition, construction, and any activity related to the improvements mentioned above.

Ranked as the #3 priority of the Old Seward/Oceanview Community Council for 2019.

| | | 2019 | 2020 | 2021 | 2022 | 2023 | 2024 | Total |
|-----------------------------|--------------------------------|------|------|-------|------|-------|------|-------|
| Revenue Sources | Fund | | | | | , | | |
| SOA Grant Revenue-Direct | 441900 - ARDSA CIP Grant | - | - | 1,000 | - | 2,000 | - | 3,000 |
| Total | (in thousands) | - | - | 1,000 | - | 2,000 | - | 3,000 |

Mesquite Cir and E 80th Ave Area Lighting Improvements

Project ID PW2015007 Department Project Management & Engineering

Project TypeImprovementStart DateJune 2019LocationAssembly: Section 4, Seats F & G, 25-
M: Abbott, Community: Abbott LoopEnd DateOctober 2021

nii. Abbott, Community: Abi

Description

Install street lights and a load center to service Mesquite Circle and E 80th Avenue from Elmore Road to the end of the road west of Casey Circle. Six lights are planned for E 80th Avenue and four on Mesquite Circle.

Comments

The project has not started. Bond funding is proposed. There is currently no street lighting on either of these street segments. This project originated with a neighborhood request to Street Maintenance.

Ranked as the #19 priority of the Abbott Loop Community Council for 2019.

| | | 2019 | 2020 | 2021 | 2022 | 2023 | 2024 | Total |
|--------------------|-------------------------------|------|------|------|------|------|------|-------|
| Revenue Sources | Fund | | | | | | | |
| Bond Sale Proceeds | 441100 - ARDSA CIP Bond | 500 | - | - | - | - | - | 500 |
| Total (| (in thousands) | 500 | - | - | - | - | - | 500 |

Midtown Corridor Improvements, Denali St Area - Fireweed to Tudor Rd

Project ID PME2017006 Department Project Management & Engineering

Project TypeImprovementStart DateMarch 2017LocationAssembly: Section 4, Seats F & G, 18-I:End DateOctober 2021

Spenard, Community: Midtown

Description

The project will remake the Denali Street corridor in Midtown into a pedestrian/bike friendly route that will emphasize safety and accessibility. Improvements to 36th Avenue between A Street and Old Seward Highway are also included in the project scope.

Comments

The project is in design study. The proposed 2021 bond funding is to complete design. Construction is anticipated to be phased beginning in 2023, depending on the availability of funding.

| | | 2019 | 2020 | 2021 | 2022 | 2023 | 2024 | Total |
|--------------------|-------------------------------|------|------|-------|-------|-------|-------|--------|
| Revenue Sources | Fund | | | | | | | |
| Bond Sale Proceeds | 441100 - ARDSA CIP Bond | - | - | 3,000 | 2,000 | 9,000 | 9,000 | 23,000 |
| Total (| (in thousands) | - | - | 3,000 | 2,000 | 9,000 | 9,000 | 23,000 |

Mountain Air Dr/Hillside Dr Extension

Project ID PME77006 Department Project Management & Engineering

Project Type Extension Start Date May 2008

Location Assembly: Section 6, Seats J & K, End Date October 2026 Community: Rabbit Creek, 28-N: South

Description

This project will construct a new collector connection south of Rabbit Creek Road and east of Golden View Drive. Improvements are expected to include pavement, street lighting, and storm drains. Pedestrian facilities may also be included.

Comments

Preliminary design is complete. Design was funded by a 2008 State Grant. 2018 funding will finish design and provide right-of-way acquisition funding. Construction funding programmed in 2019.

Currently all traffic is routed to Golden View Drive to the west and Clarks Road to the east. This extension would provide a much needed secondary egress for this portion of south Anchorage. Construction of this extension will increase safety for the south Anchorage hillside area. This project is a high priority for the Rabbit Creek Community Council. It is also a high priority for emergency services including police, fire, and medical.

The grant funding may be used for utility work, obtaining rights of way and easements, construction, and any work associated with upgrading the roadway and its amenities.

Ranked as the #8 priority of the Rabbit Creek Community Council for 2019.

| | | 2019 | 2020 | 2021 | 2022 | 2023 | 2024 | Total |
|-----------------------------|--|------|------|-------|-------|------|------|-------|
| Revenue Sources | Fund | | | | | | | |
| SOA Grant Revenue-Direct | 401900 - Areawide General CIP Grant | - | - | 2,000 | 7,000 | - | - | 9,000 |
| Total | (in thousands) | - | - | 2,000 | 7,000 | - | - | 9,000 |

Mountain View Area Traffic and Pedestrian Safety

Project ID PME09777 Department Project Management & Engineering

Project TypeImprovementStart DateNovember 2021LocationAssembly: Section 1, Seat B, 19-J:End DateOctober 2025

Mountainview, Community: Mountain

View

Description

This project will identify and construct traffic and pedestrian safety improvements in the Mountain View area.

Comments

The project has not started. State grant funding is proposed. This project is a high priority for the Mountain View Community Council.

The grant funding may be used for planning, design, utility relocation, easement acquisition, construction, and any other activity associated with pedestrian safety improvements in the Mountain View area.

| | | 2019 | 2020 | 2021 | 2022 | 2023 | 2024 | Total |
|-----------------------------|--------------------------------|------|------|------|------|------|------|-------|
| Revenue Sources | Fund | | | | | | | |
| SOA Grant Revenue-Direct | 441900 - ARDSA CIP Grant | - | - | 500 | - | - | - | 500 |
| Total | (in thousands) | - | - | 500 | - | - | - | 500 |

Mountain View Dr Pedestrian Lighting Improvements Phase II - Lane St to Boniface Pkwy

Project ID PW2012031 Department Project Management & Engineering

Project TypeNewStart DateOctober 2013LocationAssembly: Section 2, Seats A & C,End DateDecember 2021

Assembly: Section 5, Seats H & I, 19-J: Mountainview, Community: Mountain

View

Description

This project will install pedestrian LED lighting in this pedestrian corridor.

Comments

Phase I construction is complete. Bond funding is proposed for Phase II design and construction.

According to Mountain View residents, this high volume pedestrian traffic route has inadequate pedestrian lighting. The project is a high priority for the Mountain View Community Council.

The grant funding may be used for planning, design, utility work, obtaining rights of way and easements, and any activity associated with installing the lighting and associated amenities.

Ranked as the #3 priority of the Mountain View Community Council for 2019.

| | | 2019 | 2020 | 2021 | 2022 | 2023 | 2024 | Total |
|-----------------------------|--------------------------------|------|------|------|------|-------|------|-------|
| Revenue Sources | Fund | | | | | | | |
| SOA Grant Revenue-Direct | 441900 - ARDSA CIP Grant | - | - | 500 | - | 2,000 | - | 2,500 |
| Total | (in thousands) | - | - | 500 | - | 2,000 | _ | 2,500 |

Mountain View Dr/Bragaw St Surface Rehab - Taylor St to McCarrey St

Project ID PW2012043 Department Project Management & Engineering

Project TypeRehabilitationStart DateJune 2018LocationAssembly: Section 1, Seat B, 19-J:End DateOctober 2022

Mountainview, Community: Mountain

View

Description

This project will overlay, reclaim, or rotomill the road surface, evaluate the storm drains and repair or replace as needed, and bring pedestrian facilities into Americans with Disabilities Act (ADA) compliance.

Comments

Project is in design. Construction is anticipated in 2020, depending on the availability of funding.

The surface of the roadway rated Conditions E and F in the 2017 Governmental Accounting Standards Board (GASB) road survey. This has been visually verified as evidenced by the formation of ruts and pot holes.

The grant funding may be used for planning, design, utility work, obtaining rights of way and easements, construction, and any activity associated with rehabilitating the roadway and its amenities.

Ranked as the #6 priority of the Mountain View Community Council for 2019.

| | | 2019 | 2020 | 2021 | 2022 | 2023 | 2024 | Total |
|--------------------|-------------------------------|------|-------|------|------|------|------|-------|
| Revenue Sources | Fund | | | | | | | |
| Bond Sale Proceeds | 441100 - ARDSA CIP Bond | - | 1,300 | - | - | - | - | 1,300 |
| Total (| (in thousands) | - | 1,300 | - | - | - | - | 1,300 |

Nichols St Area Drainage

Project ID PME2018008 Department Project Management & Engineering

Project Type Improvement Start Date July 2020

Assembly: Section 1, Seat B, 19-J: **End Date** October 2022 Mountainview, Community: Airport

Heights

Description

Location

Construct drainage improvements in the area of Nichols Street.

Comments

This need is a high priority for Street Maintenance. The 2020 bond funding is for 2020 construction.

| | | 2019 | 2020 | 2021 | 2022 | 2023 | 2024 | Total |
|--------------------|-------------------------------|------|------|------|------|------|------|-------|
| Revenue Sources | Fund | | | | | | | |
| Bond Sale Proceeds | 441100 - ARDSA CIP Bond | - | 100 | - | - | - | - | 100 |
| Total (| (in thousands) | - | 100 | - | - | - | - | 100 |

North Fairview Bike and Pedestrian Safety Improvements

Project ID PW2013023 Department Project Management & Engineering

Project TypeImprovementStart DateOctober 2021LocationAssembly: Section 1, Seat B, 20-J:End DateOctober 2026

Downtown Anchorage, Community:

Fairview

Description

The scope of this project is two-fold. First, the project will examine the feasibility of constructing a fence on the north side of 5th Avenue between Karluk Street and Medra Street. If practical, the fence will be constructed. Secondly, the project will fund a study recommended in the Anchorage Pedestrian Plan to determine future capital projects in the North Fairview area.

Comments

This project has not started. State grant funding is proposed.

Pedestrian use of North Fariview has resulted in serious safety issues, including pedestrian crossings at unmarked areas, pedestrians and bicycles using busy streets to travel, and pedestrians cutting across private lands to access transit.

The grant funding may be used for planning, design, utility relocation, easement acquisition, construction, and any other activity associated with safety improvements in Fairview.

Ranked as the #11 priority for the Fairview Community Council for 2019.

| | | 2019 | 2020 | 2021 | 2022 | 2023 | 2024 | Total |
|-----------------------------|--------------------------------|------|------|------|------|-------|------|-------|
| Revenue Sources | Fund | | | | | | | |
| SOA Grant Revenue-Direct | 441900 - ARDSA CIP Grant | - | - | 500 | - | 3,500 | - | 4,000 |
| Total | (in thousands) | - | - | 500 | - | 3,500 | - | 4,000 |

Northern Lights Blvd Eastbound Capacity Improvements - Lake Otis Pkwy to Bragaw St

Project ID PME2015012 Department Project Management & Engineering

Project TypeNewStart DateJune 2024LocationAssembly: Section 4, Seats F & G, 17-I:End DateOctober 2030

University, Community: University Area

Description

A third eastbound lane will be added on East Northern Lights from Lake Otis Parkway to Bragaw Street. Intersection improvements at Lake Otis, University of Anchorage, Alaska (UAA), and Bragaw are anticipated to be included in the scope.

Comments

The project has not started. Bond funding is proposed for a design start.

The Metropolitan Transportation Plan (MTP) identified this section of East Northern Lights Boulevard as a short-term project need.

Ranked as the #14 priority of the University Area Community Council for 2019.

| | | 2019 | 2020 | 2021 | 2022 | 2023 | 2024 | Total |
|--------------------|-------------------------------|------|------|------|------|------|-------|-------|
| Revenue Sources | Fund | | | | | | | |
| Bond Sale Proceeds | 441100 - ARDSA CIP Bond | - | - | - | - | - | 1,000 | 1,000 |
| Total (| (in thousands) | - | - | - | - | - | 1,000 | 1,000 |

Northwood Dr Extension - Dimond Blvd to Strawberry Rd

Project ID PME01011 Department Project Management & Engineering

Project Type Extension Start Date May 2001

Location Assembly: Section 3, Seats D & E, 22-K: End Date October 2026

Sand Lake, Community: Sand Lake

Description

This project will extend Northwood Drive south from 88th Avenue, construct a bridge over Campbell Creek, and connect to Dimond Boulevard at the Victor Road/Dimond Boulevard intersection. The roadway and bridge will provide one vehicle lane for each direction and additional width to accommodate a sidewalk and pathway for pedestrian and bicycle use. In addition, curbs, storm drainage, connections to the Campbell Creek trail system, street lighting, and landscaping are proposed. An adjacent trail head parking area will also be developed as part this project. The project scope has increased to include re-evaluating the four-lane configuration of Northwood Drive north to Strawberry Road.

Comments

Preliminary engineering and public involvement phases have been funded. Funding is proposed with state grants. This project is on hold pending additional funding.

The grant funding may be used for design, utility work, obtaining rights of way and easements, construction, and any work associated with upgrading the roadway and its amenities.

The area north of Dimond Boulevard and west of Minnesota Drive has limited access and circulation. Southbound traffic is directed to the 88th Avenue and Arlene Street intersection, which is also the primary access route for Dimond High School. The connection is expected to reduce congestion on Dimond Boulevard between Arlene Street and Northwood Drive. Residents on Northwood Drive who will be most impacted insisted on the northern segment of the roadway be included in the project scope.

| | | 2019 | 2020 | 2021 | 2022 | 2023 | 2024 | Total |
|-----------------------------|--------------------------------|------|------|-------|------|--------|------|--------|
| Revenue Sources | Fund | | | ' | | | | |
| SOA Grant Revenue-Direct | 441900 - ARDSA CIP Grant | - | - | 3,000 | - | 14,000 | - | 17,000 |
| Total | (in thousands) | - | - | 3,000 | - | 14,000 | - | 17,000 |

Nunaka Valley Area Lighting Improvements

Project ID PW2014036 Department Project Management & Engineering

Project TypeImprovementStart DateOctober 2021LocationAssembly: Section 5, Seats H & I, 16-H:End DateOctober 2026

College Gate, Community: Northeast

Description

Install LED street lights in the Nunaka Valley Subdivision area.

Comments

The project has not started. State grant funding is proposed.

A recent study of the Nunaka Valley area, which solicited extensive input from residents, revealed a need for additional street lighting as there are limited pedestrian facilities and an elementary school in the neighborhood.

The grant funding may be used for planning, design, utility relocation, easement acquisition, construction, and any activity associated with the improvements described above.

| | | 2019 | 2020 | 2021 | 2022 | 2023 | 2024 | Total |
|-----------------------------|--------------------------------|------|------|------|------|------|------|-------|
| Revenue Sources | Fund | | | | | | | |
| SOA Grant Revenue-Direct | 441900 - ARDSA CIP Grant | - | - | 800 | 800 | 800 | 800 | 3,200 |
| Total | (in thousands) | - | - | 800 | 800 | 800 | 800 | 3,200 |

Oberg Rd Safety Trail - Deer Park Dr to Homestead Rd

Project ID PME77009 Department Project Management & Engineering

Project TypeExtensionStart DateOctober 2021LocationAssembly: Section 2, Seats A & C, 12-F:End DateOctober 2025

Chugiak/Gateway, Community: Chugiak

Description

This project will construct a separated pedestrian trail along a collector route serving local ball fields.

Comments

The project has not started. This project is a high priority for the neighborhood and the Community Council. There are no pedestrian facilities along this collector street that provides access to recreational ball fields. State grant funding is proposed.

The grant funding may be used for planning, design, utility work, obtaining rights of way and easements, construction, and any work associated with the improvements described above or associated amenities.

Ranked as the #2 priority of the Chugiak Community Council for 2019.

| | | 2019 | 2020 | 2021 | 2022 | 2023 | 2024 | Total |
|-----------------------------|-----------------------------------|------|------|------|------|------|------|-------|
| Revenue Sources | Fund | | | | | | | |
| SOA Grant Revenue-Direct | 419900 - CBERRRSA CIP Grant | - | - | 500 | - | - | - | 500 |
| Total | (in thousands) | - | - | 500 | - | - | - | 500 |

Ocean Dock Rd Upgrade - Port Entrance to Whitney Rd

Project ID PW2014053 Department Project Management & Engineering

Project TypeUpgradeStart DateOctober 2019LocationAssembly: Section 1, Seat B, 20-J:End DateOctober 2026

Downtown Anchorage, Community:

Government Hill

Description

Upgrade Ocean Dock Road to the Port of Alaska entrance to current urban minor arterial standards with a special emphasis on improving safety and enhancing traffic circulation.

Comments

The project has not started. Bond funding is programmed for design and construction.

Needs have been identified to improve pedestrian, vehicular, freight, and charter bus access and safety at railroad crossings and intersections as well as enhancing traffic circulation in this industrial area. Ocean Dock Road is the connection between the Port of Alaska and the road network.

Ranked as the #2 priority for the Government Hill Community Council for 2019.

| | | 2019 | 2020 | 2021 | 2022 | 2023 | 2024 | Total |
|--------------------|-------------------------------|------|------|-------|------|-------|------|-------|
| Revenue Sources | Fund | | | | | | | |
| Bond Sale Proceeds | 441100 - ARDSA CIP Bond | - | 750 | 1,250 | - | 3,000 | - | 5,000 |
| Total (| (in thousands) | - | 750 | 1,250 | - | 3,000 | - | 5,000 |

Old Seward Hwy Surface Rehab - Tudor Rd to International Airport Rd

Project ID PME2017007 Department Project Management & Engineering

Project TypeRehabilitationStart DateJune 2019LocationAssembly: Section 4, Seats F & G, 23-L:End DateOctober 2023

Taku, Community: Midtown

Description

The project will rehabilitate the road surface, curbs, and sidewalks as needed.

Comments

The project has not started. Bond funding is programmed for design and construction. The roadway surface is deteriorating rapidly.

| | | 2019 | 2020 | 2021 | 2022 | 2023 | 2024 | Total |
|--------------------|-------------------------------|------|-------|------|------|------|------|-------|
| Revenue Sources | Fund | | | | | | | |
| Bond Sale Proceeds | 441100 - ARDSA CIP Bond | 500 | 2,000 | - | - | - | - | 2,500 |
| Total (| (in thousands) | 500 | 2,000 | - | - | - | - | 2,500 |

Old Seward Hwy/Huffman Rd Area Local Road Rehab

Project ID PW2014023 Department Project Management & Engineering

Project TypeRehabilitationStart DateOctober 2021LocationAssembly: Section 6, Seats J & K, 24-L:End DateOctober 2024

Oceanview, Community: Old

Seward/Oceanview

Description

Resurface the local roads in this area, improve ditching, repair curbs where needed.

Comments

The project has not started. State grant funding is proposed. The project is a high priority for the Old Seward/Oceanview Community Council.

The grant funding may be used for planning, design, utility relocation, easement acquisition, construction, and any activity related to resurfacing the roads in this area.

Ranked as the #8 priority of the Old Seward/Oceanview Community Council for 2019.

| | | 2019 | 2020 | 2021 | 2022 | 2023 | 2024 | Total |
|-----------------------------|--------------------------------|------|------|-------|------|------|------|-------|
| Revenue Sources | Fund | | | | | | | |
| SOA Grant Revenue-Direct | 441900 - ARDSA CIP Grant | - | - | 1,000 | - | - | - | 1,000 |
| Total | (in thousands) | - | - | 1,000 | - | - | - | 1,000 |

Old Seward Hwy/Int'l Airport Rd Area Storm Reconstruction

Project ID PME99022 Department Project Management & Engineering

Project TypeReconstructionStart DateOctober 2021LocationAssembly: Section 4, Seats F & G, 23-L:End DateOctober 2026

Taku, Community: Spenard

Description

This project will reconstruct an undersized and deteriorated storm drain. Reconstruction of the existing outfall into Campbell Creek is also anticipated.

Comments

A design study is underway. Project funding is proposed as a partnership of state grants and local road bonds. A needs analysis is underway and the analysis is expected to show that the outfall system is deteriorating and undersized. Construction is anticipated in 2022 depending on the availability of funding.

The grant funding may be used for utility work, obtaining rights of way and easements, construction, and any work associated with the improvements described above or associated amenities.

| | | 2019 | 2020 | 2021 | 2022 | 2023 | 2024 | Total |
|-----------------------------|--------------------------------|------|------|------|------|-------|------|-------|
| Revenue Sources | Fund | | , | , | | | | |
| SOA Grant Revenue-Direct | 441900 - ARDSA CIP Grant | - | - | 500 | - | 3,000 | - | 3,500 |
| Total | (in thousands) | - | - | 500 | - | 3,000 | - | 3,500 |

Opal Dr Road and Drainage Rehab

Project ID PW2013010 Department Project Management & Engineering

Project TypeRehabilitationStart DateOctober 2022LocationAssembly: Section 3, Seats D & E, 22-K:End DateOctober 2026

Sand Lake, Community: Sand Lake

Description

Reconstruct Opal Drive. Improvements are expected to include a new road base with storm drain, curb and gutter, street lighting, and landscaping.

Comments

The project has not started. State grant funding is proposed. The road base has settled through the years so that melt and runoff from rain events now gets trapped on the roadway. This has caused the degeneration of the road base which is evidenced by potholing and frost heaving.

The grant funds may be used for planning, design, utility relocation, easement acquisition, construction, and any other activity associated with reconstructing the road.

| | | 2019 | 2020 | 2021 | 2022 | 2023 | 2024 | Total |
|-----------------------------|--------------------------------|------|------|------|-------|------|------|-------|
| Revenue Sources | Fund | | | | | | ' | |
| SOA Grant Revenue-Direct | 441900 - ARDSA CIP Grant | - | - | - | 1,000 | - | - | 1,000 |
| Total | (in thousands) | - | - | - | 1,000 | - | - | 1,000 |

Pedestrian Safety and Rehab Annual Program

Project ID PME55111 Department Project Management & Engineering

Project Type Improvement Start Date April 2011

Location Assembly: Areawide, HD 50: Anchorage End Date December 9999

Areawide, Community: ARDSA Councils

Description

This funding will be used to construct small "missing links" in the existing sidewalk system. Rehabilitation of existing sidewalks and trails will also be included. Pedestrian safety is a primary consideration in selecting projects. Some of the projects in consideration for this funding include, but are not limited to: E 20th Avenue including Norene and Nichols, Cordova St, Dale St, Maplewood St, and Lower Ship Creek.

Comments

Version 2019 Approved

Design and construction funding is proposed annually.

Missing pedestrian connections exist throughout Anchorage and construction improves pedestrian safety. Additionally, many sidewalks and trails have deteriorated to the point that safety is a growing concern.

The grant funding may be used for utility work, obtaining rights of way and easements, and any work associated with constructing and rehabilitating pedestrian facilities and their amenities.

| | | 2019 | 2020 | 2021 | 2022 | 2023 | 2024 | Total |
|-----------------------------|--------------------------------|-------|-------|-------|-------|-------|-------|--------|
| Revenue Sources | Fund | , | , | , | | ' | | |
| Bond Sale Proceeds | 441100 - ARDSA CIP Bond | 1,000 | 1,000 | 1,000 | 1,000 | 1,000 | 1,000 | 6,000 |
| SOA Grant Revenue-Direct | 441900 - ARDSA CIP Grant | - | - | 1,000 | 1,000 | 1,000 | 1,000 | 4,000 |
| Total | (in thousands) | 1,000 | 1,000 | 2,000 | 2,000 | 2,000 | 2,000 | 10,000 |
| O & M Costs | | | | | | | | |

| Cntrtual Svcs Othr | 75 | 75 | 75 | 75 | 75 | - | 375 |
|----------------------|----|----|----|----|----|---|-----|
| Total (in thousands) | 75 | 75 | 75 | 75 | 75 | - | 375 |
| | | | | | | | |

Peters Creek Starner Bridge Replacement

Project ID PME2018004 Department Project Management & Engineering

Project Type Replacement **Start Date** October 2021 Location **End Date** October 2026

Assembly: Section 2, Seats A & C, 12-F: Chugiak/Gateway, Community: Birchwood, Community: Chugiak

Description

Replace the Starner Street bridge over Peters Creek.

Comments

The project has not started. State grant funding is proposed. The existing bridge is an old structure with wood planking.

| | | 2019 | 2020 | 2021 | 2022 | 2023 | 2024 | Total |
|-----------------------------|-----------------------------------|------|------|-------|------|------|------|-------|
| Revenue Sources | Fund | | | | | | | |
| SOA Grant Revenue-Direct | 419900 - CBERRRSA CIP Grant | - | - | 4,000 | - | - | - | 4,000 |
| Total | (in thousands) | - | - | 4,000 | - | - | - | 4,000 |

Pleasant Valley Subdivision Area Road and Drainage Rehab

Project ID PME2017001 Department Project Management & Engineering

Project TypeRehabilitationStart DateJune 2017LocationAssembly: Section 5, Seats H & I, 27-N:End DateOctober 2025

Basher, Community: Scenic Foothills

Description

The 2020 bond funding will complete Phase 1 construction of the unimproved west side of the subdivision. Improvements are expected to include a new road base, curb and gutter with the installation of a storm drain system, pedestrian facilities, and street lighting.

Comments

The project is in design. Initial design efforts were funded with a state grant. Construction funding for the second and third phases is programmed in future years with bond funds.

The roads in this neighborhood rated as Condition F in the 2014 Governmental Accounting Standards Board (GASB) road survey. The drainage is very poor, which has added to the crumbling of the road surface especially at the edges. In addition, property owners report extensive icing in the winter months and standing water in the summer.

The project is the top priority for the Scenic Foothills Community Council.

Ranked as the #3 priority of the Scenic Foothills Community Council for 2019.

| Version | 2019 A | pproved |
|---------|--------|---------|
|---------|--------|---------|

| | | 2019 | 2020 | 2021 | 2022 | 2023 | 2024 | Total |
|----------------------|-------------------------------|------|-------|------|------|-------|------|-------|
| Revenue Sources | Fund | , | , | , | | 1 | , | |
| Bond Sale Proceeds | 441100 - ARDSA CIP Bond | - | 3,000 | - | - | 5,000 | - | 8,000 |
| Total (in thousands) | | - | 3,000 | - | - | 5,000 | - | 8,000 |
| O & M Costs | | | | | | | | |
| Cntrtual Svcs Othr | | - | - | 34 | 34 | 34 | 50 | 152 |
| Total (| (in thousands) | - | - | 34 | 34 | 34 | 50 | 152 |

Porcupine Trail Rd at Rabbit Creek Bridge Replacement

Project ID PW2015002 Department Project Management & Engineering

Project TypeReplacementStart DateOctober 2021LocationAssembly: Section 6, Seats J & K,End DateOctober 2025

Community: Rabbit Creek, 28-N: South

Description

This project will remove existing cast-in-place concrete with culverts and construct a replacement span bridge or similar structure on Porcupine Trail Road at Rabbit Creek. This existing cast-in-place concrete slab with three culverts is insufficient to handle extra drainage flow events of Rabbit Creek. The existing structure is comparable to a dam with holes in it that frequently freezes up in the winter and can be blocked with debris the rest of the year. The winter freezing and spring and summer blockage creates a damming effect that causes the creek to flow over its banks and wash out the road way and area yards. In these instances it becomes a safety hazard and a threat to homes in the area. The concrete culvert also impedes fish passage and prevents salmon continuing their journey upstream. Year round maintenance, along with debris and ice removal is required by area residents to minimize negative impacts and maintain the ability to access their homes. This project is a priority for neighborhood residents.

Comments

The project has not started. State grant funding is proposed to fund preliminary engineering and initiate design. Construction cost estimates for bridge replacement are to be determined.

| | | 2019 | 2020 | 2021 | 2022 | 2023 | 2024 | Total |
|-----------------------------|--|------|------|------|------|------|------|-------|
| Revenue Sources | Fund | | | | | | | |
| SOA Grant Revenue-Direct | 401900 - Areawide General CIP Grant | - | - | 300 | - | - | - | 300 |
| Total (in thousands) | | - | - | 300 | - | - | - | 300 |

Potter Valley Rd Surface Rehab - Old Seward Hwy to Greece Dr

Project ID PME03018 Department Project Management & Engineering

Project TypeRehabilitationStart DateMay 2005

Location Assembly: Section 6, Seats J & K, End Date October 2024

Community: Rabbit Creek, 28-N: South

Description

This project will provide a combination of pavement overlay, road reconstruction, and drainage improvements on a collector street in South Anchorage.

Comments

Design is nearly complete. Bond funding is proposed for design and construction. Pavement is deteriorating and pavement rehabilitation is required. The 2014 Governmental Accounting Standards Board (GASB) road survey rated segments on Potter Heights Road as Conditions D, E, and F. The project is a priority for the Rabbit Creek Community Council.

Ranked as the #4 priority of the Rabbit Creek Community Council for 2019.

| | | 2019 | 2020 | 2021 | 2022 | 2023 | 2024 | Total |
|--------------------|-------------------------------|------|------|------|------|-------|------|-------|
| Revenue Sources | Fund | | | | | , | | |
| Bond Sale Proceeds | 441100 - ARDSA CIP Bond | - | - | 300 | - | 3,000 | - | 3,300 |
| Total (| (in thousands) | - | - | 300 | - | 3,000 | - | 3,300 |

Providence Dr Surface Rehab - Lake Otis Pkwy to Elmore Rd

Project ID PME2016011 Department Project Management & Engineering

Project TypeRehabilitationStart DateJune 2020LocationAssembly: Section 4, Seats F & G, 17-I:End DateOctober 2023

University, Community: University Area

Description

This project will rehabilitate the surface of the roadway, repair any worn or damaged curbs, and bring pedestrian facilities into Americans with Disabilities Act (ADA) compliance.

Comments

The project has not started. Bond funding is proposed for design and construction.

The top lift is wearing thin in many places. This results in rutting that is a potentially hazardous condition. Street Maintenance added some skin patching in 2016.

Ranked as the #13 priority of the University Area Community Council for 2019.

| | | 2019 | 2020 | 2021 | 2022 | 2023 | 2024 | Total |
|--------------------|-------------------------------|------|------|-------|------|------|------|-------|
| Revenue Sources | Fund | | | | | | | |
| Bond Sale Proceeds | 441100 - ARDSA CIP Bond | - | 500 | 2,100 | - | - | - | 2,600 |
| Total (| (in thousands) | - | 500 | 2,100 | - | - | - | 2,600 |

Queensgate Subdivision Area Road Reconstruction

Project ID PW2014024 Department Project Management & Engineering

Project TypeReconstructionStart DateOctober 2022LocationAssembly: Section 6, Seats J & K, 23-L:End DateOctober 2026

Taku, Community: Taku/Campbell

Description

Reconstruct the local roads in the Queensgate Subdivision area. Improvements are expected to include a new road base, storm drains with curb and gutter, and street lighting.

Comments

The project has not started. State grant funding is proposed. These local roads rated Condition F in the 2014 Governmental Accounting Standards Board (GASB) road survey and have continued to deteriorate to the point that maintenance is no longer cost effective. The project is a priority for residents and Street Maintenance.

The grant funding may be used for planning, design, utility relocation, easement acquisition, construction, and any activity related to reconstructing the roads in this area.

| | | 2019 | 2020 | 2021 | 2022 | 2023 | 2024 | Total |
|-----------------------------|--------------------------------|------|------|------|-------|------|------|-------|
| Revenue Sources | Fund | | | | | | | |
| SOA Grant Revenue-Direct | 441900 - ARDSA CIP Grant | - | - | - | 9,000 | - | - | 9,000 |
| Total | (in thousands) | - | - | - | 9,000 | - | - | 9,000 |

Quinhagak St Upgrade - E Dowling Rd to Askeland Dr

Project ID PW2012044 Department Project Management & Engineering

Project TypeUpgradeStart DateOctober 2023LocationAssembly: Section 4, Seats F & G, 25-End DateOctober 2028

M: Abbott, Community: Abbott Loop

Description

This project will upgrade the road to current local road standards. Improvements are expected to include a new road base, pavement with curb and gutter, storm drain installation, pedestrian facilities if warranted, street lighting, and landscaping.

Comments

This project has not started. State grant funding is proposed. Otherwise, since this is a local road, improvements would be made through the Road Improvement District (RID) program where property petition the municipality for the road upgrade and then pay 70% of the cost through special assessments.

This street is experiencing serious deterioration to the surface and frost heaving. The surface condition was rated a condition "F" by the 2011 Governmental Accounting Standards Board (GASB) road survey.

The grant funding may be used for planning, design, utility work, obtaining rights of way and easements, construction, and any activity associated with upgrading the roadway and its amenities.

Ranked as the #4 priority of the Abbott Loop Community Council for 2019.

| | | 2019 | 2020 | 2021 | 2022 | 2023 | 2024 | Total |
|--------------------|-------------------------------|------|------|------|------|-------|-------|-------|
| Revenue Sources | Fund | | | | | | | |
| Bond Sale Proceeds | 441100 - ARDSA CIP Bond | - | - | - | - | 1,500 | 4,000 | 5,500 |
| Total (| (in thousands) | - | - | - | - | 1,500 | 4,000 | 5,500 |

Railroad Overpass Rehabilitation at W Northern Lights Blvd and E 76th Ave

Project ID PME2017010 Department Project Management & Engineering

Project TypeRehabilitationStart DateMarch 2017LocationAssembly: Section 3, Seats D & E,End DateOctober 2022

Assembly: Section 4, Seats F & G, 21-K: West Anchorage, 23-L: Taku,

Community: Turnagain, Community:

Taku/Campbell

Description

The project will rehabilitate the Alaska Railroad overpasses at West Northern Lights Boulevard and East 76th Avenue.

Comments

An initial analysis of the project need is underway. 2020 bond funding will provide for the rehabilitation effort.

| | | 2019 | 2020 | 2021 | 2022 | 2023 | 2024 | Total |
|--------------------|-------------------------------|------|------|------|------|------|------|-------|
| Revenue Sources | Fund | | | | | | | |
| Bond Sale Proceeds | 441100 - ARDSA CIP Bond | - | 870 | - | - | - | - | 870 |
| Total (| (in thousands) | - | 870 | - | - | - | - | 870 |

Recycled Asphalt Pavement (RAP) and Subbase Rehabilitation

Project ID PME55112 Department Project Management & Engineering

Project Type Rehabilitation Start Date May 2006

Location Assembly: Areawide, HD-SD: **End Date** December 9999

Community-wide, Community: ARDSA

Councils

Description

This program resurfaces ten to fifteen miles of streets annually with recycled asphalt pavement (RAP). Improvements also include grading, ditching, chip seal surfacing and use of reclaimers on deteriorating chip seal and seal coat streets. Reclaiming efforts are being expanded to include curbed streets where pavement has failed but curbs are in good shape.

Comments

This is a continued annual program. There are many unpaved roads with a myriad of maintenance concerns in Anchorages Roads and Drainage Service Area (ARDSA). Benefits include improved air quality due to dust reduction, lower maintenance costs, and short installation time. Resurfacing the streets preserves the road base extending the life of the roadway and is much more cost effective than a reconstruction.

| Version 2019 Appro | oved | | | | | | | |
|--------------------|-------------------------------|------|-------|-------|-------|-------|-------|-------|
| | | 2019 | 2020 | 2021 | 2022 | 2023 | 2024 | Total |
| Revenue Sources | Fund | , | | , | | ' | , | |
| Bond Sale Proceeds | 441100 - ARDSA CIP Bond | 600 | 1,000 | 1,000 | 1,000 | 1,000 | 1,000 | 5,600 |
| Total | (in thousands) | 600 | 1,000 | 1,000 | 1,000 | 1,000 | 1,000 | 5,600 |
| O & M Costs | | | | | | | | |
| Cntrtual Svcs Othr | | 60 | 60 | 60 | 60 | 60 | - | 300 |
| Total | (in thousands) | 60 | 60 | 60 | 60 | 60 | - | 300 |

Regal Mountain Dr Area Reconstruction

Project ID PME2014004 Department Project Management & Engineering

Project TypeReconstructionStart DateOctober 2021LocationAssembly: Section 5, Seats H & I, 27-N:End DateOctober 2026

Basher, Community: Scenic Foothills

Description

Reconstruction is expected to include an expansion of the existing storm drain system and updated lighting. Flow lines will be reestablished to prevent the existing ponding/glaciation concerns. The project will encompass Regal Mountain Drive and Circle as well as Chaimi Loop.

Comments

The project has not started. State grant funding is proposed for design and construction.

The streets have frost heaves, cracking, and pot holes. The curb has separated from the pavement in many places. The project is a priority for the neighborhood and Street Maintenance.

Ranked as the #4 priority of the Scenic Foothills Community Council for 2019.

| | | 2019 | 2020 | 2021 | 2022 | 2023 | 2024 | Total |
|-----------------------------|--------------------------------|------|------|-------|------|------|------|-------|
| Revenue Sources | Fund | | | | | | | |
| SOA Grant Revenue-Direct | 441900 - ARDSA CIP Grant | - | - | 4,000 | - | - | - | 4,000 |
| Total | (in thousands) | - | - | 4,000 | - | - | - | 4,000 |

Reka Dr Southside Separated Pedestrian Facility and Storm Drain Replacement - Bragaw St to Pine St

Project ID PME09772 Department Project Management & Engineering

Project TypeImprovementStart DateNovember 2011LocationAssembly: Section 5, Seats H & I, 17-I:End DateOctober 2021

University, 19-J: Mountainview, Community: Russian Jack Park

Description

This project will construct a separated sidewalk along the south side of this collector street, serving students at Russian Jack Elementary School. The storm drain will also be replaced. A pavement overlay and traffic calming may also be included in the scope. The 2019 bond funding is for a 2019 construction start.

Comments

Design was funded with a state grant and is underway. Local road bonds are proposed for construction. Construction will improve pedestrian safety and address deteriorating pavement. In addition, Street Maintenance has determined that the storm drain pipe in Reka Drive is in a state of imminent collapse. One segment was already replaced in an emergency fix after a failure. The project is a high priority for Street Maintenance and also a priority for the neighborhood, the Community Council, the Anchorage School District, and the Traffic Department.

The grant funding may be used for planning, design, utility work, obtaining rights of way and easements, construction, and any work associated with the improvements described above or associated amenities.

| | | 2019 | 2020 | 2021 | 2022 | 2023 | 2024 | Total |
|--------------------|-------------------------------|-------|------|------|------|------|------|-------|
| Revenue Sources | Fund | | | | | | | |
| Bond Sale Proceeds | 441100 - ARDSA CIP Bond | 5,200 | - | - | - | - | - | 5,200 |
| Total (| (in thousands) | 5,200 | - | - | - | - | - | 5,200 |

Road and Storm Drain Improvements Annual Program

Project ID PME55110 Department Project Management & Engineering

Project Type Rehabilitation Start Date May 2004

Location Assembly: Areawide, HD 50: Anchorage End Date December 9999

Areawide, Community: Areawide

Description

This program funds road and drainage and replacement projects throughout Anchorage. Project priorities will be established by Street Maintenance, Traffic, and Project Management and Engineering, with input from elected officials and the public. Projects to be funded are primarily roads, but some trail rehab is also anticipated. Projects that may be funded include:

15th Ave - Minnesota to Gambell
Providence Dr
Klatt Rd/Southport Dr
Commercial Dr - 3rd Ave to Mountain View Dr
88th Ave - Abbott Rd to Lake Otis Pkwy
Lake Otis Pkwy - Abbott Rd to Huffman Rd
Caravelle Dr - Raspberry Rd to Jewel Lake Rd
Potter Valley Rd
Gilmore and Prosperity Estates Subd Area
11th Ave/12th Ave east of Valley St
Neighborhood streets Areawide as in the past.

Comments

Deteriorating pavement on Anchorage roads is increasing safety concerns and maintenance costs. Many of the local roads in Anchorage are showing their age and in many cases how poorly they were initially constructed. In most cases the deterioration to the road surface and underlying road base is attributed to drainage issues. This program allows the Municipality to preserve the useful life of the road base and avoid much more expensive full reconstruction projects.

This program was previously a 50/50 funding partnership with the State and construction has been completed on over 60 projects.

| | | 2019 | 2020 | 2021 | 2022 | 2023 | 2024 | Total |
|--------------------|-------------------------------|-------|-------|-------|-------|-------|-------|--------|
| Revenue Sources | Fund | | | | | | | |
| Bond Sale Proceeds | 441100 - ARDSA CIP Bond | 1,000 | 2,000 | 2,000 | 2,000 | 2,000 | 2,000 | 11,000 |
| Total (| (in thousands) | 1,000 | 2,000 | 2,000 | 2,000 | 2,000 | 2,000 | 11,000 |
| O & M Costs | | | | | | | | |
| Cntrtual Svcs Othr | | 15 | 15 | 15 | 15 | 15 | - | 75 |
| Total (| (in thousands) | 15 | 15 | 15 | 15 | 15 | - | 75 |

Rogers Park Elementary School Overpass Replacement

Project ID PW2014038 Department Project Management & Engineering

Project TypeReplacementStart DateOctober 2017LocationAssembly: Section 4, Seats F & G, 17-I:End DateOctober 2025

University, 18-I: Spenard, Community:

Rogers Park

Description

Replace the pedestrian overpass across East Northern Lights Boulevard near Rogers Park Elementary School.

Comments

The results of a recent study of the existing overpass recommended replacement. State grant funding is proposed since the overpass is in right-of-way owned by the State of Alaska.

The grant funding may be used for planning, design, utility relocation, easement acquisition, construction, and any activity related to the improvements mentioned above.

| | | 2019 | 2020 | 2021 | 2022 | 2023 | 2024 | Total |
|-----------------------------|--------------------------------|------|------|------|-------|------|------|-------|
| Revenue Sources | Fund | | | | | | | |
| SOA Grant Revenue-Direct | 441900 - ARDSA CIP Grant | - | - | - | 5,100 | - | - | 5,100 |
| Total | (in thousands) | - | - | - | 5,100 | - | - | 5,100 |

Senate District H Residential Pavement Rehabilitation

Project ID PW110975 Department Project Management & Engineering

Project TypeRehabilitationStart DateDecember 2012LocationAssembly: Section 2, Seats A & C,End DateOctober 9999

Assembly: Section 5, Seats H & I, 16-H: College Gate, Community: Northeast, Community: Russian Jack Park, Community: University Area, 15-H:

Elmendorf

Description

This project will fund pavement overlay, rehabilitation, and replacement projects throughout Senate District H. Some funding may also be used for drainage work as needed for the preservation of the roadway. Project priorities will be established by Street Maintenance, Traffic, and Project Management & Engineering, with input from elected officials and the public. Projects to be funded are primarily local roads, but some trail rehab is also anticipated.

Comments

This is a continuing program that began in 2012 with the top priority roads done last summer. State grant funding is proposed annually. Deteriorating pavement on Anchorage roads is increasing safety concerns and maintenance costs. Many of the local roads in Anchorage are showing their age and in many cases how poorly they were initially constructed. This program allows the Municipality to preserve the useful life of the road base and avoid much more expensive full reconstruction projects as well as improving the quality of life for residents.

The grant funding may be used for planning, design, utility work, obtaining rights of way and easements, construction, and any work associated with rehabilitating the streets in the Senate district and their amenities.

| | | 2019 | 2020 | 2021 | 2022 | 2023 | 2024 | Total |
|-----------------------------|--------------------------------|------|------|-------|-------|-------|-------|--------|
| Revenue Sources | Fund | | | | | | | |
| SOA Grant Revenue-Direct | 441900 - ARDSA CIP Grant | - | - | 3,000 | 3,000 | 3,000 | 3,000 | 12,000 |
| Total | (in thousands) | - | - | 3,000 | 3,000 | 3,000 | 3,000 | 12,000 |

Senate District I Residential Pavement Rehabilitation

Project ID PW110971 Department Project Management & Engineering

Project TypeRehabilitationStart DateDecember 2012

Location Assembly: Section 1, Seat B, Assembly: End Date October 9999

Section 3, Seats D & E, Assembly: Section 4, Seats F & G, 17-I: University, 18-I: Spenard, Community: Campbell Park, Community: Midtown, Community: North Star, Community: Russian Jack Park, Community: Rogers Park, Community: Turnagain, Community: Tudor Area, Community: University Area

Description

This project will fund pavement overlay, rehabilitation, and replacement projects throughout Senate District I. Some funding may also be used for drainage work as needed for the preservation of the roadway. Project priorities will be established by Street Maintenance, Traffic, and Project Management & Engineering, with input from elected officials and the public. Projects to be funded are primarily local roads, but some trail rehab is also anticipated.

Comments

This is a continuing program that began in 2012 with the top priority roads done last summer. State grant funding is proposed annually. Deteriorating pavement on Anchorage roads is increasing safety concerns and maintenance costs. Many of the local roads in Anchorage are showing their age and in many cases how poorly they were initially constructed. This program allows the Municipality to preserve the useful life of the road base and avoid much more expensive full reconstruction projects as well as improving the quality of life for residents.

The grant funding may be used for planning, design, utility work, obtaining rights of way and easements, construction, and any activity associated with upgrading the roadway and its amenities.

| | | 2019 | 2020 | 2021 | 2022 | 2023 | 2024 | Total |
|-----------------------------|--------------------------------|------|------|-------|-------|-------|-------|--------|
| Revenue Sources | Fund | | | | | | | _ |
| SOA Grant Revenue-Direct | 441900 - ARDSA CIP Grant | - | - | 3,000 | 3,000 | 3,000 | 3,000 | 12,000 |
| Total | (in thousands) | - | - | 3,000 | 3,000 | 3,000 | 3,000 | 12,000 |

October 9999

Senate District J Residential Pavement Rehabilitation

End Date

Project ID PW110972 Department Project Management & Engineering

Project TypeRehabilitationStart DateDecember 2012

Section 4, Seats F & G, Assembly: Section 5, Seats H & I, 19-J: Mountainview. 20-J: Downtown

Anchorage, Community: Airport Heights, Community: Downtown, Community: Fairview, Community: Government Hill, Community: Mountain View, Community: Russian Jack Park, Community: South

Assembly: Section 1, Seat B, Assembly:

Addition

Description

Location

This project will fund pavement overlay, rehabilitation, and replacement projects throughout Senate District J. Some funding may also be used for drainage work as needed for the preservation of the roadway. Project priorities will be established by Street Maintenance, Traffic, and Project Management & Engineering, with input from elected officials and the public. Projects to be funded are primarily local roads, but some trail rehab is also anticipated.

Comments

This is a continuing program that began in 2012 with the top priority roads done last summer. State grant funding is proposed annually. Deteriorating pavement on Anchorage roads is increasing safety concerns and maintenance costs. Many of the local roads in Anchorage are showing their age and in many cases how poorly they were initially constructed. This program allows the Municipality to preserve the useful life of the road base and avoid much more expensive full reconstruction projects as well as improving the quality of life for residents.

The grant funding may be used for planning, design, utility work, obtaining rights of way and easements, construction, and any activity associated with upgrading the roadway and its amenities.

| | | 2019 | 2020 | 2021 | 2022 | 2023 | 2024 | Total |
|-----------------------------|--------------------------------|------|------|-------|-------|-------|-------|--------|
| Revenue Sources | Fund | | | | | | | |
| SOA Grant Revenue-Direct | 441900 - ARDSA CIP Grant | - | - | 3,000 | 3,000 | 3,000 | 3,000 | 12,000 |
| Total | (in thousands) | - | - | 3,000 | 3,000 | 3,000 | 3,000 | 12,000 |

Senate District K Residential Pavement Rehabilitation

Project ID PW110973 Department Project Management & Engineering

Project TypeRehabilitationStart DateAugust 2013LocationAssembly: Section 3, Seats D & E, 21-K:End DateOctober 9999

West Anchorage, 22-K: Sand Lake, Community: Sand Lake, Community: Spenard, Community: Turnagain

Description

This project will fund pavement overlay, rehabilitation, and replacement projects throughout Senate District K. Some funding may also be used for drainage work as needed for the preservation of the roadway. Project priorities will be established by Street Maintenance, Traffic, and Project Management & Engineering, with input from elected officials and the public. Projects to be funded are primarily local roads, but some trail rehab is also anticipated. 51st Avenue between A Street and Cordova Street is one of the roads that will be resurfaced if sufficient funding is appropriated.

Comments

This is a continuing program that began in 2012 with the top priority roads done last summer. State grant funding is proposed annually. Deteriorating pavement on Anchorage roads is increasing safety concerns and maintenance costs. Many of the local roads in Anchorage are showing their age and in many cases how poorly they were initially constructed. This program allows the Municipality to preserve the useful life of the road base and avoid much more expensive full reconstruction projects as well as improving the quality of life for residents.

The grant funding may be used for planning, design, utility work, obtaining rights of way and easements, construction, and any work associated with rehabilitating the streets in the Senate district and their amenities.

| Version | 2019 | Approved |
|---------|------|----------|
|---------|------|----------|

| | | 2019 | 2020 | 2021 | 2022 | 2023 | 2024 | Total |
|-----------------------------|--------------------------------|------|------|-------|-------|-------|-------|--------|
| Revenue Sources | Fund | | | | | | | |
| SOA Grant Revenue-Direct | 441900 - ARDSA CIP Grant | - | - | 3,000 | 3,000 | 3,000 | 3,000 | 12,000 |
| Total | (in thousands) | - | - | 3,000 | 3,000 | 3,000 | 3,000 | 12,000 |

Senate District L Residential Pavement Rehabilitation

Project ID PW110974 Department Project Management & Engineering

Project TypeRehabilitationStart DateDecember 2012LocationAssembly: Section 3, Seats D & E,End DateOctober 9999

Assembly: Section 4, Seats F & G, Assembly: Section 6, Seats J & K, 23-L: Taku, 24-L: Oceanview, Community: Bayshore/Klatt, Community: Midtown, Community: Old Seward/Oceanview, Community: Spenard, Community:

Taku/Campbell

Description

This project will fund pavement overlay, rehabilitation, and replacement projects throughout Senate District L. Some funding may also be used for drainage work as needed for the preservation of the roadway. Project priorities will be established by Street Maintenance, Traffic, and Project Management & Engineering, with input from elected officials and the public. Projects to be funded are primarily local roads, but some trail rehab is also anticipated.

Comments

This is a continuing program that began in 2012 with the top priority roads done last summer. State grant funding is proposed annually. Deteriorating pavement on Anchorage roads is increasing safety concerns and maintenance costs. Many of the local roads in Anchorage are showing their age and in many cases how poorly they were initially constructed. This program allows the Municipality to preserve the useful life of the road base and avoid much more expensive full reconstruction projects as well as improving the quality of life for residents.

The grant funding may be used for planning, design, utility work, obtaining rights of way and easements, construction, and any work associated with rehabilitating the streets in the Senate district and their amenities.

| | | 2019 | 2020 | 2021 | 2022 | 2023 | 2024 | Total |
|-----------------------------|--------------------------------|------|------|-------|-------|-------|-------|--------|
| Revenue Sources | Fund | | | | | | | |
| SOA Grant Revenue-Direct | 441900 - ARDSA CIP Grant | - | - | 3,000 | 3,000 | 3,000 | 3,000 | 12,000 |
| Total | (in thousands) | - | - | 3,000 | 3,000 | 3,000 | 3,000 | 12,000 |

October 9999

Senate District M Residential Pavement Rehabilitation

End Date

Project ID PW110970 Department Project Management & Engineering

Project TypeRehabilitationStart DateDecember 2012

Assembly: Section 6, Seats J & K, 25-M: Abbott, 26-M: Huffman, Community: Abbott Loop, Community: Campbell Park, Community: Huffman/O'Malley,

Assembly: Section 4, Seats F & G,

Community: Mid-Hillside

Description

Location

This project will fund pavement overlay, rehabilitation, and replacement projects throughout Senate District M. Some funding may also be used for drainage work as needed for the preservation of the roadway. Project priorities will be established by Street Maintenance, Traffic, and Project Management & Engineering, with input from elected officials and the public. Projects to be funded are primarily local roads, but some trail rehab is also anticipated.

Comments

This is a continuing program that began in 2012 with the top priority roads done last summer. State grant funding is proposed annually. Deteriorating pavement on Anchorage roads is increasing safety concerns and maintenance costs. Many of the local roads in Anchorage are showing their age and in many cases how poorly they were initially constructed. This program allows the Municipality to preserve the useful life of the road base and avoid much more expensive full reconstruction projects as well as improving the quality of life for residents.

The grant funding may be used for planning, design, utility work, obtaining rights of way and easements, construction, and any activity associated with upgrading the roadway and its amenities.

| | | 2019 | 2020 | 2021 | 2022 | 2023 | 2024 | Total |
|-----------------------------|--------------------------------|------|------|-------|-------|-------|-------|--------|
| Revenue Sources | Fund | | | , | | | | |
| SOA Grant Revenue-Direct | 441900 - ARDSA CIP Grant | - | - | 3,000 | 3,000 | 3,000 | 3,000 | 12,000 |
| Total | (in thousands) | - | - | 3,000 | 3,000 | 3,000 | 3,000 | 12,000 |

Silver Spruce Dr Area Drainage

Project ID PME2018010 Department Project Management & Engineering

Project Type Improvement Start Date July 2020

Location Assembly: Section 6, Seats J & K, 26-M: **End Date** October 2022 Huffman, Community: Huffman/O'Malley

Description

Construct drainage improvements in the vicinity of Silver Spruce Drive.

Comments

This project is a high priority for Street Maintenance.

| | | 2019 | 2020 | 2021 | 2022 | 2023 | 2024 | Total |
|--------------------|-------------------------------|------|------|------|------|------|------|-------|
| Revenue Sources | Fund | | | | | | | |
| Bond Sale Proceeds | 441100 - ARDSA CIP Bond | - | 50 | - | - | - | - | 50 |
| Total (| (in thousands) | - | 50 | - | - | - | - | 50 |

Small Boat Harbor Access Rd Upgrade - Ship Creek to Small Boat Harbor

Project ID PME05771 Department Project Management & Engineering

Project TypeUpgradeStart DateOctober 2021LocationAssembly: Section 1, Seat B, 20-J:End DateOctober 2026

Downtown Anchorage, Community:

Government Hill

Description

This project will upgrade the access road to the small boat harbor. Improvements are expected to include pavement, drainage improvements, street lighting, sidewalks and/or trails, and landscaping.

Comments

This project has not started. Project funding is proposed as a partnership of state grants and local road bonds. Construction is anticipated in 2021 or 2022 depending on the availability of funding. This roadway has never been constructed to current standards and it serves a public facility. This project is a high priority for the Government Hill Community Council.

The grant funding may be used for planning, design, utility work, obtaining rights of way and easements, construction, and any work associated with the improvements described above or associated amenities.

Ranked as the #1 priority of the Government Hill Community Council for 2019. Ranked as the #3 priority of the Downtown Community Council for 2019.

| | | 2019 | 2020 | 2021 | 2022 | 2023 | 2024 | Total |
|-----------------------------|--------------------------------|------|------|-------|------|------|------|-------|
| Revenue Sources | Fund | | | | | | | |
| SOA Grant Revenue-Direct | 441900 - ARDSA CIP Grant | - | - | 1,000 | - | - | - | 1,000 |
| Total | (in thousands) | - | - | 1,000 | - | - | - | 1,000 |

Sound Barrier/Retaining Wall Replacement

Project ID PW2014031 Department Project Management & Engineering

Project Type Replacement Start Date May 2019

Location Assembly: Areawide, HD-SD: End Date December 9999

Community-wide, Community: ARDSA

Councils

Description

Identify the sound barriers and retaining walls in Anchorage Roads & Drainage Service Area (ARDSA) that need to be replaced immediately and replace them.

Comments

The project has not started. This will be an annual bond funded program.

As the Municipalities' infrastructure ages, this funding will allow Street Maintenance to be proactive and replace the structures that have deteriorated to the point that routine maintenance is no longer effective. This program is a priority for Street Maintenance.

| | | 2019 | 2020 | 2021 | 2022 | 2023 | 2024 | Total |
|--------------------|-------------------------------|------|------|------|------|------|------|-------|
| Revenue Sources | Fund | | | | | | | |
| Bond Sale Proceeds | 441100 - ARDSA CIP Bond | 250 | 250 | 250 | 250 | 250 | 250 | 1,500 |
| Total (| (in thousands) | 250 | 250 | 250 | 250 | 250 | 250 | 1,500 |

South Addition Sidewalk Rehab

Project ID PW2014040 Department Project Management & Engineering

Project TypeRehabilitationStart DateOctober 2021LocationAssembly: Section 1, Seat B, 20-J:End DateOctober 2025

Downtown Anchorage, Community:

South Addition

Description

This project will reconstruct deteriorated sidewalks in the South Addition Community Council area.

Comments

The project has not started. State grant funding is proposed. Sidewalks in the South Addition Community Council area are deteriorating. The project is a priority for the South Addition Community Council.

The grant funding may be used for planning, design, utility relocation, easement acquisition, construction, and any activity related to the improvements mentioned above.

Ranked as the #2 priority of the South Addition Community Council for 2019.

| | | 2019 | 2020 | 2021 | 2022 | 2023 | 2024 | Total |
|-----------------------------|--------------------------------|------|------|------|------|------|------|-------|
| Revenue Sources | Fund | | | | | | | |
| SOA Grant Revenue-Direct | 441900 - ARDSA CIP Grant | - | - | 500 | - | - | - | 500 |
| Total | (in thousands) | - | - | 500 | - | - | - | 500 |

Spenard Area Railroad Crossing Pedestrian Safety Improvements

Project ID PW2012032 Department Project Management & Engineering

Project TypeImprovementStart DateOctober 2021LocationAssembly: Section 3, Seats D & E, 18-I:End DateDecember 2025

Spenard, 23-L: Taku, Community:

Spenard

Description

This project would study the pedestrian crossings of the Alaska Railroad (ARR) in the Spenard area and then make recommendations for safety improvements. Future funding would be pursued to implement the results of the study.

Comments

This project has not started. State grant funding is proposed.

This need has been identified by the Spenard Community Council.

The grant funding may be used for planning, design, utility work, obtaining rights of way and easements, and any activity associated with studying or constructing these safety improvements.

Ranked as the #9 priority of the Spenard Community Council for 2019.

| | | 2019 | 2020 | 2021 | 2022 | 2023 | 2024 | Total |
|-----------------------------|--------------------------------|------|------|------|------|------|------|-------|
| Revenue Sources | Fund | | | | | | , | |
| SOA Grant Revenue-Direct | 441900 - ARDSA CIP Grant | - | - | 100 | - | - | - | 100 |
| Total | (in thousands) | - | - | 100 | - | - | - | 100 |

Sperstad Subdivision Area Road Reconstruction

Project ID PW110984 Department Project Management & Engineering

Project TypeReconstructionStart DateJune 2020LocationAssembly: Section 3, Seats D & E, 22-K:End DateOctober 2026

Sand Lake, Community: Taku/Campbell

Description

This project will reconstruct 57th and 58th Avenues in Sperstad Subdivision. Improvements are expected to include construction of a new road base, installation of a storm drain system, upgraded street lighting, landscaping, and pedestrian facilities if warranted.

Comments

This project has not started. Bond funding is proposed for design and construction.

The 2017 Governmental Accounting Standards Board (GASB) road survey rated these roads as the worst possible Condition F. These roads are also a priority for Street Maintenance. The road surface is deteriorating with major frost heaves and curb jacking. This project is a priority for the neighborhood.

The grant funding may be used for planning, design, utility work, obtaining rights of way and easements, construction, and any work associated with the improvements described above or associated amenities.

| | | 2019 | 2020 | 2021 | 2022 | 2023 | 2024 | Total |
|--------------------|-------------------------------|------|------|------|-------|------|------|-------|
| Revenue Sources | Fund | | | | | | | |
| Bond Sale Proceeds | 441100 - ARDSA CIP Bond | - | 750 | - | 3,500 | - | - | 4,250 |
| Total (| (in thousands) | - | 750 | - | 3,500 | - | - | 4,250 |

Spinnaker Dr Area Storm Drain Improvements

Project ID PW2014006 Department Project Management & Engineering

Project Type Replacement **Start Date** May 2015

Location Assembly: Section 6, Seats J & K, **End Date** October 2023

Community: Huffman/O'Malley, 28-N:

South

Description

Replace or slip line the existing storm drain pipe in a portion of Spinnaker Drive, repair curb as needed, and resurface roadway where needed.

Comments

Design was funded with local bonds and is underway. Bond funding is proposed for construction. Water in crawl spaces has adversely impacted property owners along Spinnaker Drive. The project is a high priority for Street Maintenance.

| | | 2019 | 2020 | 2021 | 2022 | 2023 | 2024 | Total |
|--------------------|-------------------------------|------|------|------|-------|------|------|-------|
| Revenue Sources | Fund | | | | | | | |
| Bond Sale Proceeds | 441100 - ARDSA CIP Bond | - | - | - | 1,100 | - | - | 1,100 |
| Total (| (in thousands) | - | - | - | 1,100 | - | - | 1,100 |

Spruce St Upgrade/Extension - Dowling Rd to 68th Ave

Project ID PME08008 Department Project Management & Engineering

Project Type Extension **Start Date** May 2008

Location Assembly: Section 4, Seats F & G, 25- **End Date** October 2023 M: Abbott, Community: Abbott Loop

Description

This project will upgrade and complete a new north/south collector street connection between Dowling Road and 68th Avenue. Improvements are expected to include a new road base, curbs, pavement, storm drains, pedestrian facilities, street lighting, and landscaping. Partial design funding was funded with 2008 road bonds.

Comments

Design is underway. Construction funding is proposed with local road bonds. Construction is anticipated in 2022 depending on the availability of funding. This project is a high priority for the Abbott Loop Community Council.

This collector street is not constructed to urban standards, and the segment north of 64th Avenue does not exist. This connection will improve traffic circulation in the Lake Otis corridor.

Ranked as the #9 priority of the Abbott Loop Community Council for 2019.

| | | 2019 | 2020 | 2021 | 2022 | 2023 | 2024 | Total |
|--------------------|-------------------------------|------|------|-------|-------|------|------|-------|
| Revenue Sources | Fund | | | | | | | |
| Bond Sale Proceeds | 441100 - ARDSA CIP Bond | - | - | 5,000 | 4,900 | - | - | 9,900 |
| Total (| (in thousands) | - | - | 5,000 | 4,900 | - | - | 9,900 |

Stairway Replacement - Saturday Market to ARR Depot

Project ID PW2014039 Department Project Management & Engineering

Project TypeReplacementStart DateOctober 2021LocationAssembly: Section 1, Seat B, 20-J:End DateOctober 2025

Downtown Anchorage, Community:

Downtown

Description

Construct a new stairway on the slope linking the Saturday Market with the Alaska Railroad (ARR) Depot including lighting.

Comments

The project has not started. State grant funding is proposed. The stairway has deteriorated to the point that safety may be impacted. The chemicals used to keep the stairs ice-free corrode the railings.

The grant funding may be used for planning, design, utility relocation, easement acquisition, construction, and any activity related to the improvements mentioned above.

| | | 2019 | 2020 | 2021 | 2022 | 2023 | 2024 | Total |
|-----------------------------|--------------------------------|------|------|------|------|------|------|-------|
| Revenue Sources | Fund | | | | | | | |
| SOA Grant Revenue-Direct | 441900 - ARDSA CIP Grant | - | - | 350 | - | - | - | 350 |
| Total | (in thousands) | - | - | 350 | - | - | - | 350 |

Storm Drain Condition Assessment and Rehabilitation Program

Project ID PW2012020 Department **Project Management & Engineering**

Project Type Rehabilitation **Start Date** May 2012

Assembly: Areawide, HD-SD: Location **End Date** December 2099

Community-wide, Community: ARDSA

Councils

Description

This program will investigate/assess the condition of the Anchorage Roads and Drainage Service Area (ARDSA) storm drain systems and rehabilitate those system segments as the needs are identified and prioritized.

Comments

This is an annual program with bond funding anticipated.

This goal will be accomplished by evaluating the degree of degradation and functionality in our existing storm drain systems through Closed Circuit Television (CCTV) videoing augmented and by field inspecting segments of pipe. The primary focus of this project will be to concentrate on metal pipes and sections with suspect corrosion, flooding and drainage issues. Inherent with any of these investigative techniques, it may be incumbent upon the investigative staff to complete a condition survey, which may require the cleaning and or vactoring of debris that covers the bottom of the storm drain pipe. Emergency rehabilitation will be completed on segments that have or are near failure. Other sections will be prioritized to be included in a future capital improvement program.

There are approximately 2.213.000 linear feet of underground storm drain pipe in the ARDSA. Metal pipe was primarily used prior 1990 and in some instances developers were creative and even used substitutes such as metal barrels/55 gallon drums laid end to end to divert or convey storm water from their properties. Much of the storm drain pipe that Anchorage has in the ground today is now deteriorated to the extent that in some instances it has completely vanished. Obviously these system failures impact the public in many ways. Primary impacts include health & safety consequences and property damage through flooding.

Community councils offered the following rankings of this project for 2019:

Abbott Loop: #6 Bavshore/Klatt: #9 Downtown: #5 Fairview: #25 Government Hill: #4 Mountain View: #8

Old Seward/Oceanview: #9

Rogers Park: #10 Scenic Foothills: #5 South Addition: #10 Spenard: #11 Turnagain: #17 University Area: #15

| | | 2019 | 2020 | 2021 | 2022 | 2023 | 2024 | Total |
|--------------------|-------------------------------|-------|-------|-------|-------|-------|-------|-------|
| Revenue Sources | Fund | | | | | | | |
| Bond Sale Proceeds | 441100 - ARDSA CIP Bond | 1,000 | 1,000 | 1,000 | 1,000 | 1,000 | 1,000 | 6,000 |
| Total (| (in thousands) | 1,000 | 1,000 | 1,000 | 1,000 | 1,000 | 1,000 | 6,000 |

Tall Spruce/Whitehall/Crawford/Terry Resurfacing

Project ID PME2016004 Department Project Management & Engineering

Project TypeRehabilitationStart DateJune 2019LocationAssembly: Section 3, Seats D & E, 21-K:End DateOctober 2021

West Anchorage, Community: Sand

Lake

Description

Resurface these streets by rotomilling, overlaying, or reclaiming. Portions of the roads may be re-shaped to establish drainage flows.

Comments

The surface of these streets are experiencing pot holing, cracking, and deterioration especially along the edges. The project is a high priority for Street Maintenance and neighborhood residents.

The project has not started. 2019 bond funding is proposed for construction.

| | | 2019 | 2020 | 2021 | 2022 | 2023 | 2024 | Total |
|--------------------|-------------------------------|------|------|------|------|------|------|-------|
| Revenue Sources | Fund | | | | | | | |
| Bond Sale Proceeds | 441100 - ARDSA CIP Bond | 300 | - | - | - | - | - | 300 |
| Total (| (in thousands) | 300 | - | - | - | - | _ | 300 |

Tudor Centre Dr/Diplomacy Dr Area Resurfacing

Project ID PME2016005 Department Project Management & Engineering

Project TypeRehabilitationStart DateMay 2017LocationAssembly: Section 5, Seats H & I, 17-I:End DateOctober 2021

University, Community: University Area

Description

Resurface these roads by rotomilling, reclaiming, or overlaying. Bring all pedestrian facilities into Americans with Disabilities Act (ADA) compliance.

Comments

Design is underway. 2019 construction anticipated.

These roads require an enormous amount of time for maintenance. They are plagued by pot holes that demand constant attention. The roads were rated Condition F in the 2014 Governmental Accounting Standards Board (GASB) road survey. These roads serve a major public facility, the Anchorage Native Medical Center (ANMC) medical complex.

Ranked as the #12 priority of the University Area Community Council for 2019.

| | | 2019 | 2020 | 2021 | 2022 | 2023 | 2024 | Total |
|--------------------|-------------------------------|-------|------|------|------|------|------|-------|
| Revenue Sources | Fund | | | | | | | |
| Bond Sale Proceeds | 441100 - ARDSA CIP Bond | 2,500 | - | - | - | - | - | 2,500 |
| Total (| (in thousands) | 2,500 | - | - | - | - | - | 2,500 |

Turnagain St Upgrade - Northern Lights Blvd to 35th Ave

Project ID PME77005 Department Project Management & Engineering

Project TypeUpgradeStart DateApril 2011LocationAssembly: Section 3, Seats D & E, 21-K:End DateOctober 2028

West Anchorage, Community: Turnagain

Description

This project will upgrade a local to urban standards. Improvements are expected to include a new road base, pavement, curbs, pedestrian facilities, storm drains, street lighting, and traffic calming. The actual scope will be developed in the design phase which will include substantial public involvement.

Comments

A 2010 state grant funded a concept report with some initial public involvement. Bond funds have provided for a design start. Bond funding is proposed for right of way acquisition and construction. The project is a high priority for the Turnagain Community Council. This local road is a narrow, strip-paved street with inadequate pedestrian, lighting, and drainage.

The grant funding may be used for planning, design, utility work, obtaining rights of way and easements, construction, and any work associated with the improvements described above or associated amenities.

Ranked as the #2 priority for the Turnagain Community Council for 2019.

| | | 2019 | 2020 | 2021 | 2022 | 2023 | 2024 | Total |
|--------------------|-------------------------------|------|------|------|------|------|-------|-------|
| Revenue Sources | Fund | | | | | | | |
| Bond Sale Proceeds | 441100 - ARDSA CIP Bond | - | - | - | - | - | 2,000 | 2,000 |
| Total (| (in thousands) | - | - | - | - | - | 2,000 | 2,000 |

Voyles Blvd Safety Trail - South Peters Creek Exit to Homestead Rd

Project ID PW2015004 Department Project Management & Engineering

Project TypeNewStart DateOctober 2021Location12-F: Chugiak/Gateway, 14-G: EagleEnd DateOctober 2025

River/Chugach State Park, Community: Birchwood, Community: CBERRRSA Road Board, Community: Chugiak, Community: Eagle River, Community:

Eagle River Valley

Description

This project will construct a pedestrian facility to connect the existing sidewalk at the Glenn Highway to Homestead Drive.

Comments

The project has not started. State grant funding is proposed. The project is a priority for the Chugiak Community Council.

Ranked as the #3 priority of the Chugiak Community Council for 2019.

| | | 2019 | 2020 | 2021 | 2022 | 2023 | 2024 | Total |
|-----------------------------|-----------------------------------|------|------|------|------|------|------|-------|
| Revenue Sources | Fund | | | | | | | |
| SOA Grant Revenue-Direct | 419900 - CBERRRSA CIP Grant | - | - | 500 | - | - | - | 500 |
| Total | (in thousands) | - | - | 500 | - | - | - | 500 |

W 13th Ave Retaining Wall Replacement at R St

Project ID PW2012039 Department Project Management & Engineering

Project TypeReplacementStart DateOctober 2021LocationAssembly: Section 1, Seat B, 20-J:End DateOctober 2025

Downtown Anchorage, Community:

South Addition

Description

Replace the existing retaining wall.

Comments

The project has not started. State grant funding is proposed. The retaining wall is beginning to collapse. When it does, the sidewalk will slide downhill and the adjoining street will also be impacted.

The grant funding may be used for planning, design, utility work, obtaining rights of way and easements, construction, and any activity associated with replacing the retaining wall and related impacts to the sidewalk and roadway.

Ranked as the #5 priority of the South Addition Community Council for 2019.

| | | 2019 | 2020 | 2021 | 2022 | 2023 | 2024 | Total |
|-----------------------------|--------------------------------|------|------|------|------|------|------|-------|
| Revenue Sources | Fund | | | | | | | |
| SOA Grant Revenue-Direct | 441900 - ARDSA CIP Grant | - | - | 50 | 250 | - | - | 300 |
| Total | (in thousands) | - | - | 50 | 250 | - | - | 300 |

W 32nd and E 33rd Ave Upgrades - Arctic Blvd to Old Seward Hwy

Project ID PME2017002 Department Project Management & Engineering

Project TypeUpgradeStart DateMarch 2017LocationAssembly: Section 4, Seats F & G, 18-I:End DateOctober 2027

Spenard, Community: Midtown

Description

The project will upgrade this midtown collector to a safer and more pedestrian/bicycle friendly corridor while maintaining its functionality of a collector in moving vehicular traffic. Improvements are expected to include a new road base or resurfacing, installing or repairing storm drain as needed, making pedestrian facilities Americans with Disabilities Act (ADA) compliant and extending where warranted, upgrading lighting to current standards, installing transit facilities, adding traffic calming and landscaping appropriate for the usage.

Comments

Design study is underway. Bond funding is proposed for right of way acquisition and construction.

| | | 2019 | 2020 | 2021 | 2022 | 2023 | 2024 | Total |
|--------------------|-------------------------------|------|-------|-------|-------|-------|------|--------|
| Revenue Sources | Fund | | | | | | | |
| Bond Sale Proceeds | 441100 - ARDSA CIP Bond | - | 2,000 | 4,000 | 4,000 | 4,000 | - | 14,000 |
| Total (| (in thousands) | - | 2,000 | 4,000 | 4,000 | 4,000 | - | 14,000 |

W Dimond Blvd Upgrade Phase II - Jodhpur Rd to Westpark Dr

Project ID PME05005 Department Project Management & Engineering

Project Type Upgrade Start Date May 2005

Location Assembly: Section 3, Seats D & E, 21-K: End Date October 2026

West Anchorage, 22-K: Sand Lake,

Community: Sand Lake

Description

This project will upgrade a collector to urban standards. Improvements are expected to include pavement, curbs, pedestrian facilities, street lighting, storm drains, and landscaping.

Comments

Public involvement with area residents is underway to determine a more exact project scope. This road is not constructed to urban standards regarding drainage, road width, curbs, pedestrian facilities, and street lighting. The road is too narrow for its increased usage and has no shoulders creating a safety hazard with non-motorized users. In addition, the pavement is deteriorating. Phase I from Westpark Drive to Sand Lake Road has bid and construction was completed in 2017.

The grant funding may be used for planning, design, utility work, obtaining rights of way and easements, construction, and any work associated with upgrading the roadway and its amenities.

| | | 2019 | 2020 | 2021 | 2022 | 2023 | 2024 | Total |
|-----------------------------|--------------------------------|------|------|-------|------|-------|------|-------|
| Revenue Sources | Fund | | | | | | | |
| SOA Grant Revenue-Direct | 441900 - ARDSA CIP Grant | - | - | 1,500 | - | 7,000 | - | 8,500 |
| Total | (in thousands) | - | - | 1,500 | - | 7,000 | - | 8,500 |

Waldron/Alpenhorn Surface Rehab - Brayton Dr to Lake Otis Pkwy

Project ID PW2014025 Department Project Management & Engineering

Project TypeRehabilitationStart DateOctober 2020LocationAssembly: Section 4, Seats F & G, 17-I:End DateOctober 2023

University, Community: Campbell Park

Description

Resurface this collector connection from Brayton Drive to Lake Otis Parkway. Repair curbs and sidewalks as needed. Bring all pedestrian facilities into Americans with Disabilities Act (ADA) compliance.

Comments

The project has not started. Project funding is proposed with local road bonds. Portions of this collector route rated as Condition F in the 2014 Governmental Accounting Standards Board (GASB) road survey. The project is a priority for the Street Maintenance Department.

| | | 2019 | 2020 | 2021 | 2022 | 2023 | 2024 | Total |
|--------------------|-------------------------------|------|------|-------|------|------|------|-------|
| Revenue Sources | Fund | | | | | | | |
| Bond Sale Proceeds | 441100 - ARDSA CIP Bond | - | 400 | 1,600 | - | - | - | 2,000 |
| Total (| (in thousands) | - | 400 | 1,600 | - | - | - | 2,000 |

Wentworth St Surface Rehab - Northwestern Ave to South End

Project ID PW2014026 Department Project Management & Engineering

Project TypeRehabilitationStart DateOctober 2022LocationAssembly: Section 4, Seats F & G, 17-I:End DateOctober 2024

University, Community: Rogers Park

Description

Resurface the full length of Wentworth Street and make concrete repairs to curbs and sidewalks as needed.

Comments

The project has not started. State grant funding is proposed. The project is a priority to the Rogers Park Community Council.

The grant funding may be used for planning, design, utility relocation, easement acquisition, construction, and any activity associated with the improvements described above.

Ranked as the #4 priority of the Rogers Park Community Council for 2019.

| | | 2019 | 2020 | 2021 | 2022 | 2023 | 2024 | Total |
|-----------------------------|--------------------------------|------|------|------|------|------|------|-------|
| Revenue Sources | Fund | | | | | | | |
| SOA Grant Revenue-Direct | 441900 - ARDSA CIP Grant | - | - | - | 250 | - | - | 250 |
| Total | (in thousands) | - | - | - | 250 | - | - | 250 |

Whitney Dr Upgrade - North C St to Post Rd

Project ID PW2013018 Department Project Management & Engineering

Project Type Upgrade **Start Date** October 2022 Location Assembly: Section 1, Seat B, 20-J: **End Date** October 2026

Downtown Anchorage, Community:

Government Hill

Description

Upgrade the road to current standards. Improvements are expected to include rebuilding the road base, new pavement, storm drains, curb and gutter, pedestrian facilities, street lighting, and landscaping.

Comments

The project has not started. Bondfunding is proposed for design and construction.

The project is a priority for the Government Hill Community Council.

Ranked as the #5 priority of the Government Hill Community Council for 2019.

| | | 2019 | 2020 | 2021 | 2022 | 2023 | 2024 | Total |
|----------------------|-------------------------------|------|------|------|------|-------|-------|--------|
| Revenue Sources | Fund | | | | | | | |
| Bond Sale Proceeds | 441100 - ARDSA CIP Bond | - | - | - | 750 | 2,250 | 9,000 | 12,000 |
| Total (in thousands) | | - | - | _ | 750 | 2,250 | 9,000 | 12,000 |

Wright St at E Tudor Rd Pedestrian Safety

Project ID PW2012065 Department Project Management & Engineering

Project TypeImprovementStart DateOctober 2021LocationAssembly: Section 4, Seats F & G, 17-I:End DateOctober 2025

University, Community: Campbell Park,

Community: University Area

Description

This project will study the alternatives for improving pedestrian safety near the Wright Street intersection with Tudor Road. The study will recommend alternatives for a pedestrian crossing that will enhance safety.

Comments

There are no pedestrian crossings on Tudor Road between Lake Otis Parkway and Piper Street. Many pedestrians cross in the vicinity of Wright Street, which has led to fatal consequences.

The grant funding may be used for planning, study, design, easement acquisition, construction, or any other activity related to the study and construction of pedestrian safety improvements at the Tudor Road and Wright Street intersection.

Ranked as the #4 priority of the University Area Community Council for 2019.

| | | 2019 | 2020 | 2021 | 2022 | 2023 | 2024 | Total |
|-----------------------------|--------------------------------|------|------|------|------|------|------|-------|
| Revenue Sources | Fund | | | | | | | |
| SOA Grant Revenue-Direct | 441900 - ARDSA CIP Grant | - | - | 200 | - | 400 | - | 600 |
| Total | (in thousands) | - | - | 200 | - | 400 | - | 600 |

2019 Capital Improvement Budget Public Transportation Department (in thousands)

| Projects | | Bonds | State | Federal | Other | Total |
|---------------------------------------|-------|-------|-------|---------|-------|--------|
| Bus Stop Improvements | | 76 | - | 380 | - | 456 |
| Bus Storage Roof Repair | | - | - | 1,250 | - | 1,250 |
| C St and 7th Ave Bus Stop Improvement | | 200 | - | 1,000 | - | 1,200 |
| Capital Vehicle Maintenance | | 40 | - | 200 | - | 240 |
| ITS/Automated Operating Systems | | 400 | - | 2,000 | - | 2,400 |
| Support Equipment | | 40 | - | 200 | - | 240 |
| Transit Facility Rehab/Upgrades | | 390 | - | 2,000 | - | 2,390 |
| Transit Fleet Vehicle Replacement | | 360 | - | 1,715 | - | 2,075 |
| | Total | 1,506 | - | 8,745 | - | 10,251 |

2019 - 2024 Capital Improvement Program Public Transportation Department

(in thousands)

| Projects | Year | Bonds | State | Federal | Other | Total |
|---------------------------------------|-------|-------|-------|---------|-------|--------|
| Transit Improvements/Facilities | | | | | | |
| Bus Stop Improvements | 2019 | 76 | - | 380 | - | 456 |
| | 2020 | 98 | - | 487 | - | 585 |
| | 2021 | 42 | - | 210 | - | 252 |
| | 2022 | 92 | - | 460 | - | 552 |
| | 2023 | 92 | - | 460 | - | 552 |
| | 2024 | 92 | - | 460 | - | 552 |
| | | 492 | - | 2,457 | - | 2,949 |
| Bus Storage Roof Repair | 2019 | - | - | 1,250 | - | 1,250 |
| C St and 7th Ave Bus Stop Improvement | 2019 | 200 | - | 1,000 | - | 1,200 |
| ITS/Automated Operating Systems | 2019 | 400 | - | 2,000 | - | 2,400 |
| | 2020 | 340 | - | 1,700 | - | 2,040 |
| | 2021 | 44 | - | 222 | - | 266 |
| | 2022 | 40 | - | 200 | - | 240 |
| | 2023 | 40 | - | 200 | - | 240 |
| | 2024 | 40 | - | 200 | - | 240 |
| | _ | 904 | - | 4,522 | - | 5,426 |
| Transit Facility Rehab/Upgrades | 2019 | 390 | - | 2,000 | - | 2,390 |
| | 2020 | 200 | - | 1,000 | - | 1,200 |
| | | 590 | - | 3,000 | - | 3,590 |
| Transit Vehicles and Upgrades | | | | | | |
| Capital Vehicle Maintenance | 2019 | 40 | - | 200 | - | 240 |
| Support Equipment | 2019 | 40 | - | 200 | - | 240 |
| | 2020 | 40 | - | 200 | - | 240 |
| | 2021 | 40 | - | 200 | - | 240 |
| | 2022 | 40 | - | 200 | - | 240 |
| | 2023 | 40 | - | 200 | - | 240 |
| | 2024 | 40 | - | 200 | - | 240 |
| | | 240 | - | 1,200 | - | 1,440 |
| Transit Fleet Vehicle Replacement | 2019 | 360 | - | 1,715 | - | 2,075 |
| | 2020 | 20 | - | 200 | - | 220 |
| | 2021 | 247 | - | 1,232 | - | 1,479 |
| | 2022 | 40 | - | 200 | - | 240 |
| | 2023 | 40 | - | 200 | - | 240 |
| | 2024 | 40 | - | 200 | - | 240 |
| | _ | 747 | - | 3,747 | - | 4,494 |
| | Total | 3,213 | - | 17,376 | - | 20,589 |

Bus Stop Improvements

Project ID PTD07004 Department Public Transportation

Project TypeImprovementStart DateJanuary 2019LocationAssembly: Areawide, Community:End DateDecember 2019

Areawide

Description

This project funds upgrading of bus stops and stations to improve safety, meet mandated Americans with Disabilities Act (ADA) requirements and operational needs. The main project for 2019 would be for the Design/Engineering and Construction of improvements as well as other Bus Stop Improvements such as purchasing bus shelters and furnishings, grading, paving, utility relocation, lighting, curb adjustments, safety items, drainage, and construction of paths. Bond funding to be requested in 2019 will provide 9.03% to 20% matching to Federal Grants.

Comments

Anticipate using 5307 grant monies outlined in the 2015-2018 Transportation Improvement Program (TIP) for the bus stop improvements with the match provided by 2019 bonds.

| | | 2019 | 2020 | 2021 | 2022 | 2023 | 2024 | Total |
|--------------------------------|--|------|------|------|------|------|------|-------|
| Revenue Sources | Fund | , | | | | , | | |
| Other Federal Grant Revenue | 485900 - Public Transportatio n CIP Grant | 380 | 487 | 210 | 460 | 460 | 460 | 2,457 |
| Bond Sale Proceeds | 485100 - Public Transportatio n CIP Bond | 76 | 98 | 42 | 92 | 92 | 92 | 492 |
| Total | (in thousands) | 456 | 585 | 252 | 552 | 552 | 552 | 2,949 |

Bus Storage Roof Repair

Project ID PT2018002 Department Public Transportation

Project TypeImprovementStart DateJanuary 2018LocationEnd DateDecember 2020

Description

Repair Bus Storage Roof

Comments

5339 (b) competitive grant awarded in 2018 to pay for this project; 20% match from 2018 bonds.

| | | 2019 | 2020 | 2021 | 2022 | 2023 | 2024 | Total |
|--------------------------------|--|-------|------|------|------|------|------|-------|
| Revenue Sources | Fund | | | | | | | |
| Other Federal Grant Revenue | 485900 - Public Transportatio n CIP Grant | 1,250 | - | - | - | - | - | 1,250 |
| Total (| (in thousands) | 1,250 | - | - | - | - | - | 1,250 |

C St and 7th Ave Bus Stop Improvement

Project ID PT2019001 Department Public Transportation

Project TypeUpgradeStart DateJanuary 2017LocationEnd DateDecember 2020

Description

The C Street and 7th Avenue bus stop improvement project includes the Design/Engineering and Construction of improvements to the C Street and 7th Avenue Street Bus Stop, purchasing bus shelters and furnishings, grading, paving, utility relocation, lighting, curb adjustments, safety items, drainage and construction of paths. Bond funding to be requested in 2019 will provide 9.03% to 20% matching to Federal Grants.

Comments

General Service Administration (GSA) Easement/Right away for the horizontal work which will expire 12-31-19; all the dirt work and grading needs to be completed by 12-31-19. The design is for a 2 bus bay configuration.

| | | 2019 | 2020 | 2021 | 2022 | 2023 | 2024 | Total |
|--------------------------------|--|-------|------|------|------|------|------|-------|
| Revenue Sources | Fund | | | | | | | |
| Bond Sale Proceeds | 485100 - Public Transportatio n CIP Bond | 200 | - | - | - | - | - | 200 |
| Other Federal Grant Revenue | 485900 - Public Transportatio n CIP Grant | 1,000 | - | - | - | - | - | 1,000 |
| Total (| (in thousands) | 1,200 | - | - | - | - | - | 1,200 |

Capital Vehicle Maintenance

Project ID PT2017001 Department Public Transportation

Project TypeReplacementStart DateJanuary 2019LocationAssembly: AreawideEnd DateDecember 2019

Description

The Federal Transit Administration (FTA) considers certain vehicle overhaul, major repairs, and vehicle parts such as Bus tires, to be capital items. This project provides funding for these items. Bond funding to be requested in 2019 will provide 20% local match to grants for these items.

| | | 2019 | 2020 | 2021 | 2022 | 2023 | 2024 | Total |
|--------------------------------|--|------|------|------|------|------|------|-------|
| Revenue Sources | Fund | | | | | | | |
| Other Federal Grant Revenue | 485900 - Public Transportatio n CIP Grant | 200 | - | - | - | - | - | 200 |
| Bond Sale Proceeds | 485100 - Public Transportatio n CIP Bond | 40 | - | - | - | - | - | 40 |
| Total (| (in thousands) | 240 | - | - | - | - | - | 240 |

ITS/Automated Operating Systems

Project ID PTD07003 Department Public Transportation

Project TypeImprovementStart DateJanuary 2018LocationAssembly: AreawideEnd DateDecember 2020

Description

Intelligent Transportation Systems (ITS)

This project provides for upgrade of aging Transit operating systems which includes hardware and software. These systems provide customer realtime information, passenger counting equipment, improved management reporting capability and automated ticketing, smart fareboxes, web-based interfaces, cameras, security and automated telephone systems. Bond funding to be requested in 2019 will provide local match requirements to Federal funding for ITS upgrades.

Comments

This project will upgrade ITS hardware and software. Specific goals related to the upgrade include: streamlining Public Transportation Department (PTD) current systems into one integrated system to improve the reliability of PTD; consolidating the functionality of existing systems to reduce redundancy; and having the capacity to serve present and future operational needs. The ITS project includes, but is not limited to, the following replacement and/or upgrade software: CAD/AVL, scheduling, workforce management, camera systems, building security, fare box and head signs. Required match is expected from 2019 bonds as well as from 2019 municipal operating budgeted contributions to other funds.

| | | 2019 | 2020 | 2021 | 2022 | 2023 | 2024 | Total |
|--------------------------------|--|-------|-------|------|------|------|------|-------|
| Revenue Sources | Fund | | | | | | | |
| Bond Sale Proceeds | 485100 - Public Transportatio n CIP Bond | 400 | 340 | 44 | 40 | 40 | 40 | 904 |
| Other Federal Grant Revenue | 485900 - Public Transportatio n CIP Grant | 2,000 | 1,700 | 222 | 200 | 200 | 200 | 4,522 |
| Total | (in thousands) | 2,400 | 2,040 | 266 | 240 | 240 | 240 | 5,426 |

Support Equipment

Project ID PTD07009 Department Public Transportation

Project TypeReplacementStart DateJanuary 2019LocationAssembly: Areawide, HD 50: AnchorageEnd DateDecember 2023

Areawide, Community: Areawide

Description

This project funds the purchase of replacement support vehicles and equipment to support the operation of the transit system. Typical purchases include pickup trucks, maintenance trucks, special equipment, service relief vehicles, sweepers, and other support equipment. Bond funding requested in 2019 will be used as 20% local match to Federal grants for these projects.

| | | 2019 | 2020 | 2021 | 2022 | 2023 | 2024 | Total |
|--------------------------------|--|------|------|------|------|------|------|-------|
| Revenue Sources | Fund | | | | | | | |
| Other Federal Grant Revenue | 485900 - Public Transportatio n CIP Grant | 200 | 200 | 200 | 200 | 200 | 200 | 1,200 |
| Bond Sale Proceeds | 485100 - Public Transportatio n CIP Bond | 40 | 40 | 40 | 40 | 40 | 40 | 240 |
| Total (| (in thousands) | 240 | 240 | 240 | 240 | 240 | 240 | 1,440 |

Transit Facility Rehab/Upgrades

Project ID PT2016001 Department Public Transportation

Project TypeRehabilitationStart DateJanuary 2019LocationAssembly: AreawideEnd DateDecember 2020

Description

This project provides for upgrades and renovations to Transit Facilities. 2018 Bonds will provide part of the 20% match for the transit facility rehab/upgrade projects and 2019 bonds are expected to provide the remaining match for the needed projects. Anticipated grant funding is approximately \$1,800K.

Comments

The project provides upgrades and renovations to Transit Facilities. This project includes, but is not limited to, the following: repair and/or replacement of boilers and fire systems; repair parking lots, sidewalks and driveways; repair bracing throughout the Public Transportation Building; and heating, ventilation, and air conditioning (HVAC)/code upgrades. 2018 bonds will provide part of the required 20% match for this project and 2019 bonds are expected to provide for the remaining match dollars.

| | | 2019 | 2020 | 2021 | 2022 | 2023 | 2024 | Total |
|--------------------------------|--|-------|-------|------|------|------|------|-------|
| Revenue Sources | Fund | | | | | | | |
| Other Federal Grant Revenue | 485900 - Public Transportatio n CIP Grant | 2,000 | 1,000 | - | - | - | - | 3,000 |
| Bond Sale Proceeds | 485100 - Public Transportatio n CIP Bond | 390 | 200 | - | - | - | - | 590 |
| Total (| (in thousands) | 2,390 | 1,200 | - | - | - | - | 3,590 |

Transit Fleet Vehicle Replacement

Project ID PT2015001 Department Public Transportation

Project TypeReplacementStart DateJanuary 2019LocationAssembly: AreawideEnd DateDecember 2019

Description

This project is to provide for 15 ParaTransit vehicles; 3 neighborhood route vehicles & 9 support vehicles.

Comments

2015 Congestion Mitigation and Air Quality Improvement (CMAQ) program monies have been identified for the ParaTransit vehicle purchase; 3 neighborhood route vehicles identified in the Transportation Improvement Program (TIP); 2015 CMAQ monies have been identified for the 9 support vehicles. Anticipate using 2019 bond monies for the necessary match to these grants.

| Version | 2019 | Approved |
|---------|------|----------|
|---------|------|----------|

| | | 2019 | 2020 | 2021 | 2022 | 2023 | 2024 | Total |
|--------------------------------|--|-------|------|-------|------|------|------|-------|
| Revenue Sources | Fund | | | | | | | |
| Other Federal Grant Revenue | 485900 - Public Transportatio n CIP Grant | 1,715 | 200 | 1,232 | 200 | 200 | 200 | 3,747 |
| Bond Sale Proceeds | 485100 - Public Transportatio n CIP Bond | 360 | 20 | 247 | 40 | 40 | 40 | 747 |
| Total | (in thousands) | 2,075 | 220 | 1,479 | 240 | 240 | 240 | 4,494 |

2019 Capital Improvement Budget Traffic Department (in thousands)

| Projects | | Bonds | State | Federal | Other | Total |
|---|-------|-------|-------|---------|-------|-------|
| Anchorage Signal System, Signage, and Safety Improvements | | 250 | - | - | - | 250 |
| Intersection Safety and Congestion Relief Annual Program | | 250 | - | - | - | 250 |
| School Zone Safety | | 500 | - | - | - | 500 |
| Traffic Calming and Safety Improvements | _ | 500 | - | - | - | 500 |
| | Total | 1,500 | - | - | - | 1,500 |

2019 - 2024 Capital Improvement Program Traffic Department

(in thousands)

| Projects | Year | Bonds | State | Federal | Other | Total |
|---|-------|--------|-------|---------|-------|--------|
| PME - Traffic Improvements | | | | | | |
| Anchorage Signal System, Signage, and Safety Improvements | 2019 | 250 | - | - | - | 250 |
| | 2020 | 650 | - | - | - | 650 |
| | 2021 | 650 | - | - | - | 650 |
| | 2022 | 650 | - | - | - | 650 |
| | 2023 | 650 | - | - | - | 650 |
| | 2024 | 650 | - | - | - | 650 |
| | | 3,500 | - | - | - | 3,500 |
| Intersection Safety and Congestion Relief Annual Program | 2019 | 250 | - | - | - | 250 |
| | 2020 | 500 | - | - | - | 500 |
| | 2021 | 500 | - | - | - | 500 |
| | 2022 | 500 | - | - | - | 500 |
| | 2023 | 500 | - | - | - | 500 |
| | 2024 | 500 | - | - | - | 500 |
| | | 2,750 | - | - | - | 2,750 |
| School Zone Safety | 2019 | 500 | - | - | - | 500 |
| | 2020 | 500 | - | - | - | 500 |
| | 2021 | 500 | - | - | - | 500 |
| | 2022 | 500 | - | - | - | 500 |
| | _ | 2,000 | - | - | - | 2,000 |
| Traffic Calming and Safety Improvements | 2019 | 500 | - | - | - | 500 |
| | 2020 | 1,000 | - | - | - | 1,000 |
| | 2021 | 1,000 | - | - | - | 1,000 |
| | 2022 | 1,000 | - | - | - | 1,000 |
| | 2023 | 1,000 | - | - | - | 1,000 |
| | 2024 | 1,000 | - | - | - | 1,000 |
| | | 5,500 | - | - | - | 5,500 |
| | Total | 13,750 | - | - | - | 13,750 |

Anchorage Signal System, Signage, and Safety Improvements

Project ID TRA55103 Department Traffic

Project Type Improvement **Start Date** May 2015

Location Assembly: Areawide, HD-SD: **End Date** December 9999

Community-wide, Community: ARDSA

Councils

Description

This program reconstructs and upgrades the Anchorage traffic system within the Anchorage Roads & Drainage Service Area. This project is part of an annual program to construct priority improvements that will improve safety and traffic flow as identified by the Traffic Department through its annual review of traffic and crash data. Improvements may include replacing and/or upgrading signals, turning lanes and lights, signs, safety systems, site assessment devices, traffic detection loops, and any other equipment needed to upgrade the system.

Comments

Design and construction funding is proposed annually through road bonds. Because of age, many traffic signals, safety systems, site assessment devices, striping, and sign facilities in Anchorage have deteriorated to the point that replacement is required to keep the system operating. Upgrades, primarily related to technological advancements, are available to improve system efficiency and reduce annual operation and maintenance costs, as well as, reduce the frequency and severity of accidents.

| Version | 2019 / | Approved |
|---------|--------|----------|
|---------|--------|----------|

| | | 2019 | 2020 | 2021 | 2022 | 2023 | 2024 | Total |
|--------------------|-------------------------------|------|------|------|------|------|------|-------|
| Revenue Sources | Fund | , | , | 1 | , | , | 1 | |
| Bond Sale Proceeds | 441100 - ARDSA CIP Bond | 250 | 650 | 650 | 650 | 650 | 650 | 3,500 |
| Total | (in thousands) | 250 | 650 | 650 | 650 | 650 | 650 | 3,500 |
| O & M Costs | | | | | | | | |
| Cntrtual Svcs Othr | | 5 | 5 | 5 | 5 | 5 | - | 25 |
| Total (| (in thousands) | 5 | 5 | 5 | 5 | 5 | - | 25 |

Intersection Safety and Congestion Relief Annual Program

Project ID TRA55107 Department Traffic

Project Type Improvement Start Date May 2015

Location Assembly: Areawide, HD 50: Anchorage **End Date** December 9999

Areawide, Community: Areawide

Description

This program funds intersection and traffic safety projects throughout Anchorage. Project priorities will be established by the Traffic Engineering and Project Management & Engineering Departments, with input from elected officials and the public. Improvements are expected to focus on fully funding intersection improvements at selected intersections along major arterial corridors. Funding is also applied to projects where the scope includes creating a new connection that enhances traffic circulation. Funding may also be allocated to traffic and pedestrian safety projects on collector streets and in local neighborhoods.

Comments

Design and construction funding is proposed annually. As traffic increases and traffic patterns change, safety concerns at different intersections also change. This program funds improvements to intersections and new roadway connections that address evolving safety and capacity needs.

The proposed funding may be used for design, drainage improvements, utility work, obtaining rights of way and easements, and any work associated with upgrading roadways and intersections and their associated amenities.

| | | 2019 | 2020 | 2021 | 2022 | 2023 | 2024 | Total |
|--------------------|-------------------------------|------|------|------|------|------|------|-------|
| Revenue Sources | Fund | | | | | | | |
| Bond Sale Proceeds | 441100 - ARDSA CIP Bond | 250 | 500 | 500 | 500 | 500 | 500 | 2,750 |
| Total (| (in thousands) | 250 | 500 | 500 | 500 | 500 | 500 | 2,750 |

School Zone Safety

Project IDPME10953DepartmentTrafficProject TypeImprovementStart DateJune 2011LocationAssembly: Areawide, HD 50: AnchorageEnd DateOctober 2024

Areawide, Community: Areawide

Description

This project will upgrade and/or modify school zone signage, signals, and markings to meet Federal, State and Local requirements. Projects may also include improvements to the School Walking Routes.

Comments

The Traffic Department monitors and identifies optimal locations for safety improvements. Population changes and area development can dramatically impact traffic patterns of nearby schools requiring installation of various traffic calming features.

| | | 2019 | 2020 | 2021 | 2022 | 2023 | 2024 | Total |
|--------------------|---|------|------|------|------|------|------|-------|
| Revenue Sources | Fund | | | | | | | |
| Bond Sale Proceeds | 401100 - Areawide General CIP Bond | 500 | 500 | 500 | 500 | - | - | 2,000 |
| Total (| (in thousands) | 500 | 500 | 500 | 500 | - | - | 2,000 |

Traffic Calming and Safety Improvements

Project ID TRA55113 Department Traffic

Project Type Improvement Start Date May 2015

Location Assembly: Areawide, HD-SD: End Date December 9999 Community-wide, Community: ARDSA

Councils

Description

This program constructs traffic calming and safety improvements throughout the Anchorage Roads and Drainage Service Area (ARDSA). Specific improvements will be identified and prioritized by the Traffic Engineering Section in conjunction with public involvement.

Comments

Design and construction funding is proposed annually. Several phases of improvements have been designed and constructed. On many neighborhood and collector roads, vehicles are driven above posted speeds which can create unsafe situations. Traffic calming measures are typically used to slow traffic and reduce the frequency and severity of accidents.

| Version 2019 Appro | ved | | | | | | | |
|--------------------|-------------------------------|------|-------|-------|-------|-------|-------|-------|
| | | 2019 | 2020 | 2021 | 2022 | 2023 | 2024 | Total |
| Revenue Sources | Fund | | | | | | , | |
| Bond Sale Proceeds | 441100 - ARDSA CIP Bond | 500 | 1,000 | 1,000 | 1,000 | 1,000 | 1,000 | 5,500 |
| Total (| (in thousands) | 500 | 1,000 | 1,000 | 1,000 | 1,000 | 1,000 | 5,500 |
| O & M Costs | | | | | | | | |
| Cntrtual Svcs Othr | | 15 | 30 | 30 | 30 | 30 | - | 135 |
| Total (| (in thousands) | 15 | 30 | 30 | 30 | 30 | - | 135 |

Anchorage Areawide Trails Rehabilitation

Project IDPME77025DepartmentState of AlaskaProject TypeRehabilitationStart DateFebruary 2008LocationAssembly: Areawide, HD 50: Anchorage Areawide, Community: AreawideEnd DateOctober 2023

Description

This project will rehabilitate multi-use trails throughout the Municipality. This request will provide construction funding to address deteriorated trails throughout the Anchorage trail system. Project funding is through Anchorage Metropolitan Area Transportation Solutions (AMATS).

Comments

Trails throughout Anchorage have deteriorated to the point that safety concerns and usability questions are being raised.

| | | 2019 | 2020 | 2021 | 2022 | 2023 | 2024 | Total |
|--------------------------------|--|------|------|------|------|------|------|-------|
| Revenue Sources | Fund | | | | | | | |
| Other Federal Grant Revenue | 401900 - Areawide General CIP Grant | 500 | 500 | - | - | - | - | 1,000 |
| Total (| (in thousands) | 500 | 500 | - | - | - | - | 1,000 |

Birch Rd Rehabilitation - Huffman Rd to Abbott Rd

Project IDPW2014070DepartmentState of AlaskaProject TypeRehabilitationStart DateOctober 2017LocationAssembly: Section 6, Seats J & K, 26-M:End DateOctober 2022

Huffman, Community:

Huffman/O'Malley, Community: Mid-

Hillside

Description

The project will rehabilitate pavement, including adjoining multi-use pathway and fix subsurface issues.

Comments

Because this is a state-owned road, project management and construction are being managed by the State of Alaska Department of Transportation.

| | | 2019 | 2020 | 2021 | 2022 | 2023 | 2024 | Total |
|--------------------------------|--|-------|------|------|------|------|------|-------|
| Revenue Sources | Fund | | | | | | | |
| Other Federal Grant Revenue | 409900 - Misc Capital Pass Thru Grant | 1,000 | - | - | - | - | - | 1,000 |
| Total | (in thousands) | 1,000 | - | - | - | - | - | 1,000 |

HSIP: Lighting Improvements - Minnesota, Seward Hwy, Tudor, Muldoon

Project ID SOA2015005 Department State of Alaska

Project Type Improvement Start Date July 2018

Location Assembly: Section 1, Seat B, Assembly: End Date October 2022

Section 2, Seats A & C, Assembly: Section 3, Seats D & E, Assembly: Section 4, Seats F & G, Assembly: Section 5, Seats H & I, Assembly: Section 6, Seats J & K, Assembly: Areawide, 16-H: College Gate, 17-I: University, 18-I: Spenard, 19-J:

Areawide, 16-H: College Gate, 17-I: University, 18-I: Spenard, 19-J: Mountainview, 20-J: Downtown Anchorage, 21-K: West Anchorage, 22-K: Sand Lake, 23-L: Taku, 24-L: Oceanview, 25-M: Abbott, 26-M: Huffman, 27-N: Basher, Community: Airport Heights, Community: Abbott Loop, Community: Areawide, Community: Basher, Community:

Birchwood, Community: Bayshore/Klatt, Community: Bear Valley, Community:

Campbell Park, Community:
Community-wide, Community:
Downtown, Community: Fairview,
Community: Glen Alps, Community:
Government Hill, Community: Hillside
East, Community: Huffman/O'Malley,
Community: Mid-Hillside, Community:
Midtown, Community: Mountain View,
Community: Northeast, Community:
North Star, Community: Old
Seward/Oceanview, Community:

Seward/Oceanview, Community: Portage, Community: Rabbit Creek,...

Description

Highway Safety Improvement Program (HSIP)

| | 2019 | 2020 | 2021 | 2022 | 2023 | 2024 | Total |
|--------------------------------|-------|------|------|------|------|------|-------|
| Revenue Sources Fund | | | | | | | |
| Other Federal Grant Revenue | 5,564 | - | - | - | - | - | 5,564 |
| Total (in thousands) | 5,564 | - | - | - | - | - | 5,564 |

Minnesota Dr Weaving Lane

Project ID SOA2017002 Department State of Alaska

Project Type Improvement **Start Date** Location **End Date**

Assembly: Section 3, Seats D & E,
Assembly: Section 4, Seats F & G,
Assembly: Section 6, Seats J & K, 18-I:
Spenard, 21-K: West Anchorage, 22-K:
Sand Lake, 23-L: Taku, 24-L:
Oceanview, Community: Bayshore/Klatt,

Community: Sand Lake, Community: Spenard, Community: Taku/Campbell

| | 2019 | 2020 | 2021 | 2022 | 2023 | 2024 | Total |
|--------------------------------|-------|------|------|------|------|------|-------|
| Revenue Sources Fund | | | ' | | | | |
| Other Federal Grant Revenue | 3,519 | - | - | - | - | - | 3,519 |
| Total (in thousands) | 3,519 | - | - | - | - | - | 3,519 |

O'Malley Rd Reconstruction Phase II - Lake Otis Pkwy to Hillside Dr

Project ID SOA2015006 Department State of Alaska

Project Type Upgrade **Start Date** July 2018

Location Assembly: Section 6, Seats J & K, 26-M: **End Date** October 2021

Huffman, Community: Abbott Loop, Community: Huffman/O'Malley, Community: Mid-Hillside

| | 2019 | 2020 | 2021 | 2022 | 2023 | 2024 | Total |
|--------------------------------|-------|--------|------|------|------|------|--------|
| Revenue Sources Fund | | | | | | | |
| Other Federal Grant Revenue | 9,500 | 12,000 | - | - | - | - | 21,500 |
| Total (in thousands) | 9,500 | 12,000 | - | - | - | - | 21,500 |

Pavement Replacement Program

Project ID SOA08739 Department State of Alaska

Project Type Rehabilitation **Start Date** July 2009

Location Assembly: Areawide, HD-SD: **End Date** October 2021

Community-wide, Community: Areawide

Description

This program would fund priority pavement rehab on state routes. Improvements are expected to include rut repair, pavement overlay, and/or pavement replacement. Priority routes under consideration for funding include:

Potter Dr - Arctic Blvd to Franklin St O'Malley Rd - Old Seward Hwy to Upper O'Malley Rd Dimond Blvd - Jewel Lake Rd to Old Seward Hwy Fireweed Ln - Spenard Rd to New Seward Hwy Birch Rd - Abbott to Huffman Northern Lights Blvd - Minnesota Dr to Wisconsin St A/C Streets - 15th Ave to International Airport Rd Upper Huffman Rd - Hillside Dr to east end Eagle River Rd - Old Glenn Hwy to M.P. 5.3

Comments

Project funding is programmed in the Anchorage Metropolitan Area Transportation Solutions (AMATS) Transportation Improvement Program (TIP). Design and construction on these states routes to be by the Alaska Department of Transportation (DOT). Several state owned arterial and collector routes have deteriorated and are in need of rehabilitation.

| | 2019 | 2020 | 2021 | 2022 | 2023 | 2024 | Total |
|--------------------------------|-------|-------|------|------|------|------|-------|
| Revenue Sources Fund | | | | | | | |
| Other Federal Grant Revenue | 2,500 | 2,500 | - | - | - | - | 5,000 |
| Total (in thousands) | 2,500 | 2,500 | - | - | - | - | 5,000 |

Recreational Trails for Alaska

Project ID SOA2013012 Department State of Alaska **Project Type** Improvement **Start Date** October 2013 Location Assembly: Areawide, HD 50: Anchorage **End Date**

Areawide, Community: Community-wide

October 2023

Description

Project funding is programmed through the Anchorage Metropolitan Area Transportation Solutions (AMATS) Transportation Improvement Program (TIP).

| | 2019 | 2020 | 2021 | 2022 | 2023 | 2024 | Total |
|--------------------------------|------|------|------|------|------|------|-------|
| Revenue Sources Fund | | | | | | | |
| Other Federal Grant Revenue | 45 | 45 | - | - | - | - | 90 |
| Total (in thousands) | 45 | 45 | - | - | - | - | 90 |

Safety Improvement Program (Traffic Count Support)

Project ID SOA07020 Department State of Alaska

Project Type Improvement Start Date May 2007

Location Assembly: Areawide, HD 50: Anchorage End Date October 2021

Areawide, Community: Areawide

Description

Collect traffic data within the Anchorage Metropolitan Area Transportation Solutions (AMATS) area completed by the Alaska Department of Transportation & Public Facilities (ADOT&PF) Central Region Highway Data Section and municipal Traffic Department Data Section. Funding is proposed annually in the AMATS Transpiration Improvement Program (TIP).

| | 2019 | 2020 | 2021 | 2022 | 2023 | 2024 | Total |
|--------------------------------|------|------|------|------|------|------|-------|
| Revenue Sources Fund | | | | | | | |
| Other Federal Grant Revenue | 495 | 500 | - | - | - | - | 995 |
| Total (in thousands) | 495 | 500 | - | - | - | - | 995 |

Spenard Rd Rehabilitation - Minnesota Dr to Benson Blvd

Project ID SOA2015007 Department State of Alaska

Project Type Upgrade Start Date July 2018

Location Assembly: Section 3, Seats D & E, 18-I: End Date October 2027

Spenard, Community: Spenard

Description

The project will upgrade Spenard Road between Minnesota Drive and Benson Boulevard. The anticipated scope includes a new road base, replacing or slip lining the storm drain system, pedestrian facilities with separation where possible, upgraded street lighting, bike lanes, and transit facilities. A couplet with Minnesota using the 36th Avenue and Spenard Road intersections for one way traffic will also be evaluated.

Comments

The project has not started. Funding is anticipated through Anchorage Metropolitan Area Transportation Solutions (AMATS). The Alaska Department of Transportation (ADOT) will design and manage the project with input from the Municipality of Anchorage. The project area is in an Reinvest Focus Area (RFA) as identified in the Anchorage 2040 Land Use Plan.

| | 2019 | 2020 | 2021 | 2022 | 2023 | 2024 | Total |
|--------------------------------|-------|------|------|------|------|------|-------|
| Revenue Sources Fund | | | | | | | |
| Other Federal Grant Revenue | 1,000 | - | - | - | - | - | 1,000 |
| Total (in thousands) | 1,000 | - | - | - | - | - | 1,000 |

Tudor Rd at C St and Dimond Blvd at C St - Right Turn Channelization (HSIP)

Project ID SOA2017001 Department State of Alaska

Project Type Improvement Start Date

Location Assembly: Section 3, Seats D & E, End Date

Assembly: Section 4, Seats F & G, 18-I: Spenard, 23-L: Taku, Community: Midtown, Community: Taku/Campbell

Description

Highway Safety Improvement Program (HSIP)

| Revenue Sources Fund | 2019 | 2020 | 2021 | 2022 | 2023 | 2024 | Total |
|--------------------------------|-------|------|------|------|------|------|-------|
| Other Federal Grant Revenue | 6,177 | - | - | - | - | - | 6,177 |
| Total (in thousands) | 6,177 | - | - | - | - | - | 6,177 |