

# Municipality of Anchorage

# **WEEKLY LISTING**

# DAN SULLIVAN, MAYOR

# NOTICE OF PUBLIC MEETINGS

#### **NOTICE OF PUBLIC MEETINGS**

For all known municipal meetings visit www.muni.org/publicnotice

#### **ASSEMBLY SCHEDULE**

All Day

2010 BEAR PAW FESTIVAL
Eagle River
Tuesday July 13, 2010

5:00 PM

REGULAR ASSEMBLY MEETING
Z.J. Loussac Library, 3600 Denali,

Room 108

9:30 AM
ASSEMBLY PUBLIC SAFETY
COMMITTEE MEETING
Assembly Conference Room #155,

City Hall

3:30 PM ASSEMBLY PUBLIC SAFETY

COMMITTEE MEETING Assembly Conference Room #155, City Hall

Thursday July 15, 2010

9:30 AM TITLE 21 COMMITTEE Planning Dept conf. rm,

4700 Elmore Rd.

### **MUNICIPAL BOARDS AND COMMISSIONS**

	Monday, July 12, 2010
12:00 PM	MILITARY AND VETERANS'
	AFFAIRS COMMISSION -
	Betty Fauber 343-7101
	City Hall, 632 W. 6th Ave. Rm 830
5:00 PM	ANCHORAGE MEMORIAL PARK
	CEMETERY ADVISORY BOARD
	Rob Jones - Cemetery Office
	343-6814
	535 East 9th Avenue
6:30 PM	PLANNING & ZONING
	COMMISSION
	Jerry Weaver 343-7943
	Loussac Library, 3600 Denali,
	Assembly Chambers
7:00 PM	CHUGIAK/EAGLE RIVER PARKS
	& RECREATION BOARD OF
	SUPERVISORS
	Val Barkley 343-1500
	12001 Business Blvd. Suite 170
	<u>Tuesday, July 13, 2010</u>
12:00 PM	MUNICIPAL DIVERSITY
	COUNCIL
	Deirdre Brust 564-2726
	Call for Location 4/27/04 dab
4:00 PM	ADA COMMISSION - K Takakuwa
	343-4670
	Health & Human Svcs, 825 L St,
	4th Flr Conf Rm
	Wednesday, July 14, 2010
4:00 PM	HAND Commission Meeting
	Mayors Conference Room/
	Martha xt4881

**HEALTH & HUMAN SERVICES** 

COMMISSION -

COMMISSION -

Health Dept. Bldg., 825

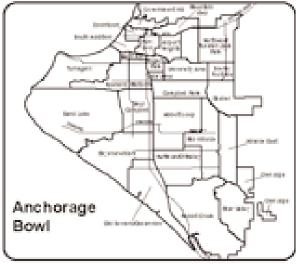
L Street, rm 423 343-6718

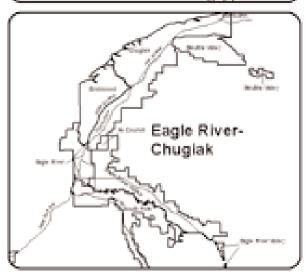
PUBLIC SAFETY ADVISORY

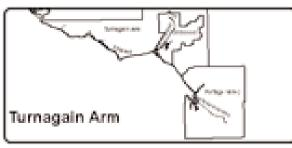
Michelle Goldstein 786-8830

5:30 PM

6:00 PM







Emergency Operations Center, 1305 E. Street 6:30 PM URBAN DESIGN COMMISSION Jerry Weaver 343-7943 Loussac Library Assembly Chambers, 3600 Denali 7:00 PM MT. VIEW COMMUNITY RECREATION CENTER **ADVISORY COMMISSION** Teri Peters - 343-4297 Mt. View Community Center Thursday, July 15, 2010 7:30 AM AK CENTER FOR PERFORMING ARTS BOARD OF DIRECTORS Jennifer Williams 263-2900 PAC, 621 W. 6th Ave., Voth Hall 12:00 PM PLANNING & ZONING COMMISSION MEETING WITH PLANNING DIRECTOR Jerry Weaver 343-7943 City Hall, 632 W. 6th Ave., Purchasing Conference Room 525 3:00 PM ETHICS-BOARD OF ETHICS **MEETING** Contact: Barbara E. Gruenstein 343-4312 City Hall, 632 W. 6th Avenue, Conference Room #240 5:30 PM HISTORIC PRESERVATION **COMMISSION** Contact: Darrel W. Hess 343-4698

Municipal Manager Conference Room #155

Meetings may be canceled or rescheduled; to verify, contact the staff support listed for that meeting. Meeting schedules are posted at the south entrance of City Hall, 632 W. 6th Ave. and in the Clerk's Office, Room 250, City Hall, 343-4311.

For assistance with public meetings accessible to persons with disabilities please contact the support staff listed to place a request at least 72 hours in advance. The Municipality will provide reasonable accommodations for all citizens with disabilities.

P.O. #1416 Published July 11, 2010

#### NOTICE OF PUBLIC HEARINGS

# PLANNING AND ZONING COMMISSION NOTICE OF PUBLIC HEARING

ON, MONDAY, AUGUST 02, 2010, THE MUNICIPALITY OF ANCHORAGE PLANNING AND ZONING COMMISSION WILL HOLD A PUBLIC HEARING AT 6:30 P.M., IN THE ASSEMBLY CHAMBERS AT 3600 DENALI (Z.J. LOUSSAC LIBRARY), ANCHORAGE, ALASKA, TO CONSIDER THE FOLLOWING:

2009-102

PETITIONER: MaryEllen Fritz
REQUEST: Zoning conditional use for a
day care center
TOTAL AREA: 11.27 acre(s)
SITE ADDRESS: 1301 W 100TH AVE
CURRENT ZONE: R-1 One-family residential
district

COMMUNITY
COUNCIL(S): Bayshore-Klatt

CASE:

REQUEST/DETAIL: A conditional use to allow for a daycare center in a church in the R-1 (single-family residential) zoning district.

Anchorage City Church.

Laurel Acres Subdivision,

Tracts A & B. Generally

Tracts A & B. Generally located east of Minnesota Drive and north of 100th

CASE: 2010-085

PETITIONER: Municipality of Anchorage
PM&E

REQUEST: Zoning conditional use for a

snow disposal site

TOTAL AREA: 80 acre(s)

SITE ADDRESS: 6351 SPRUCE ST

CURRENT ZONE: PLI Public lands & institutions district

COMMUNITY
COUNCIL(S): Abbott
REQUEST/DETAIL: A condison of the condition o

Abbott Loop; Campbell Park A conditional use to allow for a snow disposal site. An approximate 12-acre portion located within T12N, R3W, Section 4 N2NE4. Generally located on the east side of Spruce Street between E. Dowling Rd. and E. 64th Ave.

Continued on Page 2

City Hall, 632 W. 6th Avenue,

# WEEKLY LISTING

#### Continued from Page 1

CASE: 2010-087 PETITIONER: Chugach Electric Association, Inc. Zoning conditional use for a **REQUEST:** utility substation 2.19 acre(s) TOTAL AREA:

2940 OMALLEY RD **SITE ADDRESS: CURRENT ZONE:** R-6 Suburban residential district

**COMMUNITY** COUNCIL(S):

Huffman Abbott Loop; O'Malley

REQUEST/DETAIL: A conditional use permit to allow for a utility substation. Chugach Electric Association, Inc. Hane Subdivision, Tract 1. Generally located south of O'Malley Road and west of Hane Street.

"Individuals with disabilities who need auxiliary aids, services, or special modifications to participate should contact the Zoning and Platting Division of the Planning Department by telephone at 343-7943; fax 343-7927; or e-mail gollihughds@muni.org to request reasonable accommodations."

The Department of Planning recommendation will be available after 1:00 p.m. on the Friday prior to the meeting.

MUNICIPALITY OF ANCHORAGE Mayor Dan Sullivan

P.O. #1415

Published July 11, 2010

# **MUNICIPALITY OF ANCHORAGE**

NOTICE OF PRELIMINARY PLAT APPLICATIONS

On, Wednesday, August 04, 2010, the Municipality of Anchorage Platting Board will hold a Public hearing at 6:30 p.m. in the Assembly Chambers (Z.J. Loussac Library) at 3600 Denali Street, Anchorage, Alaska to consider the following:

CASE: PETITIONER: S11792 - 2 Cook Inlet Housing Authority

**REQUEST:** To vacate (eliminate) that portion of a 66-foot wide section line easement located along the north property boundary and to vacate (eliminate) a ten (10) foot

wide Aerial Power and Telephone Easement running east-west within the property

TOTAL AREA: 1.09 acre(s)

4200 Mountain View Drive SITE ADDRESS: LOCATION: Lying south of Mountain View Drive, east of North

> Park Street and north of Park Lane

**COMMUNITY** COUNCIL(S): CURRENT LEGAL **DESCRIPTION** 

Mountain View Fairview Extension #1, Tracts 8 and 9 (per Plat 67-1) and a portion of NE1/4 NE1/4 NW1/4 NW1/4 of Section 15, T13N, R3W, S.M. Alaska.

CASE: PETITIONER: **REQUEST:** 

S11820 - 1 Phyllis M. Stewart-Smith To subdivide one (1) tract of land into twenty-three (23) lots and one (1) tract of land with a variance from AMC

21.80.300.G (Design Standards - Lot dimensions, length of flag pole portion of lot)

18.52 acre(s)

SITE ADDRESS: 20811 Eagle River Road LOCATION: Lying north of Eagle River Road and east of Preuss Lane

**COMMUNITY** COUNCIL(S): **CURRENT LEGAL DESCRIPTION** 

CASE:

TOTAL AREA:

Eagle River Valley Uplands Subdivision, Tract A3 (Plat No. 2004-134) located within the SE 1/4, Section 8, T14N, R1W, S.M., Alaska

S11823 - 1

PETITIONER: Cook Inlet Housing Authority REQUEST: To subdivide one (1)

unsubdivided parcel of land into one (1) tract of land with vacation (elimination) of a 66foot wide section line easement running east-west through the mid section of

the property TOTAL AREA: 0.72 acre(s)

SITE ADDRESS: 4302 Mountain View Drive LOCATION: Lying south of Mountain View Drive, east of North Park Street and north of

Park Lane

**COMMUNITY** COUNCIL(S): CURRENT LEGAL **DESCRIPTION** 

Mountain View NW 1/4, NE 1/4, NW 1/4 portion within Section 15, T13N, R3W, S.M., Alaska

"Individuals with disabilities who need auxiliary aids, services, or special modifications to participate should contact the Zoning and Platting Division of the Planning Department by telephone at 343-7942; fax 343-7927; or e-mail stewartgi@muni.org to request reasonable accommodations."

The Department of Planning recommendation will be available after 1:00 p.m. on the Friday prior to the meeting.

P.O. #1418

Published July 11, 2010

# **IMPORTANT NOTICES**

# **IMPORTANT NOTICE MUNICIPALITY OF ANCHORAGE**

RUST IN PEACE PROGRAM

The following vehicles will be disposed of unless a claim of ownership is made to the Municipality of Anchorage within twenty days of the initial publication of this

Contact Daune Wyatt, Land Use Enforcement, at 343-8337 for further information.

Plate	VIN	CASE
EUZ374	JH4KA3178KC013405	JVP 10-1237
DKZ200	1FMCU14S5EUC91626	JVP 10-1237
BUV391	0G87D136982	JVP 10-1237
None	CGL2594126983	JVP 10-1237
CNF536	1FABP22X3GK104125	JVP 10-1237
ELKFIN	1B7GG66X0LS637268	JVP 10-1237
7175CR	1GCCS14R6M0166017	IVP 10-1237

Publish: June 20, 2010, June 27, 2010, July 4, 2010,

# DAN SULLIVAN, MAYOR

July 11, 2010

VET473 1G2HY5219P1254894 JVP 10-1234

Publish: June 27, 2010, July 4, 2010, July 11, 2010 and July 18, 2010

EVU325 JHMCA5487JC050786 JVP 10-1245 EKG712 1FABP4635GH188934 JVP 10-1245 DWZ544 1HGCA5642JA073949 JVP 10-1245 IVP 10-1245 ETP674 2P4GH4536PR305211 JF2AN52B8MD411759 DJH539 JVP 10-1245 DHS196 JF2AF53B6JE102258 JVP 10-1245

Publish: July 11, 2010, July 18, 2010, July 25, 2010, August 1, 2010

Daune Wyatt Land Use Enforcement 907 343-8337 wyattde@muni.org

P.O. #1413

Published July 11, 2010

#### MUNICIPALITY OF ANCHORAGE NOTICE OF ABBREVIATED PLAT APPLICATIONS (SHORT PLATS)

The following applications have been accepted by the Municipality of Anchorage Platting Authority for consideration in accordance with Chapter 21.15.125 Abbreviated Plat Procedure (short plat). The Platting Officer, acting as the Platting Authority, shall take action on the below listed application(s) on Monday, August 09, 2010. Anyone who believes he/she has information that should cause an application to be denied, modified or rejected must present that information to the Platting Officer no later than Friday, August 06, 2010. All such information must be delivered to the Planning Department, 4700 Elmore Road

Platting Officer Planning Department Municipality of Anchorage P.O. Box 196650 Anchorage, Alaska 99519-6650

CASE: S11821 - 1 PETITIONER: JoAnne Henning REQUEST: To subdivide one (1) lot into

two (2) lots TOTAL AREA: 0.54 acre(s)

SITE ADDRESS: 3744 Strawberry Road LOCATION: Lying south of Strawberry

Lake Road

**COMMUNITY** COUNCIL(S): **CURRENT LEGAL DESCRIPTION** 

Sand Lake Strawberry Patch Subdivision,

Road and east of Jewel

Block 1, Lot 1 (Plat No. 83-50) located within the NW 1/4 of Section 11, T12N,

R4W, S.M., Alaska S11822 - 1

James Staengle

CASE: PETITIONER: **REQUEST:** 

To subdivide two (2) lots into one (1) lot

TOTAL AREA: 0.5 acre(s)

7125 Old Seward Highway SITE ADDRESS: Lying south of East 71st LOCATION: Avenue and east of

Old Seward Highway

Continued on Page 3

Continued from Page 2		LOCATION:	Lying south of OMalley Road & Michigan Avenue	
COMMUNITY COUNCIL(S): CURRENT LEGAL DESCRIPTION	Taku Campbell Ridge View Subdivision, Lots 27A and 28A (Plat No. 92- 26); located in the SW 1/4, NW 1/4, SW 1/4 of Section 5, T12N, R3W, S.M., Alaska	COMMUNITY  COUNCIL(S):  CURRENT LEGAL  DESCRIPTION	Huffman OMalley Fireweed Hill Subdivision, Block 2, Lots 2 and 3 (Plat No. 70-248); located within the NW 1/4, Section 21, T12N, R3W, S.M., Alaska	NOTICE OF INTENT TO DO BUSINESS AMC 1.15.040(A)(2) requires municipal elected officials, municipal employees, school district employees and members of the public appointed to a public board to file a Notice of Intent to respond to public solicitation form prior to acquiring economic interest in a municipal contract. Forms which have been filed can be viewed at <a href="http://www.muni.org/Departments/Assembly/Clerk/Pa">http://www.muni.org/Departments/Assembly/Clerk/Pa</a>
CASE:	S11824 - 1			ges/Ethics.aspx
PETITIONER: David & Nancy Sarber		The Planning Department decision will be available		DO #1/17
REQUEST:	To subdivide two (2) lots into one (1) lot	into the first business day following the decision		P.O. #1417 Published July 11, 2010
TOTAL AREA:	0.6 acre(s)	P.O. #1419		
SITE ADDRESS:	3220 Michigan Avenue	Published July 11, 20	010	

#### TAX AND/OR SPECIAL ASSESSMENT FORECLOSED PROPERTY SALE

Held at the Real Estate Services/Tax Foreclosures Counter, MOA Permit Center, 4700 Elmore Rd, 2nd Floor, Anchorage, Alaska Sealed Bids accepted between 8AM and 3PM on Tuesday, August 3, 2010

The Municipality of Anchorage will be conducting a one day only sealed bid sale of these properties. Property profiles and bid packets are available for purchase at the Real Estate Services/Tax Foreclosures Counter at 4700 Elmore Rd, Anchorage, Alaska. The properties offered for sale are not exempt from state and federal tax liens. ALL PROPERTIES ARE OFFERED "AS-IS" AND "WHERE-IS" WITHOUT RECOURSE AGAINST THE MUNICIPALITY OF ANCHORAGE. NO REPRESENTATION OR WARRANTY, EXPRESSED OR IMPLIED, IS MADE AS TO THE VALIDITY OF TITLE, SIZE, DIMENSION, OR CONDITION OF ANY PROPERTY, OR ITS SUITABILITY FOR ANY USE OR PURPOSE WHATSOEVER. All properties are subject to re-purchase by the former record owner prior to sale; in addition, the Municipality of Anchorage reserves the right to withdraw any property from the sale.

Sale					2010	MINIMUM
Number	Tax Parcel	Legal Description	Physical Address	Location	Assessed Value	BID
1	002-137-60-005	Third Add'tn, Blk 16B, Lt 1B	436 E 11th Ave, Unit A-5	Anchorage	\$82,100	\$9,578.54
		Chelsea Square Condominiums				
2	Removed from Sale	Removed from Sale	Removed from Sale	Anchorage	Removed from Sale	Removed from Sale
3	003-115-07-000	Third Addition, Blk 3C, Lt 7	1025 Latouche St	Anchorage	168,400	13,222.11
4	004-132-60-000	Thunderbird Terrace#1, Blk 8, Lt 12	3622 E 19th Ave	Anchorage	209,800	14,418.56
5	005-015-22-000	Nels Kleven, Blk 5, Lt 1 N3 E2	516 N Hoyt	Anchorage	170,300	11,118.16
6	005-161-27-000	Russian Jack #1, Blk 2, Lt 13	1735 Tamarra Cir	Anchorage	140,700	15,041.12
7	005-162-37-040	Sherwood North, Tr A1, The Village	4274 Reka Dr, Unit 4274	Anchorage	120,000	11,769.80
		Condominiums, Unit 4274				
8	010-082-35-001	New McRae, Blk 2, Lt 6A1,	3411 Wisconsin St	Anchorage	171,800	13,025.90
		Great Place Condominiums, Unit 6A1A				
9	012-533-01-000	Hidden Cove Ph 3, Lt 1	NHN Halfhitch Cir	Anchorage	42,500	4,421.46
10	014-294-32-000	Moorehand, Tr 3A, Lt 8	8940 Arlon St	Anchorage	116,000	9,143.49
11	051-102-37-000	Robert Aubrey, Lt 6	23106 Tundra Rose Ave	Chugiak	33,500	2,155.09
12	051-102-38-000	Robert Aubrey, Lt 7	23048 Tundra Rose Ave	Chugiak	141,300	3,637.36
13	051-111-74-000	Paul Dee, Lt 2	24180 Ski Rd	Chugiak	269,700	19,327.34
14	051-122-36-000	Lake Hill Acres #6, Blk A, Lt 1	22246 Banner Cir	Chugiak	66,500	5,104.11
15	051-491-39-000	Wynter Park #1, Blk 1, Lt 14	24409 Park Dr	Chugiak	82,400	5,981.82
16	075-151-06-000	Girdwood Origin'l Townsite, Blk 1,Lt 6	NHN East St	Girdwood	43,000	9,403.04

P.O. #1414 Published July 11, 2010

VISIT US ON THE INTERNET! www.muni.org